

# Compliance Report 2018 Lynwood Quarry

EPBC Approval 2012/6560



# **Table of Contents**

1.0	Introd	luction	1
	1.1	Purpose	1
	1.2	Description of Activities	2
2.0	EPBC .	Approval Conditions and Compliance	3
3.0	Corre	cting Non-Compliances	15
4.0	New E	Environmental Risks	17
5.0	Decla	ration of Accuracy	18
6.0	Apper	ndices	19
Tabl	les		
Table 2.:	1	Approval Conditions - Compliance Status	4
Table 2.2	2	Box Gum Woodland Management Plan - Regeneration and Revegetation Program Requirements	9
Table 2.3	3	Box Gum Woodland Management Plan - Monitoring Program Requirements	11
Table 3.3	1	Correcting Non-Compliances	15
Арр	endi	ces	

Appendix 1	Box Gum Woodland Management Plan
Appendix 2	Lynwood Quarry, Marulan NSW EPBC Approval 2012/6560
Appendix 3	Conservation Agreement Lodgement 2013
Appendix 4	Overview of Operations



## 1.0 Introduction

Lynwood Quarry (the quarry) is a hard rock quarry owned and operated by Holcim (Australia) Pty Ltd (Holcim) located west of Marulan. Holcim is the trading name for Holcim (Australia) Pty Ltd which as a member of the LafargeHolcim group is one of the leading suppliers of heavy construction material products in Australia, operating over 80 quarries, over 200 fixed concrete plants and a fleet of over 900 concrete delivery trucks. Holcim began quarry operations at Lynwood Quarry in 2010 and since this time has provided high quality sand and aggregates for use in construction and landscaping across the local, regional and Sydney markets.

It was originally granted development consent under the NSW *Environmental Planning and Assessment Act* 1979 (EP&A Act) in December 2005. The key features of the approved operations are shown in Figure 1 in **Appendix 4.** 

Consideration of the listed matters of national environmental significance (MNES) was undertaken in 2005 for the environmental assessment. This assessment did not identify any MNES pertinent to the development. Holcim commenced construction of the quarry in late 2010 with operations commencing in October 2015.

Part way through construction works, as a result of pre-clearance site inspections by environmental personnel, MNES were identified. They included the Hoary Sunray (Leucochrysum albicans var. tricolor) and the White Box, Yellow Box, Blakely's Red Gum Grassy Woodland and Derived Native Grassland Critically Endangered Ecological Community (CEEC). The Hoary Sunray is listed as an endangered species under the Environment Protection and Biodiversity Conservation Act 1999 (EPBC Act). At the time of the original ecological assessment in 2005 the White Box, Yellow Box, Blakely's Red Gum Grassy Woodland and Derived Native Grassland was not listed under the EPBC Act. The woodland community was subsequently listed under the EPBC Act in May 2006. Approximately 19.6 hectares of the CEEC was identified within the Project Area, of which 7.9 hectares was approved to be impacted by the quarry development.

The project was assessed under the Environment Protection and Biodiversity Conservation Act 1999 (EPBC Act). Two referrals have been made for the quarry under the *Environment Protection and Biodiversity Conservation Act 1999* (EPBC Act). The first referral related to the impacts of Lynwood Quarry on Matters of National Environmental Significance (MNES) associated with the NSW approved quarry at the time of the referral. That referral, (Ref: 2012/6560) was found to be a controlled action and on 13 September 2013 was granted approval subject to conditions.

The second referral related to a second quarrying area at Lynwood Quarry referred to as the Granite Pit. The extension of quarrying into the Granite Pit was referred in 2016 (Ref: 2016/7653) and was found to not be a controlled action.

This document provides an annual compliance report for EPBC Approval 2012/6560.

#### 1.1 Purpose

This annual compliance report for January to December 2018 has been prepared to meet the reporting requirements of **Condition 8** of the EPBC Approval 2012/6560. Condition 8 of the EPBC Approval 2012/6560 states:

'Within three months of every 12 month anniversary of the commencement of the action, the person taking the action must publish a report on their website addressing compliance with each of the conditions of this approval, including implementation of the BGWMP as specified in the conditions. Documentary evidence



providing proof of the date of publication must be provided to the Department at the same time as the compliance report is published. Non-compliances with any of the conditions of this approval must be reported to the Department within 2 business days of becoming aware of the non-compliance.'

Holcim is required to submit an annual report by 20 March of each year. This is the report for the 2018 calendar year.

#### 1.2 Description of Activities

The approved controlled action comprises aspects of the quarry resulting in surface disturbance as shown in Figure 1.4 in **Appendix 1**. Ecological impacts associated with the action include impacts on the identified MNES, specifically, the removal of:

- 7.9 hectares of the EPBC listed White Box, Yellow Box, Blakely's Red Gum Grassy Woodland and Derived Native Grassland CEEC
- approximately 160 individuals of the EPBC listed endangered plant species, the hoary sunray (Leucochrysum albicans var. tricolor), out of a very large total population of about 558,000 plants (refer to Figure 1.3 in **Appendix 1**).

A range of measures to avoid or mitigate impacts on MNES were implemented as part of the Lynwood Quarry development, and a Biodiversity Offset Package has been approved to compensate for residual and unavoidable impacts (refer to Figure 1.4 in **Appendix 1** which outlines the Biodiversity Offset Area).

A Box Gum Woodland Management Plan (BGWMP) (**Appendix 1**) was prepared and approved in accordance with Condition 2 of the approval, providing a framework for the implementation of ecological management actions, regeneration and revegetation strategies, procedures, controls and monitoring programs for the Biodiversity Offset Area. The Biodiversity Offset Area aims to protect and enhance the extent and condition of critically endangered box gum woodland, provide protection for hoary sunray habitat and increase local and regional biodiversity connectivity.



# 2.0 EPBC Approval Conditions and Compliance

The proposed action was granted approval as a controlled action (Ref: 2012/6560) under the EPBC Act subject to **13 Conditions** to ensure the protection, sustainability and viability of the MNES within the Referral Area. The approval conditions are detailed in **Table 2.1**, along with a statement of compliance for the reporting period.



**Table 2.1 Approval Conditions - Compliance Status** 

Condition Number/ Reference	Condition	Is the project compliant with this condition?	Evidence/Comments
1	The person taking the action must not clear more than 7.9 hectares of the ecological community White Box-Yellow Box-Blakely's Red Gum Grassy Woodland and Derived Native Grassland.	Compliant	Less than 7.9 hectares of the ecological community White Box- Yellow Box-Blakely's Red Gum Grassy Woodland and Derived Native Grassland approved to be cleared has been removed as of 31 December 2018. Email provided to Umwelt by Holcim on 22 March 2019 outlining disturbance area for 2018. Disturbance has only occurred within a new development area not relevant to this EPBC approval.
2	To assist in mitigating the impacts of the proposal on White Box- Yellow Box-Blakely's Red Gum Grassy Woodland and Derived Native Grassland (box gum woodland), the person taking the action must prepare and submit a Box Gum Woodland Management Plan (BGWMP) for Minister's written approval prior to commencement of the action. The BGWMP must include;	Compliant	Box Gum Woodland Management Plan implemented on 11 November 2013.  The BGWMP was submitted to the Minister for approval on 24 September 2013 and approval was granted on 11 November 2013. Confirmation of this approval is provided in Appendix 2. A copy of the BGWMP is provided in Appendix 1.  Due to unforeseen staff changes, several Regeneration and Revegetation Monitoring Program requirements have not been completed during the 2018 reporting period. These are outlined in Table 2.2 and Table 2.3. Corrective actions are outlined in Table 3.1.
2 cont.	a. Management actions designed to improve the ecological quality of box gum woodland on the project area (refer to Map at Schedule 1) and proposed biodiversity offset area and protect it from degradation for the duration of the action's impact on box gum woodland.	Compliant	Covered in the BGWMP (Appendix 1).
2 cont.	Regeneration and revegetation strategies for box gum woodland on the project area and the proposed biodiversity offset area (refer to Map at Schedule 1) to improve the ecological quality of	Compliant	Covered in the BGWMP (Appendix 1).



Condition Number/ Reference	Condition	Is the project compliant with this condition?	Evidence/Comments
	these areas of box gum woodland.		
2 cont.	b. An ecological monitoring program to monitor the success of the management actions in the BGWMP and define measurable targets of management actions, performance indicators, and an adaptive management framework for the duration of the action's impact on box gum woodland.	Compliant	Covered in the BGWMP ( <b>Appendix 1</b> ).
2 cont.	c. Management of the offset site as above from commencement of the action. The action must not commence until the BGWMP is approved by the Minister. The approved BGWMP must be implemented.	Non-compliant	Due to unforeseen staff changes, several Regeneration and Revegetation Monitoring Program requirements have not been completed during the 2018 reporting period. These are outlined in <b>Table 2.2</b> and <b>Table 2.3</b> . Corrective actions are outlined in <b>Table 3.1</b> .
3	To compensate for the loss of 7.9 hectares of box gum woodland the person taking the action must secure the lands identified as the 'Proposed Biodiversity Offset Area' in the Map at Schedule 1 of this notice as a biodiversity offset and protect the lands for the duration of the action's impact through a conservation agreement under section 69 of the NSW National Parks and Wildlife Act 1974. The conservation agreement must state; 'This agreement must not be terminated without the written consent of 'The Minister Administering the Commonwealth Environment Protection and Biodiversity Conservation Act 1999'.	Compliant	A section 69 Conservation Agreement application was lodged with the NSW Office of Environment and Heritage on 18 November 2013. After processing of the application by OEH, a conservation agreement was drafted in 2017 and submitted to OEH. After review by OEH, the draft agreement was provided back to Holcim with comments. The conservation agreement is still in the process of being finalised as of April 2019 but is nearing completion.  Wording within the draft agreement will reflect this condition. Final wording of the approved document is at the discretion of the NSW Biodiversity Conservation Trust.
			The offset area is currently being managed as a conservation area while the agreement is being finalised.
4	Prior to the commencement of the action the person taking the action must provide evidence to the Department of;  a. Their ownership of the offset lands described in Condition 3 along with offset attributes, shapefiles	Compliant	Holcim provided evidence of the ownership of the offset lands described in Condition 3 along with offset attributes, shapefiles and textual descriptions and maps to clearly define the location and boundaries of the offset sites on 26 November 2013.  A section 69 conservation agreement was lodged with the NSW



Condition Number/ Reference	Condition	Is the project compliant with this condition?	Evidence/Comments
	<ul> <li>and textual descriptions and maps to clearly define the location and boundaries of the offset sites.</li> <li>b. Lodgement of the section 69 conservation agreement application form with the NSW Office of Environment and Heritage.</li> </ul>		Office of Environment and Heritage on 18 November 2013. Confirmation of lodgement is provided as <b>Appendix 3</b> . As noted in condition 6 below, the date of commencement of the action was 20 December 2013. The section 69 application was therefore lodged prior to commencement of the action.
5	If the person taking the action is unable to comply with Conditions 3 and 4 above they must propose an alternative offset strategy for box gum woodland that meets the current Commonwealth EPBC Act Environmental Offsets Policy. The proposed action must not commence until the alternative proposed offset has been approved in writing by the Minister.	Not applicable	Not applicable.
6	Within 30 days after the commencement of the action, the person taking the action must advise the Department in writing of the actual date of commencement.	Compliant	Holcim notified the Department on 5 December 2013 the action was scheduled to commence in January 2014. The action was later commenced by Holcim on 20 December 2013. Written notification of the actual commencement date was overlooked due to staffing changes. Formal notification was provided to the Department in the 2014 compliance report, dated May 2015, submitted and published on Holcim's website.
			This is an historical non-compliance as the pre notification was not accurate and the requirement for notification within 30 days after commencement was technically not met, however, as notification has occurred it is considered compliant in this reporting period which covers the 2018 calendar year.
7	The person taking the action must maintain accurate records substantiating all activities associated with or relevant to these conditions of approval, including measures taken to implement the offset and BGWMP, and make them available upon request to the	Non-compliant	A compliance register was developed for Lynwood Quarry to maintain all records and evidence to substantiate activities undertaken on the site to implement this approval, the BGWMP and to protect the Biodiversity Offset Area.
	Department. Such records may be subject to audit by the Department or an independent auditor in accordance with section 458 of the EPBC Act, or used to		Due to unforeseen staff turnover in 2018, accurate records of all activities could not be verified. This will be addressed and rectified in the next reporting period.  Management activities will continue to be actioned throughout



Condition Number/ Reference	Condition	Is the project compliant with this condition?	Evidence/Comments
	verify compliance with the conditions of approval.  Summaries of audits will be posted on the Department's website. The results of the audits may also be publicised through the general media.		the next reporting period.
8	Within three months of every 12 month anniversary of the commencement of the action, the person taking the action must publish a report on their website addressing compliance with each of the conditions of this approval, including implementation of the BGWMP as specified in the conditions. Documentary evidence providing proof of the date of publication must be provided to the Department at the same time as the compliance report is published. Non-compliance with any of the conditions of this approval must be reported to the Department within 2 business days of becoming aware of the non-compliance.	Non-compliant	The 2014, 2015, 2016 and 2017 annual compliance reports are published on the Holcim website: <a href="http://www.holcim.com.au/lynwood.html">http://www.holcim.com.au/lynwood.html</a> Due to unforeseen staff turnover in 2018, the 2017 report was not uploaded to the Holcim website until March 2019.  The 2018 report will be published within 3 months of the 20 March.
9	Upon the direction of the Minister, the person taking the action must ensure that an independent audit of compliance with the conditions of approval is conducted and a report submitted to the Minister. The independent auditor must be approved by the Minister prior to the commencement of the audit. Audit criteria must be agreed to by the Minister and the audit report must address the criteria to the satisfaction of the Minister	Compliant	No such requests have been received from the Minister.
10	If the person taking the action wishes to carry out any activity otherwise than in accordance with the Plan a specified in the conditions, the person taking the action must submit to the Department for the Minister's written approval a revised version of that Plan. The varied activity shall not commence until the Minister has approved the varied Plan in writing. The Minister will not approve a varied Plan unless the revised Plan	Compliant	Holcim has advised that there have not been any variations to the action or intended management practises.



Condition Number/ Reference	Condition	Is the project compliant with this condition?	Evidence/Comments
	would result in an equivalent or improved environmental outcome over time. If the Minister approves the revised Plan, that Plan must be implemented in place of the Plan originally approved.		
11	If the Minister believes that it is necessary or convenient for the better protection of listed threatened species and ecological communities to do so, the Minister may request that the person taking the action make specified revisions to the Plan specified in the conditions and submit the revised Plan for the Minister's written approval. The person taking the action must comply with any such request. The revised approved Plan must be implemented. Unless the Minister has approved the revised Plan then the person taking the action must continue to implement the Plan originally approved.	Compliant	No such requests have been received from the Minister.
12	If, at any time after 5 years from the date of this approval, the person taking the action has not substantially commenced the action, then the person taking the action must not substantially commence the action without the written agreement of the Minister.	Compliant	The action was commenced by Holcim on 20 December 2013 and was substantially progressed during 2014. This was within 5 years of the date of the approval.
13	Unless otherwise agreed to in writing by the Minister, the person taking the action must publish the Plan and Program referred to in these conditions of approval on their website. The Plan and Program must be published on the website within 1 month of being approved.	Compliant	Completed and reported on in 2014. The BGWMP has been uploaded to the Holcim website and is accessible at <a href="http://www.holcim.com.au/lynwood.html">http://www.holcim.com.au/lynwood.html</a> . Assessed as compliant for the reporting period as the approved document is published and available.

The BGWMP required by **Condition 2** contains management actions designed to improve and protect the ecological quality of box gum woodland in the Conservation Area. These management actions are discussed in **Table 2.2** and **Table 2.3** below.



Table 2.2 Box Gum Woodland Management Plan - Regeneration and Revegetation Program Requirements

Activity	Description	Timeframe as defined in the BGWMP	Progress in 2018	Status
Fencing	Fence entire Biodiversity Offset Area (offset area).	2013/14	All required fencing has been completed.	Compliant
Natural regeneration of derived native grassland	Exclusion of stock from the offset area.	2013/14	The offset are is free from grazing activities by stock.	Compliant
Seed collection for direct seeding	Seed collection to target box-gum woodland using local provenance. Direct seeding of 5.5 hectares of the offset area.	2013/14	Completed	Compliant
Site preparation for direct seeding	Light scarification of the ground if deemed essential to seed germination (i.e. if seeing coincides with very dry conditions)	2014/14	Completed	Compliant
Direct seeding	Direct seeding of 5.5 hectares. Seeding to be conducted using a tractor with fertilizer spreader and vermiculate.	2014/15	Completed	Compliant
Planting of tube stock	5.5 hectares of the existing native pasture to be revegetated using tube stock at a density of 600 stems per hectare. No deep ripping is to be conducted.	2014/15	To be initiated in 2019	Planned for 2019
Tube stock propagation	Tube stock quantity to be sufficient to revegetate 5.5 hectares.	2013/14	To be initiated in 2019	Planned for 2019
Site preparation for tube stock planting	Slashing/mowing of 5.5 hectare site prior to planting.	2014/15	To be initiated in 2019	Planned for 2019



Activity	Description	Timeframe as defined in the BGWMP	Progress in 2018	Status
Weed management within revegetation/reg eneration area	Biannual weed management action to be conducted across 30% (approximately 7 hectares) of the offset area. Spraying to occur prior to the flowering of weed species with follow up spraying to be undertaken after the initial round of spraying has taken effect.	6 monthly until 2017/18	Large Scale weed control targeting species of priority species serrated tussock (Nassella trichotoma) and blackberry (Rubus fruticosus) was only conducted by contractor within the Offset area in March 2018.  Holcim will continue biannual weed management within the revegetation/regeneration area during the next reporting period.	Non-compliant
Monitoring of revegetation/reg eneration area	Annual monitoring to be undertaken in order to determine the success or otherwise of revegetation works and the progress of natural regeneration. Permanent monitoring plots to be established during the first year of monitoring.	2015/16 2016/17 2017/18	Due to unforeseen staff turnover in 2018, no documentation detailing vegetation monitoring in revegetation areas could be found. It is therefore understood that no monitoring was undertaken.  Holcim will re-establish monitoring during the next reporting period as required by the approval.	Non-compliant



Table 2.3 Box Gum Woodland Management Plan - Monitoring Program Requirements

Focus	Description of Monitoring	Frequency	Progress in 2018	Compliance Status
Weed Management	Weed assessments are to be undertaken by the Environment Officer every six months in the offset area. Outbreaks of weeds are to be controlled using spraying, slashing or manual removal. Where appropriate, the local weeds authority and the Goulburn-Mulwaree Council will be consulted regarding weed control measures.	6 monthly from establishment of offset area	Due to unforeseen staff turnover in 2018, no documentation detailing weed management inspections in 2018 could be found.  Large Scale weed control targeting species of priority species serrated tussock (Nassella trichotoma) and blackberry (Rubus fruticosus) was conducted by contractor in March 2018.  Holcim will continue biannual weed management within the revegetation/regeneration area during the next reporting period.	Non-compliant
Feral animals	Feral fauna species are to be visually monitored during the Environmental Officer's six-monthly inspections and during fauna surveys undertaken once every three years. Measures to control feral species are to be implemented as required and in consultation with the Rural Lands Protection Board, where necessary.	Opportunistic and during scheduled 6 monthly and 3 yearly monitoring.	Due to unforeseen staff turnover in 2018, no documentation detailing specific monitoring of feral fauna species in 2018 could be found.  However, Kangaroo culls have occurred during 2018 to reduce numbers on site. Feral animal management will continue in the next reporting period.  As management measures have been implemented this has been assessed as compliant despite the absence of some records.	Compliant



Focus	Description of Monitoring	Frequency	Progress in 2018	Compliance Status
Retained vegetation	The condition of retained vegetation is currently monitored once every three years by a qualified ecologist to identify any change in habitat quality. Permanent monitoring plots are located in the northern Habitat Management Area, on Joarimin Creek, and in the Cultural Heritage Management Zone. The permanent monitoring plot in the Cultural Heritage Management Zone in the offset area will form part of the offset monitoring requirements. The following will be recorded:  • General health of vegetation;	3 yearly	Ecological monitoring was conducted as part of the conservation agreement by Umwelt on 16 June 2017.	Compliant
	Evidence of natural regeneration;			
	Occurrence and abundance of weed species;			
	<ul> <li>Signs of disturbance, either by stock or humans;</li> </ul>			
	Evidence of feral animals; and			
	<ul> <li>Any observable impacts of the operation, such as the effectiveness of sediment and erosion control structures</li> </ul>			
	At each vegetation plot, species diversity and structural composition is to be recorded. Photo monitoring will also be undertaken at established photo monitoring points at each monitoring site. Fauna will also be monitored at these sites.			



Focus	Description of Monitoring	Frequency	Progress in 2018	Compliance Status
Revegetation areas	Following revegetation works, monitoring is to be undertaken to assess the program of the revegetation program. The offset area will be included in the existing monitoring schedule for revegetation areas. Specifically, the monitoring inspections will assess:  • The extent of the vegetation cover and species diversity, and any requirement for additional revegetation works to be undertaken;  • The general health of the vegetation  • Any occurrence of weed species in the revegetation area and any requirements for weed control'  • Feral animals and the need for control;  • Erosion and the need for repair of eroded areas;  • Fire management  • Any signs of disturbance, either by animals or humans; and  • The success of any management programs implemented following previous monitoring inspections.	Three monthly for first three years following completion of rehabilitation works. Annually thereafter.	Due to unforeseen staff turnover in 2018, no documentation detailing revegetation monitoring in 2018 could be found.  Holcim will re-establish monitoring in the 2019 reporting period as required by the approval.	Non-compliant



Focus	Description of Monitoring	Frequency	Progress in 2018	Compliance Status
Revegetation areas (cont.)	<ul> <li>In addition to annual monitoring the Environmental Officer will inspect the offset area revegetated areas every three months for the first three years after the completion of rehabilitation works. This inspection will include: <ul> <li>The general health of the vegetation and the need for fertilisation;</li> <li>The growth of the vegetation and the need to replace any dead plants;</li> <li>Any erosion and the need for sediment and erosion controls to be implemented;</li> <li>Any occurrence of weed species in the revegetation area and any requirements for weed control activities: and</li> <li>Signs of disturbance and the need to access controls.</li> </ul> </li></ul>	Three monthly for first three years following completion of rehabilitation works. Annually thereafter.	Due to unforeseen staff turnover in 2018, no documentation detailing revegetation monitoring in 2018 could be found.  Holcim will re-establish monitoring in the 2019 reporting period as required by the approval.	Non-compliant
Box gum woodland	Ecological monitoring of reattained box gum woodland patches will be undertaken annually against benchmark sites for a period of 5 years with the monitoring frequency to be reassessed after that time. This monitoring will assess the condition and recovery of box gum woodland at the site. Permanent plots and photographic monitoring sites will be established to allow for comparison between monitoring events.	Annually for years 0-5 following establishment of offset area, biannually for years 6-11 following successful implementation of rehabilitation.	Due to unforeseen staff turnover in 2018, no documentation detailing Box Gum Woodland monitoring in 2018 could be found.  Holcim will re-establish monitoring in the 2019 reporting period as required by the approval.	Non-compliant



# 3.0 Correcting Non-Compliances

Due to unforeseen staff changeover in 2018, three non-compliances with the conditions of the EPBC approval and six non-compliances with the Box Gum Woodland Management Plan were recorded for Holcim during the 2018 reporting period.

**Table 3.1 Correcting Non-Compliances** 

EPBC Approval Condition / BGWMP Requirement	Non Compliance	Date Detected	Departme nt Notified	Future Corrective Actions	Tentative Timeframe for Completion
Condition 2c.	BGWMP Implementation	02/04/19	Within this report.	See below.	See below
Condition 7	Maintain accurate records	02/04/19	Within this report.	The compliance register will be updated accordingly.	30/06/19
Condition 8	Website management	02/04/19	Within this report.	The 2017 report has been published on the Holcim website. The 2018 report will be published within 3 months of the 20 March.	20/06/19
BGWMP Regeneration and Revegetation Program Requirements	Weed management within revegetation/re generation area	02/04/19	Within this report.	Holcim will continue biannual weed management within the revegetation/regeneration area during the next reporting period.	31/12/19
BGWMP Regeneration and Revegetation Program Requirements	Monitoring of revegetation/re generation area	02/04/19	Within this report.	Holcim will re-establish monitoring during the next reporting period as required by the approval.	31/12/19
BGWMP Monitoring Program Requirements	Weed Management	02/04/19	Within this report.	Holcim will continue biannual weed management within the revegetation/regeneration area during the next reporting period.	31/12/19
BGWMP Monitoring Program Requirements	Revegetation areas	02/04/19	Within this report.	Holcim will re-establish monitoring in the 2019 reporting period as required by the approval.	31/12/19
BGWMP Monitoring Program Requirements	Revegetation areas (cont.)	02/04/19	Within this report.	Holcim will re-establish monitoring in the 2019 reporting period as required by the approval.	31/12/19



EPBC Approval Condition / BGWMP Requirement	Non Compliance	Date Detected	Departme nt Notified	Future Corrective Actions	Tentative Timeframe for Completion
BGWMP Monitoring Program Requirements	Box gum woodland	02/04/19	Within this report.	Holcim will re-establish monitoring in the 2019 reporting period as required by the approval.	31/12/19

Holcim has advised that it remains dedicated to meeting its objectives under the EPBC Act by meeting the actions required by the EPBC Approval and committed to under the BGWMP, and will endeavour to restore compliance with these actions during the next reporting period.

Umwelt recommends the implementation of a compliance schedule outlining compliance conditions, actions to be completed, due dates, outcomes and sign off in order to remain compliant with EPBC Approval 2012/6560.



# 4.0 New Environmental Risks

No new environmental risks are noted for the next reporting period.



## 5.0 Declaration of Accuracy


In making this declaration, I am aware that sections 490 and 491 of the Environment Protection and Biodiversity Conservation Act 1999 (Cth) (EPBC Act) make it an offence in certain circumstances to knowingly provide false or misleading information or documents. The offence is punishable on conviction by imprisonment or a fine, or both. I declare that all the information and documentation supporting this compliance report is true and correct in every particular. I am authorised to bind the approval holder to this declaration and that I have no knowledge of that authorisation being revoked at the time of making this declaration.

Signed	
Full Name (please print)	
Position (please print)	
Organisation (please print including ABN/ACN if applicable)	
Date	



# 6.0 Appendices

Appendix 1: Box Gum Woodland Management Plan





## LYNWOOD QUARRY – BOX GUM WOODLAND MANAGEMENT PLAN

#### September 2013

Prepared by Umwelt (Australia) Pty Limited on behalf of Holcim (Australia) Pty Ltd

Project Director: John Merrell
Project Manager: Gabrielle Allan
Report No. 2999/R12/FINAL
Date: September 2013



Newcastle

75 York Street Teralba NSW 2284

Ph. 02 4950 5322

www.umwelt.com.au

## **TABLE OF CONTENTS**

1.0	Intr	oduction	1.1
	1.1	Background	1.1
	1.2	Purpose and Scope	1.2
	1.3	Regulatory Requirements	1.2
	1.4	Authority Consultation	1.3
	1.5	Roles and Responsibility	1.3
2.0	Off	set Description	2.1
	2.1	Direct Land Offset	2.1
	2.2	Additional Direct Actions	2.2
	2.3	Complementary Actions	2.2
	2.4	Process for Establishing the Offset	2.3
3.0	Obj	jectives and Targets	3.1
	3.1	Objectives	3.1
	3.2	Targets	
	3.3	Performance Indicators	3.2
	3.4	Process for Review and Refinement of Targets	3.3
4.0	Ma	nagement Actions	4.1
	4.1	Existing Management Commitments	4.1
		4.1.1 General Native Vegetation Management	
		4.1.2 Habitat Management Areas	
		4.1.3 Rehabilitation of Disturbed Areas	
	4.2	Management of Box Gum Woodland outside Biodiversity Offse Area	
	4.3	Adaptive Management	
	4.3 4.4		
5.0	Off	set Monitoring Program	
0.0	5.1	Monitoring Schedule	
	5.1	Risks to the Implementation of the BGWMP	
	5.2 5.3	Corrective Actions	
6.0	Ror	porting Requirements	6 1
0.0	6.1	Record Keeping	
	6.2	Annual Report	
	6.3	Independent Audit	
7.0	Rev	view of Management Plan	7.1
	'		

8.0	Summary of Commitments	8.1
9.0	References	9.1
	FIGURES	
1.1	Locality Plan	1.1
1.2	Lynwood Quarry Project – Indicative Year 30 Quarry Plan	1.1
1.3	Box Gum Woodland and Hoary Sunray Distribution, and Biodiversity Offset Area	1.1
1.4	Overview of Biodiversity Offset Area	1.1
2.1	Biodiversity Offset Area and Habitat Management Features	2.2
4.1	Adaptive Management Process	4.3
4.2	Hierarchy of Management Plans	4.4
5.1	Identifying the Need for Corrective Actions	5.5

## **APPENDICES**

1 EPBC Act Approval 2012/6560 Conditions

Lynwood Quarry BGWMP Glossary of Terms

## **Glossary of Terms**

BGW	Box Gum Woodland
BGWMP	Box Gum Woodland Management Plan
Box Gum Woodland	'White Box - Yellow Box - Blakely's Red Gum Grassy Woodland and Derived Native Grassland' Critically Endangered Ecological Community
CEEC	Critically Endangered Ecological Community
DECCW	Department of Environment, Climate Change and Water (now Office of Environment and Heritage)
EPBC Act	Environment Protection and Biodiversity Conservation Act 1999 (Commonwealth)
На	Hectares
Holcim Australia	Holcim (Australia) Pty Ltd
The Minister	Minister administering the EPBC Act (includes a delegate of the Minister)
MNES	Matters of National Environmental Significance
Mtpa	Million tonnes per annum
NSW	New South Wales
NPW Act	National Parks and Wildlife Act 1974 (NSW)
SEWPaC	Department of Sustainability, Environment, Water, Population and Communities (Commonwealth)

#### 1.0 Introduction

Lynwood Quarry (the quarry) is a hard rock quarry currently under construction west of Marulan in the Southern Tablelands region of NSW (refer to **Figure 1.1**). Holcim (Australia) Pty Ltd (Holcim Australia) was granted development consent in December 2005 by the NSW Minister for Planning to construct and operate the quarry with a production rate of up to 5 million tonnes per annum (Mtpa) (refer to **Figure 1.2**). Holcim Australia commenced construction of the quarry in late 2010, with operation of the quarry planned to commence in the last quarter of 2014.

During construction, ecological matters of national environmental significance (MNES) were identified within the site. In September 2012, the future works associated with construction and operation of the quarry were referred to the Australian Government under the *Environment Protection and Biodiversity Conservation Act 1999* (EPBC Act). On 25 October 2012, the project was deemed to be a controlled action requiring assessment and approval under the EPBC Act. The project was assessed by preliminary documentation and on 13 September 2013 the project was granted approval under the EPBC Act (EPBC Ref: 2012/6560) subject to conditions.

This Box Gum Woodland Management Plan (BGWMP) has been developed to meet the requirements of the approval decision for the Lynwood Quarry. As stipulated in Condition 2 of the approval decision, which is described in **Section 1.3**, and summarised below, this management plan includes:

- management actions;
- regeneration and revegetation strategies; and
- an ecological monitoring program for box gum woodland.

#### 1.1 Background

Ecological impacts associated with the development of the quarry include impacts on ecological MNES, specifically, the removal of 7.9 hectares of the EPBC-listed critically endangered ecological community (CEEC), White Box - Yellow Box - Blakely's Red Gum Grassy Woodland and Derived Native Grassland (hereafter referred to as box gum woodland); and around 160 individuals of the EPBC-listed endangered plant species hoary sunray (*Leucochrysum albicans var. tricolor*), out of a very large total population of approximately 558,000 plants (refer to **Figure 1.3**).

A range of measures to avoid or mitigate impacts on MNES will be implemented as part of the project, however due to residual and unavoidable impacts on box gum woodland, a Biodiversity Offset Package is required.

As shown in **Figure 1.3**, box gum woodland occurs in three discreet locations within the project area. In addition to the 7.9 hectare patch impacted by the action, there is also a small 1.4 hectare patch located to the north of the site access road, near Marulan Creek (refer to **Section 4.2**), and approximately 27 hectares to the south of the proposed access road which will be incorporated into the proposed Biodiversity Offset Area.

The Biodiversity Offset Package will comprise two components; a 185 hectare direct land offset (the Biodiversity Offset Area) in the south western part of Holcim Australia's holdings (refer to **Figure 1.4**) which will protect all box gum woodland to the south of the access road; and a package of direct actions (non-land) which will enhance quality and resilience of the Biodiversity Offset Area. These components are detailed in **Section 2.0**.

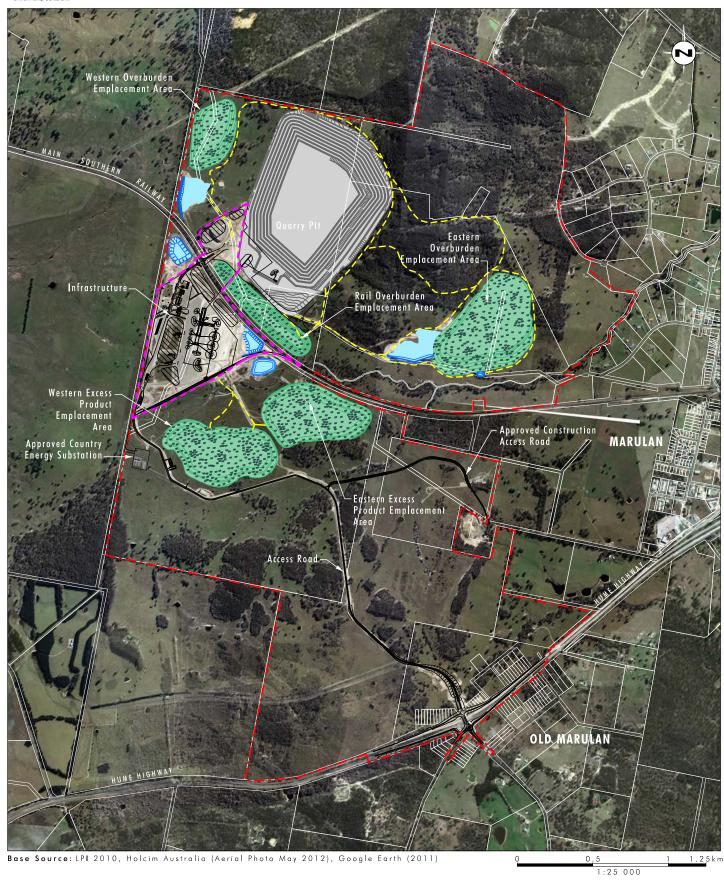




FIGURE 1.1

**Locality Plan** 







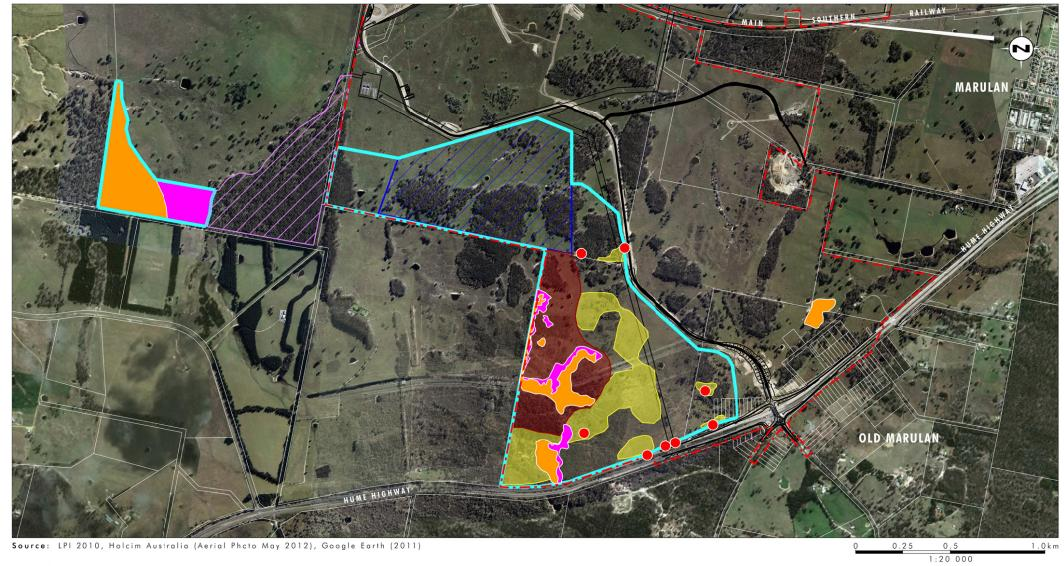
Project Area Rehabilitated Area
Infrastructure Area Dam
Haul Road
NSW EP&A Act Approved Disturbance Area
Quarry Pit

FIGURE 1.2

Lynwood Quarry Project - Indicative Year 30 Quarry Plan

Emplacement Area





Legend

--- Project Area

Biodiversity Offset Area

DIRECT LAND OFFSETS:

Box Gum Woodland Derived Native Grassland (CEEC) Box Gum Woodland CEEC Regeneration Area

Box Gum Woodland (CEEC)

Hoary Sunray Habitat

 Location of Hoary Sunray DIRECT ACTIONS:

COMPLEMENTARY ACTIONS:

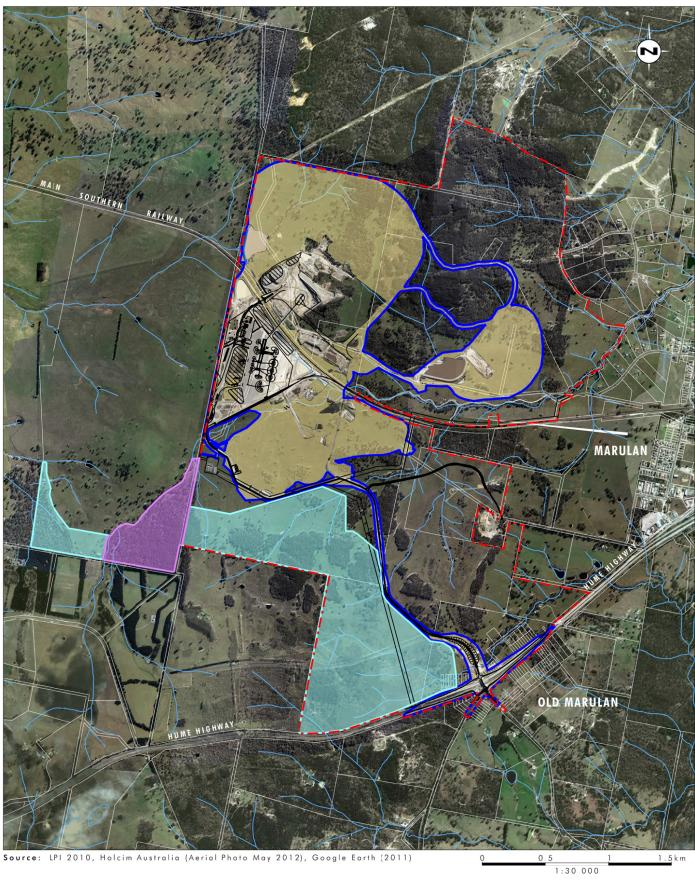
Habitct Management Area

Cultural Heritage Management Zone

FIGURE 1.3

Box Gum Woodland and Hoary Sunray Distribution, and Biodiversity Offset Area





#### Legend

--- Project Area NSW EP&A Act Approved Disturbance Area BPBC Act Controlled Action Disturbance Area Biodiversity Offset Area 💶 Habitct Management Area

FIGURE 1.4

Overview of **Biodiversity Offset Area** 

Drainage

Lynwood Quarry BGWMP Introduction

#### 1.2 Purpose and Scope

The purpose of this BGWMP is to provide a framework for the implementation of ecological management actions, regeneration and revegetation strategies, procedures, controls and monitoring programs for the Biodiversity Offset Area. Specifically, the strategy aims to protect and enhance the extent and condition of critically endangered box gum woodland, provide protection for hoary sunray habitat, increase local and regional biodiversity connectivity and protect sites of cultural heritage significance.

This BGWMP has been developed for a 185 hectare area in the south western part of Holcim Australia's Marulan holdings identified as the proposed Biodiversity Offset Area in EPBC Referral 2012/6560 and described further in **Section 2.0** of this BGWMP. The Biodiversity Offset Area was identified due not only to it being able to specifically target the MNES significantly impacted by the proposal, but it also adds further protection to other MNES and heritage values in addition to enhancing connectivity by protecting non-MNES remnant vegetation as part of an overall strategy to optimise biodiversity values.

The action must not commence until this BGWMP has been approved by the Minister. The approved BGWMP must be implemented (EPBC Approval Condition no. 2).

#### 1.3 Regulatory Requirements

The Commonwealth Department of Sustainability, Environment, Water, Population and Communities (SEWPaC) deemed the project to be a 'controlled action' under the EPBC Act as it was likely to result in significant impacts on EPBC-listed threatened species and ecological communities. The project was assessed by preliminary documentation and on 13 September 2013 the project was granted approval under the EPBC Act (EPBC Ref: 2012/6560) subject to the preparation and approval of a BGWMP and related actions, as summarised below:

#### Approval Condition 2.

To assist in mitigating the impacts of the proposal on White Box-Yellow Box-Blakely's Red Gum Woodland and Derived Native Grassland (box gum woodland), the person taking the action must prepare and submit a Box Gum Woodland Management Plan (BGWMP) for the Minister's written approval prior to commencement of the Action. This BGWMP must include:

- a. management actions designed to improve the ecological quality of box gum woodland on the project area (refer to Map at Schedule 1) and proposed biodiversity offset area and protect it from degradation for the duration of the action's impact on box gum woodland.
- b. regeneration and revegetation strategies for box gum woodland on the project area and the proposed biodiversity offset area (refer to Map at Schedule 1) to improve the ecological quality of these areas of box gum woodland.
- c. an ecological monitoring program to monitor the success of the management actions in the BGWMP and define measureable targets of management actions, performance indicators and an adaptive management framework for the duration of the action's impact on box gum woodland.
- d. Management of the offset site as above from commencement of the action.

The action must not commence until the BGWMP is approved by the Minister. The approved BGWMP must be implemented.

Lynwood Quarry BGWMP Introduction

#### Approval Condition 3.

To compensate for the loss of 7.9 hectares of box gum woodland, Holcim must secure the lands identified as the 'Proposed Biodiversity Offset Area' in the Map at Schedule 1 of this notice as a biodiversity offset and protect the lands for the duration of the action's impact through a conservation agreement under section 69 of the NSW National Parks and Wildlife Act 1979. The conservation agreement must state: 'This agreement must not be terminated without the written consent of 'The Minister Administering the Commonwealth Environment Protection and Biodiversity Conservation Act 1999'.

Other relevant conditions of approval are referred to within this plan and in the summary of commitments in **Section 8.0**. A copy of the conditions of approval is also presented in **Appendix 1**.

An assessment of the consistency of the Biodiversity Offset Area with the EPBC Offset Policy released in October 2012, and the accompanying Offset Assessment Guide, has been undertaken and is included in **Section 2.0**.

#### 1.4 Authority Consultation

Consultation with SEWPaC has been undertaken as part of the EPBC Referral process and the BGWMP will be subject to Commonwealth review and approval.

In addition, Holcim Australia will consult with the NSW Office of Environment and Heritage (OEH) in relation to the preparation of a Conservation Agreement under Section 69 the NSW *National Parks and Wildlife Act 1974* (NPW Act) to provide for the long term conservation of the proposed Biodiversity Offset Area. The Conservation Agreement will be registered on the title of the land and would therefore be transferred should any future sale of the land occur.

#### 1.5 Roles and Responsibility

Roles and responsibilities associated with the implementation of this BGWMP are presented in **Table 1.1** below.

Table 1.1 - Roles and Responsibilities

Title	Roles and Responsibilities
Operations Manager	ensure that sufficient resources are allocated for the implementation of the BGWMP
	authorising internal and external reporting requirements as well as subsequent revisions of the BGWMP
	implementation of the BGWMP to ensure compliance

Table 1.1 - Roles and Responsibilities (cont.)

Title	Roles and Responsibilities
Environmental Officer	<ul> <li>coordinate the day to day implementation of the BGWMP, including the design and implementation of all ecological management and rehabilitation activities</li> </ul>
	<ul> <li>ensure that sufficient time and resources are allocated to allow for the implementation of ecological management and rehabilitation strategies for the Biodiversity Offset Area</li> </ul>
	ensure that sufficient resources and time are allocated to implement the BGWMP monitoring programs
	<ul> <li>ensure that the results of the BGWMP monitoring programs are utilised to refine completion criteria for the site as well as to evaluate the effectiveness of regeneration/rehabilitation practices so as to facilitate continual improvement</li> </ul>
	periodically review progress against condition improvement targets
	ensure all internal and external reporting requirements are met
	facilitate that all relevant records are effectively maintained on site
	<ul> <li>ensure that personnel involved in carrying out and monitoring the BGWMP activities are appropriately qualified, licensed and experienced to undertake the task</li> </ul>
	manage/control access to biodiversity offset area
	<ul> <li>ensure staff and contractors are informed and trained where relevant in relation to controls on activities within the Biodiversity Offset Area</li> </ul>
Holcim Staff and Contractors	receive training regarding controls on activities within the Biodiversity Offset Area
	observe boundaries of Biodiversity Offset Area when undertaking work on site
	<ul> <li>undertake activities in Biodiversity Offset Area in line with directions from Operations Manager and Environmental Officer</li> </ul>

### 2.0 Offset Description

The Biodiversity Offset Package comprises two components. A direct land offset (the Biodiversity Offset Area), as described by **Section 2.1** and a package of direct actions (non-land) described in **Section 2.2**, which will enhance quality and resilience of the Biodiversity Offset Area.

#### 2.1 Direct Land Offset

The Biodiversity Offset Area is shown on **Figure 1.4** and consists of a 185 hectare area located in the south western part of Holcim Australia's holdings. The Biodiversity Offset Area contains both land directly targeting box gum woodland, as well as complementary areas that include non-target MNES, cultural heritage and native vegetation management areas.

The Biodiversity Offset Area consists of two patches of box gum woodland, each containing both woodland and grassland forms of the community; a large patch of hoary sunray habitat; as well as a habitat management area and cultural heritage management area linking the two patches together, which comprise the complementary actions discussed in **Section 2.3**.

The Biodiversity Offset Area was identified as the preferred offset for the following reasons:

- the area specifically targets the MNES significantly affected by the proposal;
- adds further protection to other MNES and heritage values; and
- enhances connectivity with other habitat and riparian management areas, by protecting non-MNES remnant vegetation as part of an overall strategy to optimise biodiversity values.

The following table provides a summary of the key features of the Biodiversity Offset Area and the offset values as presented in the EPBC Referral. The Biodiversity Offset Area as described in this BGWMP is considered to be consistent with the requirements of the EPBC Environment Offsets Policy (SEWPaC 2012)<sup>1</sup>.

Aspect Quantity Total area of offset 185 Ha Area of BGW (Woodland form) 18.9 Ha Area of BGW (Grassland form) 8.3 Ha Total extant BGW in offset 27.2 Ha Area of native pasture to be rehabilitated to BGW 22.0 Ha Other MNES Hoary sunray habitat 27.3 Ha Hoary sunray estimated numbers 200,000 individual plants Summary Total impact to BGW 7.9 hectares comprised of: 7.4 Ha woodland form; and 0.5 Ha grassland form 27.2 Ha ÷ 7.9 Ha = **3.4** Resulting offset ratio (extant vegetation)

Table 2.1 – Offset Statistics

27.2 Ha + 22.0 Ha = 49.2 Ha

49.2 Ha ÷ 7.9 Ha = **6.2** 

\_

Resulting offset ratio, inclusive of rehabilitation

<sup>&</sup>lt;sup>1</sup> Australian Government (2012) Environment Protection and Biodiversity Conservation Act 1999 Environmental Offsets Policy, Department of Sustainability, Environment, Water, Population and Communities (October 2012).

Lynwood Quarry BGWMP Offset Description

#### 2.2 Additional Direct Actions

In addition to the direct land offsets shown in **Table 2.1**, a number of additional direct actions will be undertaken to improve the quality and resilience of the MNES protected within the land offsets. These are summarised in **Table 2.2**, and are detailed in the Offset Management Program in **Section 5.3**.

Action Description Fencing and Fence entire Biodiversity Offset Area and map on operational plans. establishment of Implement staged removal of grazing stock from Biodiversity Offset Areas exclusion zones supporting box gum woodland. Guide stock removal by outcomes of regeneration and weed monitoring. Weed management Undertake weed suppression Undertake natural regeneration of box gum woodland derived native Regeneration and grassland through the exclusion of stock. revegetation Revegetate 11 hectares of the 22 hectare proposed regeneration area (existing native pasture) within the Biodiversity Offset Area with direct seeding and also tube stock propagated from local provenance seed targeting box gum woodland species consistent with the community species list (Australian Government 2006a)<sup>2</sup>.

Table 2.2 - Summary of Direct Actions

#### 2.3 Complementary Actions

In addition to the areas of the offset targeting box gum woodland, the offset also includes a significant area of hoary sunray habitat, as well as patches of non-MNES vegetation and an existing cultural heritage management zone. The offset creates a contiguous corridor through the south of Holcim Australia's holdings, which links to existing habitat management areas and stepping stone corridors (refer to **Figure 2.1**) that have been established under previous planning approvals.

The corridor that results from implementation of this offset package will provide further enhanced connectivity within the area south of Marulan. The Biodiversity Offset Area will be under consistent long-term management and along with the habitat and cultural heritage management areas already committed to by Holcim Australia, represents an important link from a regional perspective.

These areas will perform a significant connectivity role that will enhance the viability and value of the Biodiversity Offset Area.

The Biodiversity Offset Area also includes the existing cultural heritage management zone. This area forms part of the corridor linking the two patches of box gum woodland and the habitat management area. The cultural heritage management zone will continue to be managed in accordance with the existing Lynwood Quarry Aboriginal Heritage Management Plan (Umwelt 2011a)<sup>3</sup>; in addition to the existing Lynwood Quarry Rehabilitation and Landscape Management Plan (Umwelt 2011b)<sup>4</sup>.

Umwelt (Australia) Pty Limited September 2013

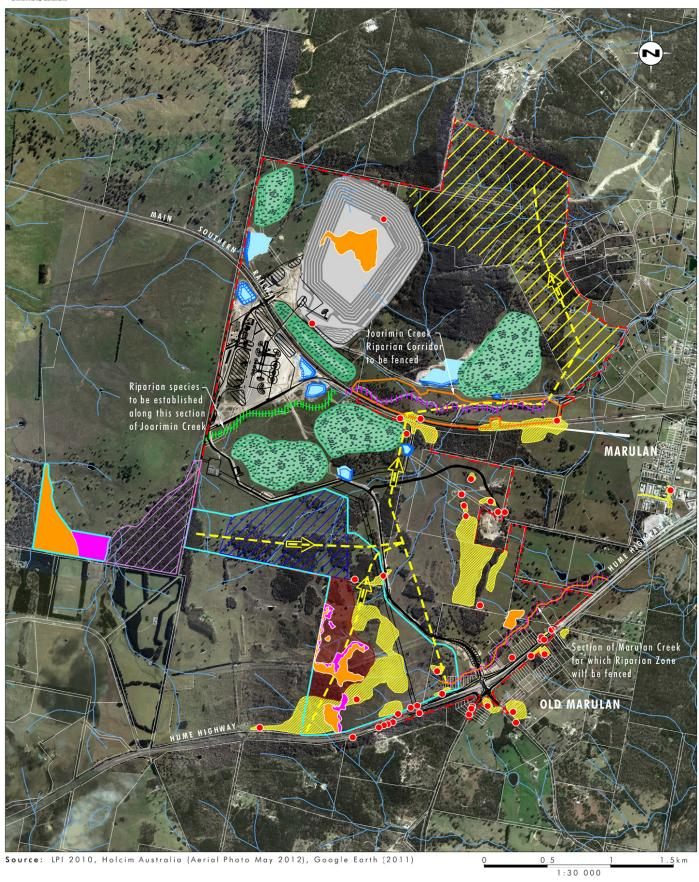
<sup>&</sup>lt;sup>2</sup> Australian Government (2006a) *Species List for the EPBC Act Policy Statement – White Box – Yellow Box – Blakely's Red Gum Grassy Woodlands and Derived Native Grasslands*, Department of the Environment and Heritage, Canberra (May 2006).

<sup>3</sup> Umwelt (Australia) Pty Limited (2011a) *Caring for Country Lynwood Quarry, Marulan Aboriginal Heritage Management Plan Revision 2* Report prepared for Holcim (Australia) Pty Limited

Revision 2, Report prepared for Holcim (Australia) Pty Limited.

<sup>4</sup> Umwelt (Australia) Pty Limited (2011b) Lynwood Quarry Rehabilitation and Landscape Management Plan Revision 2, Report prepared for Holcim (Australia) Pty Limited.





## Legend

--- Project Area Existing Approved Habitat Management Area Existing Approved Core Riparian Corridor Existing Approved Cultural Heritage Management Zone Box Gum Woodland CEEC Regeneration Stepping-Stone Corridor

■ Box Gum Woodland Derived Native Grassland (CEEC) Box Gum Woodland (CEEC)

Hoary Sunray Habitat Location of Hoary Sunray □ Biodiversity Offset Area Habi at Management Area

Drairage

FIGURE 2.1

**Biodiversity Offset Area** and Habitat Management Features

## 2.4 Process for Establishing the Offset

Holcim Australia will prepare a Conservation Agreement under Section 69 of the NPW Act to provide for the long term conservation of the proposed Biodiversity Offset Area. The lands must be protected for the duration of the action's impact. The Conservation Agreement will be registered on the title of the land and would therefore be transferred should any future sale of the land occur. This will require consultation with the NSW Office of Environment and Heritage (OEH).

As per EPBC Approval Condition no. 3, the Conservation Agreement must state 'This agreement must not be terminated without the written consent of the Minister administering the Commonwealth Environment Protection and Biodiversity Conservation Act 1999'.

Holcim Australia must provide evidence to SEWPaC that it owns the offset land, provide SEWPaC with attribute information and maps and evidence that it has lodged a conservation agreement application form with OEH prior to the commencement of the action (EPBC Approval Condition no. 4).

# 3.0 Objectives and Targets

Consistent with the EPBC Environment Offsets Policy (SEWPaC 2012), the Biodiversity Offset Area is to provide 'an overall conservation outcome that improves or maintains the viability of the aspect of the environment that is protected by national environment law and affected by the proposed development'. In this case the 'aspect of the environment' is box gum woodland as a matter of national environmental significance.

Holcim Australia commit to the following objectives and targets to ensure the maintenance or improvement of box gum woodland.

## 3.1 Objectives

The key management actions designed to enhance the quality and extent of box gum woodland include active and passive regeneration and revegetation initiatives. The specific objectives for revegetation and regeneration activities to be implemented to offset significant impacts as a result of the quarry include the following:

- enhance the ecological quality of existing box gum woodland within the Biodiversity Offset Area and protect it from degradation for the duration of the action's impact on box gum woodland;
- re-establish box gum woodland through regeneration and revegetation strategies in areas
  of native pasture that are consistent with the structure and floristics of the listed
  community; and
- improve connectivity between remnants of woodland within the Biodiversity Offset Area.

## 3.2 Targets

The following targets have been developed so that the required works are completed in accordance with this BGWMP, the conditions of approval and rehabilitation and biodiversity management objectives are achieved. Timeframes for targets are identified in **Section 4.4**.

#### **General Management Targets**

- no more than 7.9 hectares of box gum woodland has been cleared (EPBC Approval Condition no. 1);
- the Biodiversity Offset Area has been fenced;
- the Biodiversity Offset Area has been appropriately separated from ongoing quarry operations;
- an adaptive management process has been developed and implemented;
- the monitoring program is being implemented in line with **Section 6.0**; and
- a Conservation Management Agreement has been registered for the site under Section 69 of the NPW Act.

#### 3.3 Performance Indicators

The following performance indicators are to be used to assess the findings of the monitoring program against the approval conditions.

- revegetation areas within the Biodiversity Offset Area contain a flora species assemblage characteristic of the EPBC listed box gum woodland community, including a range of vegetation structural elements such as trees, shrubs, ground cover forbs and grasses, and litter as per the box gum woodland listing advice (Australian Government 2006b)<sup>5</sup> and recovery plan (DECCW 2011)<sup>6</sup>;
- success of the revegetation is in keeping with targets established under the Lynwood Quarry Rehabilitation and Landscape Management Plan (Umwelt 2011b) as summarised below:
  - vegetation has been established;
  - the rehabilitated area is stable;
  - the area is free of significant weed or feral animal problems;
  - the rehabilitated community is representative of the targeted vegetation community;
  - monitoring has indicated that natural regeneration is occurring; and
  - the area has been appropriately separated from ongoing quarry operations;
- success of the revegetation is in keeping with targets which have been developed for box gum woodland regeneration and revegetation areas:
  - no less than 75 percent of planted and regenerating trees are healthy and growing as determined by monitoring;
  - weeds comprise less than 5 percent (foliage cover) of the perennial ground storey;
     and
  - bare ground comprises no more than 15 percent of the ground layer;
- natural regeneration of the dominant overstorey species (white box, yellow box or Blakely's red gum) within the Biodiversity Offset Area regeneration zones (refer to Figure 2.1) is present as determined through monitoring;
- there is no evidence of pest animal infestation within offset area that are adversely impacting vegetation quality (e.g. rabbit warrens, fox dens, competition for hollows from wasps, bees, mynas, etc.); and
- accurate records are being maintained substantiating all activities associated with the BGWMP and approval conditions (EPBC Approval Condition no. 7).

-

<sup>&</sup>lt;sup>5</sup> Australian Government (2006b) White Box – Yellow Box – Blakely's Red Gum Grassy Woodlands and Derived Native Grasslands Listing Advice, Department of the Environment and Heritage, Canberra.

<sup>&</sup>lt;sup>6</sup> Department of Environment, Climate Change and Water NSW (2011) *National Recovery Plan for White Box - Yellow Box - Blakely's Red Gum Grassy Woodland and Derived Native Grassland*, Department of Environment, Climate Change and Water NSW, Sydney (May 2011).

## 3.4 Process for Review and Refinement of Targets

The preliminary targets as described in **Section 3.2** will be reviewed annually (during the annual reporting process) and revised as appropriate throughout the life of the quarry with the targets to be used as the basis for further refinement following:

- · the commencement of ecological management activities; and
- consideration of the results of monitoring programs.

It is envisaged that this process will occur as part of subsequent reviews of the BGWMP and throughout the adaptive management process.

Progress against the targets will be assessed and discussed in an annual report to SEWPaC (refer to **Section 6.0**), which will include the identification of any failures of the criteria, and corrective measures taken to address any such issue or to improve offset management techniques. The monitoring program developed to assess the performance of the Offset Area is outlined in **Section 5.0**.

# 4.0 Management Actions

## 4.1 Existing Management Commitments

The existing State planning approval for the Lynwood Quarry required Holcim Australia to implement a range of management and improvement actions which are complementary to the management of the Biodiversity Offset Area. This BGWMP assumes the application of all existing management plans (as summarised in **Sections 4.1.1** to **4.1.3**) to the proposed Biodiversity Offset Area in addition to further measures to enhance or rehabilitate box gum woodland as described in **Section 4.4**.

All box gum woodland within the Biodiversity Offset Area would be subject to revegetation or rehabilitation, and ongoing management in accordance with the BGWMP.

All other box gum woodland within Holcim Australia's Lynwood Quarry holdings would be managed in accordance with existing management plans and approvals (refer to **Section 4.2**).

In the event of any inconsistency between this BGWMP and any other existing management plans, this BGWMP prevails to the extent of the inconsistency within the area subject to this plan.

#### 4.1.1 General Native Vegetation Management

The Lynwood Quarry Rehabilitation and Landscape Management Plan (Umwelt 2011b) commits to a number of activities for the management of native vegetation which would be applied to the Biodiversity Offset Area and the Habitat Management Area. These are listed below:

- exclusion of stock from operational and sensitive areas, including the Habitat Management Area, Cultural Heritage Management Zone and core riparian areas;
- feral animal and noxious weed control;
- management of erosion and sedimentation;
- · management of fire regimes;
- rehabilitation of disturbed areas with local indigenous species;
- use of local indigenous species in landscaped areas and the linkage and integration of new areas with existing vegetated areas to improve ecological function and provide habitat;
- · management of surface water;
- adaptive management, as required, if a previously unrecorded or assessed threatened species is identified in the Project Area during construction or operation;
- ongoing monitoring and maintenance of all revegetation works and habitat enhancement activities; and
- creation of habitat corridors linking isolated remnant vegetation stands.

### 4.1.2 Habitat Management Areas

An additional 29.8 hectare Habitat Management Area will form part of the corridor between the eastern and western portions of the Biodiversity Offset Area. Management of this area will involve enhancement of the floristic and fauna habitat values through restriction of access, management and general exclusion of stock, and planting or assisted regeneration of indigenous species in accordance with the Lynwood Quarry Rehabilitation and Landscape Management Plan (Umwelt 2011b).

While not necessarily achieving the same level of restoration as the Biodiversity Offset Area, these areas will perform a significant connectivity role that will enhance the viability and value of the Biodiversity Offset Area.

#### 4.1.3 Rehabilitation of Disturbed Areas

Although outside of the Biodiversity Offset Area, land disturbed by the quarry will be rehabilitated in accordance with the Lynwood Quarry Rehabilitation and Landscape Management Plan (Umwelt 2011b) using native species with the objective of facilitating development of native vegetation communities comparable in composition to those presently found within the quarry area. Rehabilitation will be undertaken progressively throughout the life of the quarry as areas become available. Rehabilitation practice and staging will be managed in accordance with the Lynwood Quarry Rehabilitation and Landscape Management Plan (Umwelt 2011b).

Rehabilitation works will include the spreading of cleared vegetation (including weed-free mulch created during clearing) over the rehabilitated surfaces to provide organic matter and a local seed source, plus seeding of top-soiled areas with native species. A revegetation species list has been developed on the basis of extant vegetation communities and will enable use of species mixes targeted at development of vegetation communities appropriate to the landscape and adjacent remnant communities.

# 4.2 Management of Box Gum Woodland outside Biodiversity Offset Area

Within the project area, 1.4 hectares of box gum woodland will be retained outside the Biodiversity Offset Area. This patch will not be disturbed by the action, however it has not been included as part of the offset as it is located on the northern side of the access road, and is disconnected from the Biodiversity Offset Area.

This patch will be managed in accordance with existing management plans and approvals, in particular, the Lynwood Quarry Rehabilitation and Landscape Management Plan (Umwelt 2011b). As described in **Section 4.1.1**, management of this patch would include (but not be limited to) the following actions:

- exclusion of stock:
- feral animal and noxious weed control;
- management of erosion and sedimentation;
- management of fire regimes; and
- rehabilitation of disturbed areas with local indigenous species.

All other box gum woodland within the project area not disturbed by the action are within the offset area, with the management measures to be implemented for these areas outlined within this BGWMP.

## 4.3 Adaptive Management

A strong feedback loop between monitoring and management will be established. Adaptive management of the Biodiversity Offset Area will be responsive to any new ecological data that may arise through the monitoring described in **Section 5.0**, legislative change or any other studies completed at the site. This will enable a flexible approach to management requirements of the Biodiversity Offset Area, allowing ongoing feedback and refinement of the management strategy.

Adaptive management will be a key mechanism to address the risks to the successful implementation of this BGWMP (refer to **Section 1.5**). This will involve ongoing evaluation of management measures required to address issues such as weed infestation, bushfire, feral animals and revegetation failure.

The guide to undertaking strategic assessments (Australian Government 2012)<sup>7</sup> describes the framework of adaptive management as a systematic process for continually improving management practices through learning from the outcomes of previous management. **Figure 4.1** is reproduced from the guide and illustrates the process of adaptive management to be implemented in this BGWMP.

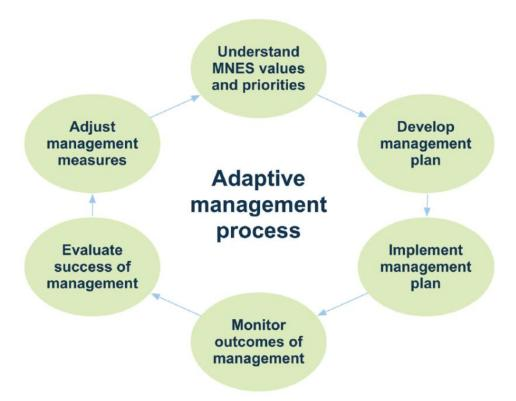


Figure 4.1 – Adaptive Management Process Source: Figure 2 in Australian Gov't (2012)

\_

<sup>&</sup>lt;sup>7</sup> Australian Government (2012) A Guide to Undertaking Strategic Assessments: Environment Protection and Biodiversity Conservation Act 1999, Department of Sustainability, Environment, Water, Population and Communities (November 2012).

The flowchart presented in **Figure 4.2** provides a summary of the hierarchy of management plans associated with the management of the Biodiversity Offset Area. The overarching management plan is the Lynwood Quarry Rehabilitation and Landscape Management Plan (Umwelt 2011b), which links in to the Aboriginal Heritage Management Plan and this BGWMP. The green elements of the flow chart represent components of the BGWMP, while blue elements represent established plans under the NSW State Government Approval.

Key components of the BGWMP will be the adaptive management continual improvement loop between the monitoring and management programs.

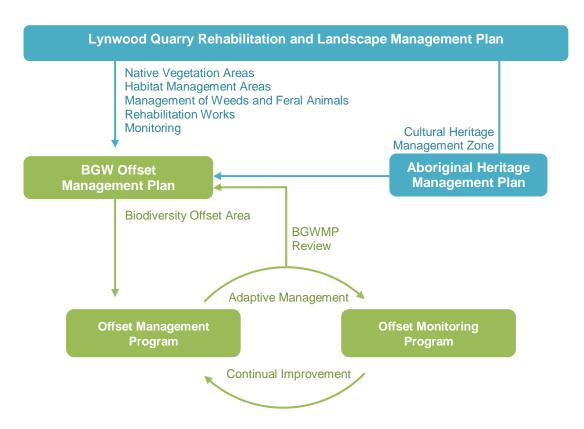


Figure 4.2 - Hierarchy of Management Plans

## 4.4 Offset Management Program

The Offset Management Program as shown in **Tables 4.1** to **4.4** details the direct actions and an estimate of the associated investment required by Holcim Australia to improve the quality and resilience of box gum woodland in the Biodiversity Offset Area.

Management and rehabilitation activities over an initial five year period estimated to a value of approximately \$100,000 (including a 10 percent contingency) will be funded by Holcim Australia.

Lynwood Quarry BGWMP Management Actions

Table 4.1 – Offset Management Program: Establishment of Biodiversity Offset Area

Activity	Description	Responsibility	Timeframe	Estimated Budget
Fencing	Fence entire Biodiversity Offset Area.	Operations	2013/14	\$38,250.00
	Estimated cost includes installation of 2,550 metres of stock proof perimeter fence by fencing contractor.	Manager		

Table 4.2 – Offset Management Program: Regeneration and Revegetation

Activity	Description	Responsibility	Timeframe	Estimated Budget
Natural regeneration of derived native grassland	Natural regeneration of derived native grassland through fencing and exclusion of stock.	Operations Manager	2013/14	See Table 4.1
Seed collection for direct seeding	Seed collection will target key box gum woodland using local provenance where available.  11 hectares (50%) of the existing native pasture will require active revegetation works in the form of tube stock planting or direct seeding. 5.5 hectares will be direct seeded and the remainder will be planted with tube stock.	Environmental Officer	2013/14	\$9,240.00
	A seeding rate of 2000g/ha has been used with this mix to be comprised of both canopy and understorey species. It is not considered necessary to include grass species in the seed mix given the quality of existing groundcover.			
Site preparation for direct seeding	Depending on conditions at the time of seeding, light scarification of the ground surface may be required in order to create niche areas for seeds to germinate. In order to minimise the impact on the existing native grassland. This method will only be used where considered essential to seed germination and establishment.	Environmental Officer	2014/15	\$1,600.00
Direct seeding	It is assumed that 5.5 hectares of the site will be revegetated using direct seeding. Seeding will be conducted using a tractor with fertiliser spreader (no fertiliser to be used) and vermiculate (bulking agent).	Environmental Officer	2014/15	\$1,600.00

Lynwood Quarry BGWMP Management Actions

Table 4.2 – Offset Management Program: Regeneration and Revegetation (cont.)

Activity	Description	Responsibility	Timeframe	Estimated Budget
Tube stock propagation (including local provenance seed collection).	5.5 hectares of the existing native pasture will be revegetated using tube stock. The final target rate for box-gum grassy woodlands is 30/40 stems per hectare of canopy species with scattered shrubs (Rawlings et al 2010). In order to allow for seedling mortalities as revegetation areas mature, it is recommended that small trees (trees that have grown to less than 10cm diameter at breast height) have a density of at least 400 stems per hectare. As trees mature to dimensions greater than 10cm diameter and taller than breast height it is considered that 250 stems per hectare is a minimum target density (Rawlings et al 2010).  In order to account for mortality of seedlings a planting rate of 600 stems per	Environmental Officer	2013/14	\$5,940.00
	hectare has been allowed.			
Site preparation for tube stock planting	Slashing/mowing of 5.5 hectare site prior to planting.	Environmental Officer	2014/15	\$800.00
Planting of tube stock	It is assumed that 5.5 hectares of the site will be revegetated using tube stock and a planting rate of 600 stems per hectare has been allowed. Given that the native grasslands at the site are considered to be in good health no allowance has been made for deep ripping of the substrate. It is considered that deep ripping may expose the disturbed ground to infestation of exotic grass and broadleaf species.	Environmental Officer	2014/15	\$6,600.00

Lynwood Quarry BGWMP Management Actions

Table 4.3 – Offset Management Program: Operational Management Actions

Activity	Description	Responsibility	Timeframe	Estimated Budget
Weed management within revegetation/regeneration area	Weed density is considered to be low to moderate within the Biodiversity Offset Area. It is considered that weed management will be required to be undertaken on a biennial basis across 30% (approximately 7 hectares) of the Biodiversity Offset Area.	Environmental Officer	6 monthly until 2017/18	\$3,000.00 per annum
	Spraying will be timed to occur prior to flowering of weed species with follow up spraying to be conducted after the initial round of spraying has taken effect. This approach will ensure that weed management works provide an effective kill of target species.			
	It is considered that 7 hectares could be covered in 1.5 days (3 days per year).			
Monitoring of revegetation/regeneration	Annual monitoring will be conducted in order to determine the success or otherwise of revegetation works and the progress of natural regeneration.	Environmental Officer	2015/16 2016/17	\$3,220.00 per annum
areas	Permanent monitoring plots will be established within the Biodiversity Offset Area during this first year of monitoring.		2017/18	
	Includes 8 hours field work for two ecologists and reporting.			

**Table 4.4 – Offset Management Program: Contingency Costs** 

Activity	Description	Responsibility	Timeframe	Estimated Budget
Adaptive management costs	Allowance for further land management works such as weed management, feral fauna control, supplementary direct seeding or tube stock propagation and planting if required.	Operations Manager	2016/17 2017/18	\$3,000.00 \$2,000.00
Total contingency costs	Allowance of 10% contingency to allow for price increases etc.	Operations Manager	Life of Project	\$9,369.00

# **5.0 Offset Monitoring Program**

The Biodiversity Offset Area will be subject to ongoing monitoring and maintenance actions to ensure that the area progresses towards meeting the objectives and targets set out in **Section 3.0** in a timely manner. The monitoring program will monitor the success of the management actions, in addition to compliance with the approval conditions, against performance indicators described in **Section 3.3**.

Monitoring events will identify any corrective actions required or whether assistance is required to achieve targets. Monitoring events will target issues such as progression of regenerating native vegetation and the need for targeted weeding programs.

Monitoring requirements for the Biodiversity Offset Area are detailed in **Table 5.1**.

## **5.1** Monitoring Schedule

The following monitoring program has been developed to integrate with existing commitments as detailed in the Lynwood Quarry Rehabilitation and Landscape Management Plan (Umwelt 2011b).

Monitoring results will be assessed and utilised in the continual improvement of revegetation techniques and management actions, and will be documented as part of the annual reporting.

Lynwood Quarry BGWMP Offset Monitoring Program

**Table 5.1 – Monitoring Program** 

Focus	Monitoring	Frequency
Weeds	The Biodiversity Offset Area will be subject to six monthly weed assessments by the Environmental Officer. Outbreaks of weeds, in particular noxious weeds as defined by the <i>Noxious Weeds Act 1993</i> , will be controlled using suitable control measures such as spraying, slashing or manual removal. Where appropriate, the local weeds authority and Goulburn-Mulwaree Council will be consulted regarding weed control measures.	6 monthly from establishment of Biodiversity Offset Area.
Feral animals	Feral fauna species will be visually monitored during the Environmental Officer's six monthly inspections and during fauna surveys undertaken once every three years. Measures to control feral species will be implemented as required and in consultation with the Rural Lands Protection Board, where necessary.	Opportunistic and during scheduled 6 monthly and 3 yearly monitoring.
Retained vegetation	The condition of retained vegetation is currently monitored on a three yearly basis by a suitably qualified and experienced ecologist to identify any change in habitat quality (either deterioration or improvement). Permanent plots are located within the northern Habitat Management Area, on Joarimin Creek, and in the Cultural Heritage Management Zone.	3 yearly.
	The permanent 400 m² vegetation plot in the Cultural Heritage Management Zone within the Biodiversity Offset Area will form part of the Offset Monitoring requirements.	
	The following will be recorded on a standard recording sheet:	
	general health of vegetation;	
	evidence of natural regeneration;	
	occurrence and abundance of weed species;	
	signs of disturbance, either by stock or humans;	
	evidence of feral animals; and	
	<ul> <li>any observable impacts of the operations, such as the effectiveness of sediment and erosion control structures.</li> </ul>	
	At each vegetation plot, species diversity and structural composition of the vegetation will be recorded. This will allow a comparison of flora species and abundance over time.	
	Photo monitoring will also be taken from established photo monitoring points at each monitoring site.	
	Fauna will also be monitored at these sites. Details of fauna surveys are included in the Lynwood Quarry Rehabilitation and Landscape Management Plan (Umwelt 2011b).	

Lynwood Quarry BGWMP Offset Monitoring Program

Table 5.1 – Monitoring Program (cont.)

Focus	Monitoring	Frequency
Revegetation areas	Following revegetation works, monitoring will be undertaken to assess the progress of the revegetation program with the aim of monitoring plant health and the need for implementation of management works or replacement planting or seeding.	Three monthly for first three years following completion of rehabilitation works.
	The Biodiversity Offset Area will be included in the existing monitoring schedule for revegetation areas. Specifically, the monitoring inspections will assess:	Annually thereafter.
	<ul> <li>the extent of the vegetative cover and species diversity, and any requirement for additional revegetation works to be undertaken;</li> </ul>	
	the general health of the vegetation;	
	any occurrences of weed species in the revegetation area and any requirements for weed control activities;	
	feral animals and the need for control;	
	erosion and the need for repair of eroded areas;	
	fire management;	
	any signs of disturbance, either by animals or humans; and	
	• the success of any management programs implemented following previous monitoring inspections. In addition to annual monitoring, the Environmental Officer will inspect the Biodiversity Offset Area revegetated areas every three months for the first three years after the completion of rehabilitation works. This inspection will include:	
	the general health of the vegetation and the need for fertilisation;	
	the growth of the vegetation and the need to replace any dead plants;	
	any erosion and the need for sediment and erosion controls to be implemented;	
	any occurrences of weed species in the revegetation area and any requirements for weed control activities; and	
	signs of disturbance and the need to access controls.	
Box gum woodland	benchmark sites for a period of 5 years with the monitoring frequency to be reassessed after that time.	Annually for years 0-5 following establishment of Biodiversity
	This monitoring will assess the condition and recovery of box gum woodland at the site and provide data to drive the adaptive management of these areas to aid recovery.	Offset Area. Biannually for years 5-11 (or for
	To allow for comparison between monitoring events, permanent plots and photographic monitoring points will be established. The purpose of the permanent monitoring plots will be to target natural regeneration and determine ground layer vegetation changes. Success of planting and other management actions will be monitored by estimation of growth and survival rates across a representative sample of the relevant areas.	6 years following successful implementation of rehabilitation).

Almost Certain (C)

Extreme (E)

Extreme (E)

## 5.2 Risks to the Implementation of the BGWMP

Medium (M)

A risk based approach to the implementation of this BGWMP has been considered such that risks to the establishment and management of the Biodiversity Offset Area are identified and a strategy developed to avoid or minimise the potential for them to occur. **Table 5.2** summarises the risks identified and sections of this BGWMP where they are discussed.

CONSEQUENCE (C) Moderate (D) Significant (S) Insignificant (F) Minor (I) Major (J) Negligible (N) Remote (R) Negligible (N) Very Low (L) Low (W) Medium (M) Unlikely (U) Negligible (N) Very Low (L) Low (W) Medium (M) High (H) Possible (P) Very Low (L) Low (W) Medium (M) High (H) Very High (V) Extreme (E) Likely (L) Low (W) Medium (M) Very High (V High (H)

Very High (V)

High (H)

Table 5.2 - Risk Assessment for Implementation of BGWMP

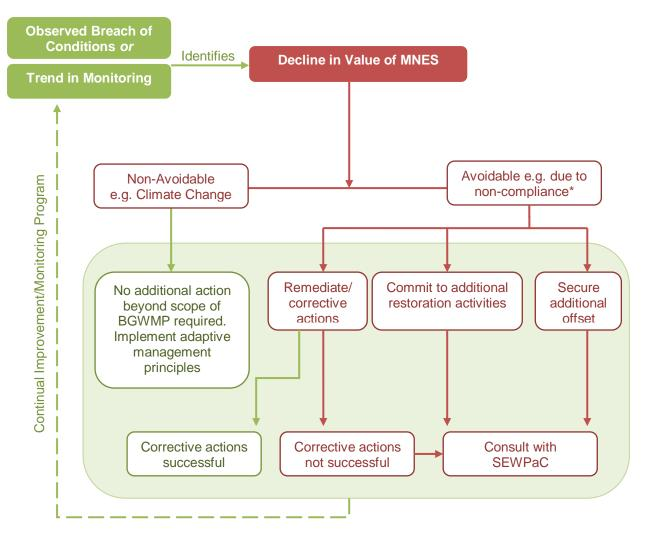
Risk	L	С	Rating	Addressed?
Inadequate resourcing to implement the management strategy	Р	J	Н	Section 4.4
Inadequate resourcing to meet the monitoring and reporting requirements	Р	J	Н	Section 4.4
Weed infestation within Biodiversity Offset Area leading to degradation of biodiversity values	Р	D	М	Section 4 and 5
Pest and feral fauna species within Biodiversity Offset Area leading to degradation of biodiversity values	Р	D	М	Section 4 and 5
Failure to meet revegetation targets within Biodiversity Offset Area	Р	D	М	Section 4.3 and 5.3
Unauthorised/uncontrolled access to Biodiversity Offset Area leading to damage	L	D	Н	Section 4.4
Biomass management impacting on offset values (e.g. grazing, stocking rates etc)	Р	I	W	Section 4.4

#### 5.3 Corrective Actions

As identified in the preceding section, there are a range of uncertainties associated with implementation of the BGWMP. In order to ensure delivery of the stated outcomes, and compliance with the approval conditions, a range of further actions are to be undertaken in the event it becomes apparent that performance indicators are not being met. Examples where this may occur include:

- habitat improvement targets are not achieved;
- habitat values as determined by regular monitoring and reporting identifies a declining trend; and
- populations of MNES decline.

The results of monitoring will feed into the adaptive management process (**Section 4.3**). The Environmental Officer will utilise the results of the monitoring activities to identify any corrective actions required to meet the objectives and targets specified in **Section 3.0**. An example of this is shown in **Figure 5.1** below.



<sup>\*</sup> note: non-compliance with any conditions of approval must be reported to SEWPaC within 2 business days of becoming aware of the issue (EPBC Approval Condition no. 8).

Figure 5.1 – Identifying the Need for Corrective Actions

The following indicative triggers and corrective actions have been identified however would be subject to review based on the adaptive management process.

## Table 5.3 – Corrective Action Measures<sup>8</sup>

Issue Identified by Monitoring	Potential Corrective Actions
Species Composition/Weed	Infestation
No regeneration of plants, or indicator species missing	<ul> <li>fence site and exclude grazing</li> <li>use fire or smoke-water to stimulate germination</li> <li>control exotic weeds to reduce competition</li> </ul>
Low species diversity	<ul> <li>plant seedlings grown from quality seed</li> <li>revegetate with high diversity patches</li> </ul>
Exotic annual grasses dominate	<ul> <li>herbicide control of grasses</li> <li>strategic burning</li> <li>strategic grazing</li> <li>nutrient removal by harvesting, scalping or carbohydrate addition</li> <li>revegetate with native perennial grasses</li> <li>'no kill' cropping</li> <li>dense tree revegetation to shade out weeds, followed by thinning</li> </ul>
Exotic broadleaf weeds abundant or dominant	<ul> <li>use broadleaf herbicides</li> <li>hand weed or chip</li> <li>use bush regeneration principles to manage</li> </ul>
Patches of perennial grass weeds occurring	<ul> <li>spot spray or dig out small clumps</li> <li>crash graze periodically</li> <li>manage grazing to stimulate native pasture</li> <li>spring burn</li> <li>monitor and maintain control</li> </ul>
Patches of annual grass weeds	<ul> <li>crash graze or burn patches in spring to stop seed set of annual grasses</li> <li>light grazing in autumn and winter to maintain native grass vigour</li> <li>apply carbohydrate and sow <i>Themeda</i></li> <li>monitor and maintain control</li> </ul>
Structure and Habitat	
Dense tree or shrub regeneration	<ul> <li>assess whether thinning is necessary</li> <li>leave if patches are small and plants are native</li> <li>thin with fire</li> <li>thin manually</li> </ul>
Low habitat value for wildlife	<ul> <li>add logs or branches</li> <li>increase the number of vegetation layers in the patch</li> <li>place nesting boxes for target species</li> <li>control feral predators</li> </ul>

 $<sup>^{8}</sup>$  Rawlings, K., Freudenberger, D. and Carr, D. (2010) A guide to managing box gum grassy woodlands, Department of the Environment, Water, Heritage and the Arts, Canberra (2010).

# Table 5.3 – Corrective Action Measures<sup>9</sup> (cont.)

Potential Corrective Actions					
Damage from Pest Species, Livestock etc					
<ul> <li>fence to exclude domestic, feral and native animals as necessary</li> <li>change grazing regimes</li> <li>control feral species</li> </ul>					
<ul><li>control feral species</li><li>reduce total grazing pressure to maintain groundcover</li></ul>					
<ul> <li>control feral species at a landscape scale</li> <li>remove exotic berry bushes providing habitat (hawthorn, pyracantha, cotoneaster, etc.)</li> </ul>					
<ul> <li>prevent stock camping beneath trees</li> <li>scalp soil beneath tree canopy to remove nutrients; sow with natives such as red grass or poa</li> <li>fence to prevent bark browsing</li> <li>increase patch size through revegetation</li> <li>re-vegetate with dense shrubs to increase diversity and insectivorous birds</li> <li>do not fertilise and prevent fertiliser drift</li> <li>avoid using defoliants near woodlands when windy</li> </ul>					

Note: Refer to Rawlings et al, 2010 for appropriate application of controls.

-

<sup>&</sup>lt;sup>9</sup> Rawlings, K., Freudenberger, D. and Carr, D. (2010) *A guide to managing box gum grassy woodlands*, Department of the Environment, Water, Heritage and the Arts, Canberra (2010).

# 6.0 Reporting Requirements

## 6.1 Record Keeping

As per EPBC Approval Condition no. 7, Holcim Australia will maintain accurate records substantiating all activities associated with or relevant to the conditions of approval, including measures taken to implement the Biodiversity Offset Area and the BGWMP.

These records may be subject to audit by SEWPaC or an independent auditor, as described in **Section 6.3**.

## 6.2 Annual Report

Within three months of every 12 month anniversary of the commencement of the action, Holcim Australia will publish an annual report on its website. Documentary evidence providing proof of date of publication must also be provided to SEWPaC at the time of publishing (EPBC Approval Condition no. 8).

The annual report will contain the following information:

- compliance with each of the conditions of approval;
- description of implementation of the BGWMP as specified in the conditions of approval;
- rehabilitation and management activities undertaken within the reporting period, including estimated costs;
- results of monitoring events for the reporting period; and
- required amendments to the management or monitoring processes as identified by the adaptive management mechanism.

Utilising the adaptive management mechanism outlined in **Section 4.3**, the results of monitoring and management works undertaken will be utilised to inform updates to the management controls to be undertaken in the Biodiversity Offset Area.

Annual reporting and monitoring will continue for six years after the successful implementation of rehabilitation, i.e. all the targets in **Section 3.2** are met consistently for 6 consecutive years. Reporting thereafter will be in accordance with the commitments identified in **Section 8.0**.

## 6.3 Independent Audit

If directed by the Minister, Holcim Australia must ensure that an independent audit of compliance with the conditions of approval is conducted, and a report submitted to the Minister. The auditor must be approved by the Minister prior to the commencement of the audit (EPBC Approval Condition no. 9).

# 7.0 Review of Management Plan

This BGWMP will be reviewed internally every 3 years. The BGWMP may be updated in between this period if:

- · updated management techniques are identified; or
- the adaptive management framework identifies that current management methods are not effective and require amendment.

Amendments to the BGWMP in response to adaptive management and continual improvement requirements that are not inconsistent with the conditions of approval (EPBC 2012/6560) do not need to be submitted to SEWPaC for approval. Notwithstanding this, if Holcim Australia wish to undertake any activities other than in accordance with the BGWMP as specified in the conditions of approval, a revised version of the BGWMP must be submitted to SEWPaC for the Minister's written approval (EPBC Approval Condition no. 10).

The Minister may also request specific revisions be made to the BGWMP if they believe that it is necessary or convenient for the better protection of the listed ecological community. This revised BGWMP must be submitted to SEWPaC for the Minister's written approval (EPBC Approval Condition no. 11).

# 8.0 Summary of Commitments

The following Table 8.1 summarises the commitments made in this BGWMP.

Table 8.1 - Summary of Commitments

Action	Commitment
Publically publish the BGWMP	This BGWMP will be published on Holcim Australia's website within one month of approval by SEWPaC (unless agreed otherwise by the Minister).
Long term conservation of the Biodiversity Offset Area	Establishment of a conservation agreement under Section 69 the NSW National Parks and Wildlife Act 1974 which would then be listed on the title of the land to ensure it is transferred with any future land sale. Evidence that the conservation agreement application form has been lodged with OEH must be provided to SEWPaC prior to commencement of action.
Direct land offset of 27.2 hectares of box gum woodland	Set aside and fence Biodiversity Offset Area and commence management activities in first year of offset establishment.
Rehabilitation of 22 hectares of native	Focus on re-establishment of a canopy and removal of weed species with a secondary objective of enhancing understorey diversity.
pasture to box gum woodland	Commence rehabilitation works including reseeding/tube stock planting, and active weed management in first year of offset establishment.
Direct actions to benefit land offsets	Undertake regeneration activities, management and monitoring as per the Offset Management Program in <b>Section 4.4</b> .
Enhancement of connectivity between patches of EPBC box gum woodland through management of non-EPBC vegetation	Re-establish continuous canopy connectivity between the eastern and western ends of the Biodiversity Offset Area through habitat management and rehabilitation activities.
Monitoring of Biodiversity Offset Area	0-5 years after establishment. Annual monitoring and reporting to determine success of rehabilitation and general condition including weed and pest animal presence, presence of hoary sunray and other MNES.
	5-11 years (or for 6 years following successful implementation of rehabilitation). Biennial monitoring of condition and performance of rehabilitation.
	12 years+. Monitoring and reporting as per the Rehabilitation and Landscape Management Plan (Umwelt 2011b).
Adaptive management	Implement an adaptive management element into ongoing management of Biodiversity Offset Area.
Annual Reporting	Annual report published on website, and evidence of proof of publication to SEWPaC within 3 months of the anniversary of commencement of the action.
Reporting non- compliances	All non-compliances with the conditions of approval must be reported to SEWPaC within 2 business days.
Record keeping	Holcim Australia will maintain records of all activities undertaken in relation to the Biodiversity Offset Area and BGWMP.
Independent audit	If requested by the Minister, Holcim Australia must ensure that an independent audit of compliance with the conditions of approval is conducted.
Update of BGWMP	Every three years or as required based on adaptive management program.  For any activity not consistent with the conditions of approval, a revised BGWMP must be provided to SEWPaC for review and approval.
Resourcing	Holcim Australia to commit to provide funding for ongoing resources to ensure compliance with BGWMP.

## 9.0 References

Australian Government 2006a. Species List for the EPBC Act Policy Statement - White Box – Yellow Box – Blakely's Red Gum Grassy Woodlands and Derived Native Grasslands, Department of the Environment and Heritage, Canberra (May 2006).

- Australian Government 2006b. White Box Yellow Box Blakely's Red Gum Grassy Woodlands and Derived Native Grasslands Listing Advice, Department of the Environment and Heritage, Canberra (2006).
- Australian Government 2012. A Guide to Undertaking Strategic Assessments: Environment Protection and Biodiversity Conservation Act 1999, Department of Sustainability, Environment, Water, Population and Communities (November 2012).
- Department of Environment, Climate Change and Water NSW 2011. National Recovery Plan for White Box Yellow Box Blakely's Red Gum Grassy Woodland and Derived Native Grassland, Department of Environment, Climate Change and Water NSW, Sydney (May 2011).
- Department of Sustainability, Environment, Water, Population and Communities 2012. Environment Protection and Biodiversity Conservation Act 1999 Environmental Offsets Policy, (October 2012).
- Rawlings, K., Freudenberger, D. and Carr, D. 2010. *A guide to managing box gum grassy woodlands*, Department of the Environment, Water, Heritage and the Arts, Canberra.
- Umwelt (Australia) Pty Limited 2011a. Caring for Country Lynwood Quarry, Marulan Aboriginal Heritage Management Plan Revision 2, Report prepared for Holcim (Australia) Pty Limited.
- Umwelt (Australia) Pty Limited 2011b. *Lynwood Quarry Rehabilitation and Landscape Management Plan Revision 2*, Report prepared for Holcim (Australia) Pty Limited.



EPBC Ref: 2012/6560

Mr Stephen Mossie General Manager – NSW & ACT Aggregates Holcim (Australia) Pty Ltd PO Box 5697 WEST CHATSWOOD NSW 1515

Dear Mr Mossie

Decision on Approval Lynwood Quarry, NSW (EPBC 2012/6560)

I am writing to you in relation to a proposal to expand and operate an existing quarry pit and construct internal haul roads and rail spur and loading facility located approximately 1km west of the township of Marulan NSW.

I have considered the proposal in accordance with Part 9 of the *Environment Protection and Biodiversity Conservation Act 1999* (EPBC Act) and have decided to grant an approval to Holcim (Australia) Pty Ltd. The details of my decision are attached. The proposal must be undertaken in accordance with the conditions specified in the approval.

I would appreciate your assistance by informing me when you provide the information specified in the conditions and who will be the contact person responsible for the administration of the approval decision.

You should also note that this EPBC Act approval does not affect obligations to comply with any other laws of the Commonwealth, state or territory that are applicable to the action. Neither does this approval confer any right, title or interest that may be required to access land or waters to take the action.

The department has an active audit program for proposals that have been referred or approved under the EPBC Act. The audit program aims to ensure that proposals are implemented as planned and that there is a high degree of compliance with any associated conditions. Please note that your project may be selected for audit by the department at any time and all related records and documents may be subject to scrutiny. Information about the department's compliance monitoring and auditing program is enclosed.

The department has recently published an *Environmental Impact Assessment Client Service Charter* (the Charter) which outlines the department's commitments when undertaking environmental impact assessments under the EPBC Act. A copy of the Charter can be found at: <a href="http://www.environment.gov.au/epbc/publications/index.html">http://www.environment.gov.au/epbc/publications/index.html</a>.

If you have any questions about this decision, please contact the project manager, Pat Guinane, by email to Patrick.Guinane@environment.gov.au, or telephone (02) 6275 9010 and quote the EPBC reference number shown at the beginning of this letter.

Yours sincerely

James Tregurtha
Assistant Secretary

South-Eastern Australia Environment Assessments

13 September 2013

## Approval

## Lynwood Quarry, Marulan NSW (EPBC 2012/6560)

This decision is made under sections 130(1) and 133 of the Environment Protection and Biodiversity Conservation Act 1999.

## Proposed action

person to whom the approval is granted	Holcim (Australia) Pty Ltd
proponent's ACN	099 732 297
proposed action	To establish and operate a quarry pit, construct internal haul roads,

and a rail spur and loading facility at Marulan, NSW (see EPBC Act

# **DECISION** to approve:

## Approval decision

Controlling Provision	Decision	
Listed threatened species and communities (sections 18 & 18A)	Approve	
Listed migratory species (sections 20 & 20A)	Approve	

#### conditions of approval

This approval is subject to the conditions specified below.

referral 2012/6560).

## expiry date of approval

This approval has effect until 1 January 2038

#### **Decision-maker**

## name and position

James Tregurtha **Assistant Secretary** South-Eastern Australia Environment Assessments

Signature

date of decision

13 September 2013

## **Proposed Conditions of Approval:**

- The person taking the action must not clear more than 7.9 hectares of the ecological community White Box-Yellow Box-Blakely's Red Gum Grassy Woodland and Derived Native Grassland.
- To assist in mitigating the impacts of the proposal on White Box-Yellow Box-Blakely's Red Gum Grassy Woodland and Derived Native Grassland (box gum woodland), the person taking the action must prepare and submit a Box Gum Woodland Management Plan (BGWMP) for Minister's written approval prior to commencement of the action. The BGWMP must include;
  - a. Management actions designed to improve the ecological quality of box gum woodland on the project area (refer to Map at Schedule 1) and proposed biodiversity offset area and protect it from degradation for the duration of the action's impact on box gum woodland.
  - b. Regeneration and revegetation strategies for box gum woodland on the project area and the proposed biodiversity offset area (refer to Map at Schedule 1) to improve the ecological quality of these areas of box gum woodland.
  - c. An ecological monitoring program to monitor the success of the management actions in the BGWMP and define measurable targets of management actions, performance indicators, and an adaptive management framework for the duration of the action's impact on box gum woodland.
  - d. Management of the offset site as above from commencement of the action.

The action must not commence until the BGWMP is approved by the <u>Minister</u>. The approved BGWMP must be implemented.

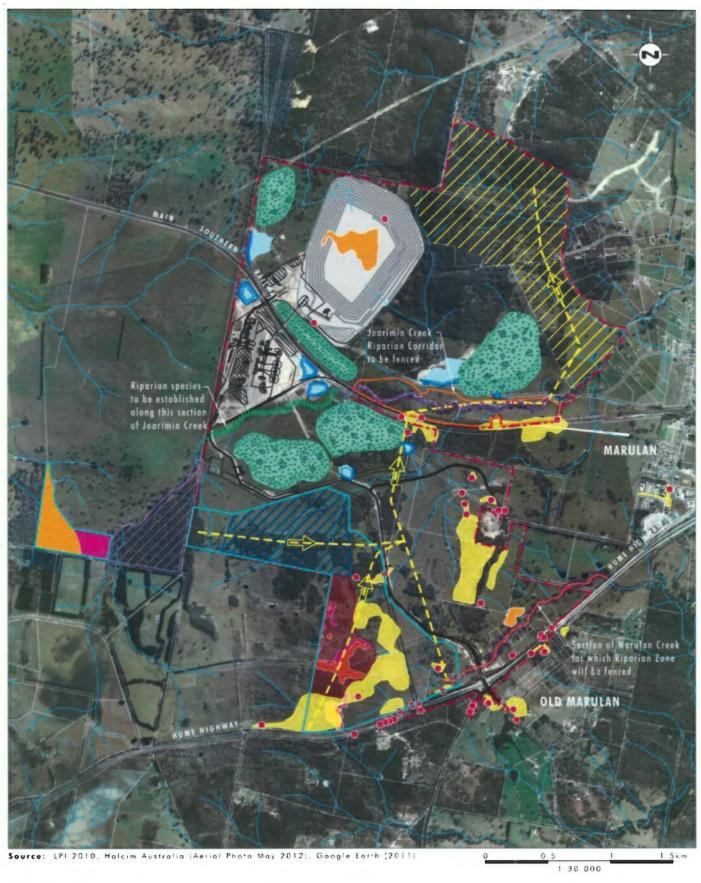
- 3. To compensate for the loss of 7.9 hectares of box gum woodland the person taking the action must secure the lands identified as the 'Proposed Biodiversity Offset Area' in the Map at Schedule 1 of this notice as a biodiversity offset and protect the lands for the duration of the action's impact through a conservation agreement under section 69 of the NSW National Parks and Wildlife Act 1974. The conservation agreement must state; 'This agreement must not be terminated without the written consent of 'The Minister Administering the Commonwealth Environment Protection and Biodiversity Conservation Act 1999'.
- 4. Prior to the <u>commencement</u> of the action the person taking the action must provide evidence to the <u>Department</u> of;
  - a. Their ownership of the offset lands described in Condition 3 along with <u>offset</u> <u>attributes</u>, <u>shapefiles</u> and textual descriptions and maps to clearly define the location and boundaries of the offset sites.
  - Lodgement of the section 69 conservation agreement application form with the NSW Office of Environment & Heritage.
- 5. If the person taking the action is unable to comply with Conditions 3 and 4 above they must propose an alternative offset strategy for box gum woodland that meets the current <u>Commonwealth EPBC Act Environmental Offsets Policy</u>. The proposed action must not commence until the alternative proposed offset has been approved in writing by the <u>Minister</u>.

- 6. Within 30 days after the <u>commencement</u> of the action, the person taking the action must advise the <u>Department</u> in writing of the actual date of <u>commencement</u>.
- 7. The person taking the action must maintain accurate records substantiating all activities associated with or relevant to these conditions of approval, including measures taken to implement the offset and BGWMP, and make them available upon request to the <u>Department</u>. Such records may be subject to audit by the <u>Department</u> or an independent auditor in accordance with section 458 of the EPBC Act, or used to verify compliance with the conditions of approval. Summaries of audits will be posted on the <u>Department's</u> website. The results of audits may also be publicised through the general media.
- 8. Within three months of every 12 month anniversary of the <u>commencement</u> of the action, the person taking the action must publish a report on their website addressing compliance with each of the conditions of this approval, including implementation of the BGWMP as specified in the conditions. Documentary evidence providing proof of the date of publication must be provided to the <u>Department</u> at the same time as the compliance report is published. Non-compliance with any of the conditions of this approval must be reported to the <u>Department</u> within 2 business days of becoming aware of the non-compliance.
- 9. Upon the direction of the <u>Minister</u>, the person taking the action must ensure that an independent audit of compliance with the conditions of approval is conducted and a report submitted to the <u>Minister</u>. The independent auditor must be approved by the <u>Minister</u> prior to the commencement of the audit. Audit criteria must be agreed to by the <u>Minister</u> and the audit report must address the criteria to the satisfaction of the Minister.
- 10. If the person taking the action wishes to carry out any activity otherwise than in accordance with the Plan as specified in the conditions, the person taking the action must submit to the Department for the <u>Minister's</u> written approval a revised version of that Plan. The varied activity shall not commence until the <u>Minister</u> has approved the varied Plan in writing. The <u>Minister</u> will not approve a varied Plan unless the revised Plan would result in an equivalent or improved environmental outcome over time. If the <u>Minister</u> approves the revised Plan, that Plan must be implemented in place of the Plan originally approved.
- 11. If the <u>Minister</u> believes that it is necessary or convenient for the better protection of listed threatened species and ecological communities to do so, the <u>Minister</u> may request that the person taking the action make specified revisions to the Plan specified in the conditions and submit the revised Plan for the <u>Minister's</u> written approval. The person taking the action must comply with any such request. The revised approved Plan must be implemented. Unless the <u>Minister</u> has approved the revised Plan then the person taking the action must continue to implement the Plan originally approved.
- 12. If, at any time after 5 years from the date of this approval, the person taking the action has not substantially commenced the action, then the person taking the action must not substantially commence the action without the written agreement of the <u>Minister</u>.
- 13. Unless otherwise agreed to in writing by the <u>Minister</u>, the person taking the action must publish the Plan and Program referred to in these conditions of approval on their website. The Plan and Program must be published on the website within 1 month of being approved.

### **Definitions**

- a) <u>Department</u>, the Australian Government Department administering the *Environment Protection* and *Biodiversity Conservation Act 1999*.
- b) <u>Minister</u>, the Minister administering the *Environment Protection and Biodiversity Conservation Act 1999* and includes a delegate of the Minister.
- c) <u>Commencement</u>, means the earthworks, vegetation removal or construction of any infrastructure, excluding fences and signage, associated with the proposed action.
- d) Offset attributes, mean an '.xls' file capturing relevant attributes of the Offset Area, including the EPBC reference ID number, the physical address of the offset site, coordinates of the boundary points in decimal degrees, the EPBC protected matters that the offset compensates for, any additional EPBC protected matters that are benefiting from the offset, and the size of the offset in hectares.
- e) <u>Shapefiles</u>, means an ESRI Shapefile containing '.shp', '.shx' and '.dbf' files and other files capturing attributes of the Offset Area, including the shape, EPBC reference ID number and EPBC protected matters present at the relevant site. Attributes should also be captured in '.xls' format.

## Schedule 1




#### Legend

- --- Project Area
  - Existing Approved Habitat Management Area
- /// Existing Approved Core Riparion Corridor
- Existing Approved Cultural Heritage Management Zone
  Stepping-Stone Corridor
- Box Gum Woodland (CEEC)
- Box Gum Woodland Derived Native Grassland (CEEC)
- Hoary Sunray Hebitat
- Location of Honry Sunray
- Proposed Biodiversity Offset Area
- Proposed Box Gum Woodland CEEC Regeneration
- Proposed Habitat Management Area
  - Drainage

FIGURE 3.2

**Proposed Biodiversity Offset Area** and Habitat Management Features





## Appendix 2: Lynwood Quarry, Marulan NSW EPBC Approval 2012/6560



#### **Approval**

## Lynwood Quarry, Marulan NSW (EPBC 2012/6560)

This decision is made under sections 130(1) and 133 of the *Environment Protection and Biodiversity Conservation Act* 1999.

### **Proposed action**

person to whom the approval is granted	Holcim (Australia) Pty Ltd
proponent's ACN	099 732 297
proposed action	To establish and operate a quarry pit, construct internal haul roads, and a rail spur and loading facility at Marulan, NSW (see EPBC Act referral 2012/6560).

#### **DECISION** to approve:

## **Approval decision**

Controlling Provision	Decision	
Listed threatened species and communities (sections 18 & 18A)	Approve	
Listed migratory species (sections 20 & 20A)	Approve	

#### conditions of approval

This approval is subject to the conditions specified below.

#### expiry date of approval

This approval has effect until 1 January 2038

_			-					
п	ec	ic	io	n_	m	2	$\mathbf{L}$	. 10
u	EL	13	ıu	-	111	а	ηt	1

#### name and position

James Tregurtha Assistant Secretary

South-Eastern Australia Environment Assessments

**Signature** 

date of decision f3 September 2013

#### **Proposed Conditions of Approval:**

- 1. The person taking the action must not clear more than 7.9 hectares of the ecological community White Box-Yellow Box-Blakely's Red Gum Grassy Woodland and Derived Native Grassland.
- 2. To assist in mitigating the impacts of the proposal on White Box-Yellow Box-Blakely's Red Gum Grassy Woodland and Derived Native Grassland (box gum woodland), the person taking the action must prepare and submit a Box Gum Woodland Management Plan (BGWMP) for Minister's written approval prior to commencement of the action. The BGWMP must include:
  - a. Management actions designed to improve the ecological quality of box gum woodland on the project area (refer to Map at Schedule 1) and proposed biodiversity offset area and protect it from degradation for the duration of the action's impact on box gum woodland.
  - b. Regeneration and revegetation strategies for box gum woodland on the project area and the proposed biodiversity offset area (refer to Map at Schedule 1) to improve the ecological quality of these areas of box gum woodland.
  - c. An ecological monitoring program to monitor the success of the management actions in the BGWMP and define measurable targets of management actions, performance indicators, and an adaptive management framework for the duration of the action's impact on box gum woodland.
  - d. Management of the offset site as above from

commencement of the action. The action must not commence

- until the BGWMP is approved by the Minister. The approved BGWMP must be implemented.
- 3. To compensate for the loss of 7.9 hectares of box gum woodland the person taking the action must secure the lands identified as the 'Proposed Biodiversity Offset Area' in the Map at Schedule 1 of this notice as a biodiversity offset and protect the lands for the duration of the action's impact through a conservation agreement under section 69 of the NSW National Parks and Wildlife Act 1974. The conservation agreement must state; 'This agreement must not be terminated without the written consent of 'The Minister Administering the Commonwealth Environment Protection and Biodiversity Conservation Act 1999'.
- 4. Prior to the <u>commencement</u> of the action the person taking the action must provide evidence to the Department of;

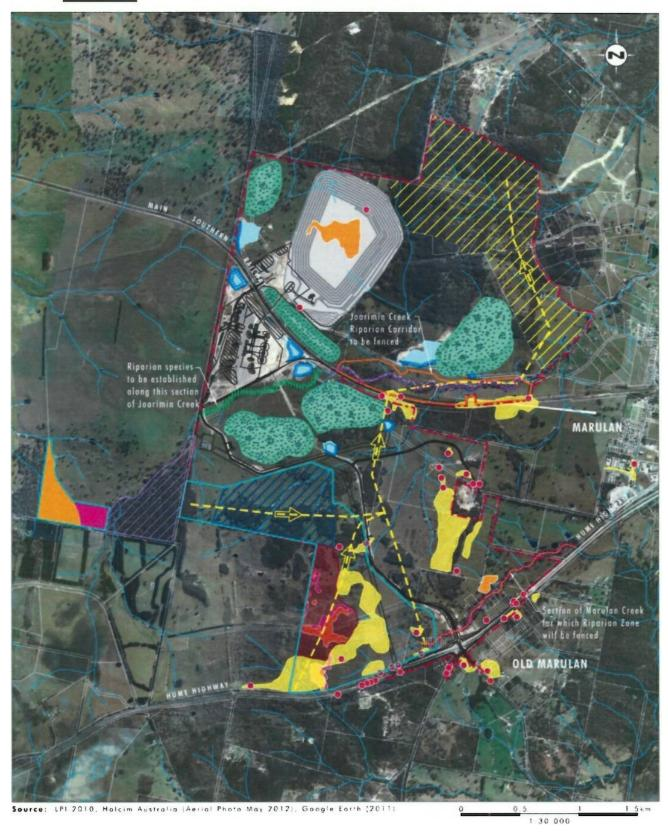
- a. Their ownership of the offset lands described in Condition 3 along with offset attributes, <u>shapefiles</u> and textual descriptions and maps to clearly define the location and boundaries of the offset sites.
- b. Lodgement of the section 69 conservation agreement application form with the NSW Office of Environment & Heritage.
- 5. If the person taking the action is unable to comply with Conditions 3 and 4 above they must propose an alternative offset strategy for box gum woodland that meets the current <u>Commonwealth EPBC Act Environmental Offsets Policy</u>. The proposed action must not commence until the alternative proposed offset has been approved in writing by the Minister.
- Within 30 days after the <u>commencement</u> of the action, the person taking the action must advise the <u>Department</u> in writing of the actualdate of commencement.
- 7. The person taking the action must maintain accurate records substantiating all activities associated with or relevant to these conditions of approval, including measures taken to implement the offset and BGWMP, and make them available upon request to the <a href="Department">Department</a>. Such records may be subject to audit by the <a href="Department">Department</a> or an independent auditor in accordance with section 458 of the EPBC Act, or used to verify compliance with the conditions of approval. Summaries of audits will be posted on the <a href="Department's website">Department's website</a>. The results of audits may also be publicised through the general media.
- 8. Within three months of every 12 month anniversary of the <u>commencement</u> of the action, the person taking the action must publish a report on their website addressing compliance with each of the conditions of this approval, including implementation of the BGWMP as specified in the conditions. Documentary evidence providing proof of the date of publication must be provided to the <u>Department</u> at the same time as the compliance report is published. Noncompliance with any of the conditions of this approval must be reported to the Department within 2 business days of becoming aware of the non-compliance.
- 9. Upon the direction of the <u>Minister</u>, the person taking the action must ensure that an independent audit of compliance with the conditions of approval is conducted and a report submitted to the <u>Minister</u>. The independent auditor must be approved by the <u>Minister</u> prior to the commencement of the audit. Audit criteria must be agreed to by the <u>Minister</u> and the audit report must address the criteria to the satisfaction of the Minister.
- 10. If the person taking the action wishes to carry out any activity otherwise than in accordance with the Plan as specified in the conditions, the person taking the action must submit to the Department for the Minister's written approval a revised version of that Plan. The varied activity shall not commence until the Minister has approved the varied Plan in writing. The Minister will not approve a varied Plan unless the revised Plan would result in an equivalent or improved environmental outcome over time. If the Minister approves the revised Plan, that Plan must be implemented in place of the Plan originally approved.

- 11. If the Minister believes that it is necessary or convenient for the better protection of listed threatened species and ecological communities to do so, the Minister may request that the person taking the action make specified revisions to the Plan specified in the conditions and submit the revised Plan for the Minister's written approval. The person taking the action must comply with any such request. The revised approved Plan must be implemented. Unless the Minister has approved the revised Plan then the person taking the action must continue to implement the Plan originally approved.
- 12. If, at any time after 5 years from the date of this approval, the person taking the action has not substantially commenced the action, t en the person taking the action must not substantially commence the action without the written agreement of the Minister.
- 13. Unless otherwise agreed to in writing by the <u>Minister</u>, the person taking the action must publish the Plan and Program referred to in these conditions of approval on their website. The Plan and Program must be published on the website within 1 month of being approved.

#### **Definitions**

- a) Department, the Australian Government Department administering the *Environment Protection and Biodiversity Conservation Act 1999.*
- b) Minister, the Minister administering the *Environment Protection and Biodiversity Conservation* 
  - Act 1999 and includes a delegate of the Minister.
- c) <u>Commencement</u>, means the earthworks, vegetation removal or construction of any infrastructure, excluding fences and signage, associated with the proposed action.
- d) Offset attributes, mean an '.xis' file capturing relevant attributes of the Offset Area, including the EPBC reference 10 number, the physical address of the offset site, coordinates of the boundary points in decimal degrees, the EPBC protected matters that the offset compensates for, any additional EPBC protected matters that are benefiting from the offset, and the size of the offset in hectares.
- e) <u>Shapefiles</u>. means an ESRI Shapefile containing '.shp', '.shx' and '.dbf' files and other files capturing attributes of the Offset Area, including the shape, EPBC reference 10 number and EPBC protected matters present at the relevant site. Attributes should also be captured in '.xis' format.

### Schedule 1





# **Appendix 3: Conservation Agreement Lodgement 2013**

#### **RETURN FORM TO:**

Conservation Partnerships Delivery, Department of Environment, Climate Change and Water, PO Box A290, Sydney South NSW 1232

1) Property and Applicant Details



# CONSERVATION PARTNERS PROGRAM APPLICATION/PROPOSAL FOR

CONSERVATION AGREEMENT (s.69A-AK, National Parks & Wildlife Act 1974)
or WILDLIFE REFUGE (s.68, National Parks & Wildlife Act 1974)

PROPERTY NA	ME Biodiversity Offset Area of Lynwood Quarry	
LANDHOLDEI	R DETAILS (Landholder can be the owner, leasee or tenant of the land)	_

FULL NAME(S)	Rachel Heath, on behalf of H	olcim Australia	a Pty Ltd	_
POSTAL ADDRESS (ES)	Level 8, 799 Pacific Highwa	ay, Chatswood	d NSW 2067	
Telephone:	(H)	E-mail:	rheath@holcim.com.au	
	(W) 02 9412 6600	FAX	02 9412 6601	
	(mob)			

I/We as landholder(s) (owners/leasees/tenants) desire to have this property assessed for either a WILDLIFE REFUGE or CONSERVATION AGREEMENT (circle your status and your preference).

Name (print) Rachel Heath	Signature Plant
Name (print)	Signature
Name (print)	Signature
Name (print)	Signature

PROPERTY DETAILS

LGA	Goulburn Mulwaree	Catchment- CMA	Hawkesbury - Nepean
Property Address	Hume Highway, Marulan; Stoney Creek Road, Marulan; and		

Property
Location

27 kilometres north of Goulburn and approximately one kilometre west of the township of Marulan.

Distance & direction from nearest landmark (e.g. 5km west of Bathurst)

Lot or Portion Number:	D.P. Number	Parish and County:	Area (Ha)	Freehold or Leasehold
(Part of) Lot 3	DP1074107	Marulan Parish, Argyle County	89.4	Freehold
(Part of) Lot 2	DP1116876	Marulan Parish, Argyle County	70	Freehold
(Part of) Lot 3	DP1107232	Billyrambija Parish, Argyle County	17.2	Freehold
(Part of) Lot 294	DP750029	Marulan Parish, Argyle County	7.8	Freehold

Carrick Road, Carrick

# 2) Habitat Description

(including restored habitat)

HABITAT TYPE See list on Page 6	AREA How much of each habitat/ landuse is there?	CONDITION: Is the area in its natural conditions or has it been altered eg grazing; level of weed invasion, cleared in the past; tree hollows, regeneration ocurring.feral animals	PLANT SPECIES What are the dominant plant species – include trees shrubs and groundlayer plants.	GRAZING Is any of the habitat fenced from stock? If so what percentage? If grazed, what type of regime (never, occasional, cell grazing)	WATER SUPPLY and NAME (if known) eg permanent, 2 dams	(If wanting a CA) – indicate habitats to be included
Woodland (Tableland Low Woodland)	44.6	Moderate quality, high abundance of tree hollows and hollow dependent fauna, as well as woodland bird habitat. Regeneration was observed in 2012 following cessation of grazing.	Tress Western scribbly gum (Eucalyplus rossi) Red stringybark (E macrothyncha), blue-leaved stringybark (E agglomerala), bundy (E gonioculay) and brille gum (E mannifers subsp. mannifera) Strubs: Black she-uak (Allocasuarina littoralis), Brachyloma daphnoidos, narrow-loaved goebung (Personia linearis), Hibberlia obtusifolia, puach heath (Lissanihe strigose) and urn heath (Mulichrus urceolaus) Understorey, nodding blue-lily (Slypandra glauca) and dominant, logether with red-anther wallaby grass (Joycea pallida).	Historically grazed, but not currently. Area to be fenced to exclude future grazing.	1 farm dam	Woodland habital for a range of common and listed birds, reptiles, amphibians in addition to terrestrial, arboreal and flying mammals.
Woodland (Tableland Grassy Box - Gum Woodland)	30.8 (18.9 EPBC Listed)	Moderate quality condition. 18.9 hectares are consistent with the EPBC listed community. Tree hollows and hollow dependent fauna present, as well as woodland bird habitat. Regeneration was observed in 2012 following cessation of grazing.	Trees: Red stringybark (Eucalyptus macrorhyncha) and Blakely's red gum (E, blakelyi) Shrubs: Peach heath (Lissanthe strigosa), urn heath (Melichrus urceolatus), nodding blue lily (Stypandra glauca). Understorey: Speargrass (Austrostipa scabra), Austrostipa densiflora, wheatgrass (Elymus scaber), kangaroo grass (Themeda australis), snow grass (Poa sieberiana) and wallaby grass (Rylidosperma racemosum).	Historically grazed, but not currently. Area to be fenced to exclude future grazing.		as above
Woodland (Riparian Gum - Box - Apple Woodland)	0.7	Poor - moderate condition, with a relatively high proportion of introduced understorey species, and blackberry infestations. Supports tree hollows and some habitat for woodland birds, in addition to foraging habitat for bats.	Trees: Yellow box (Eucalyptus melliodora) Shrubs: Black wattie (Acacia decurrens), flaky-barked tea-tree (Leptospermum trinervium) Understorey: Couch (Cynodon dactylon), three-awn wire grass (Aristida ramosa), Rylidosperma laeve. Rytidosperma racemosum, corkscrew grass (Austrostipa scabra), Cyperus laevis, Juncus sarophorus, Juncus usitatus and Gonocarpus tetragynus.	Historically grazed, but not currently. Area to be fenced to exclude future grazing.	-	as above
Derived grassland with regeneration	100	Moderate quality. Area has been altered by grazing. Significant abundance of weeds. However some regenerating eucalypts and shrubs, 22 hectares of pasture in good condition to be rehabilitated to box gum woodland.	Understorey: squirrel tail fescue (Vulpia bromoides), sorrel (Acetosella vulgaris), dead nettle (Lamium amplexicaule), fireweed (Senecio madagascariensis), cal's ear (Hypochaeris radicata), soft brome (Bromus molliformis), while clover (Trifolhum repens), spear thistle (Cirsulim vulgarei), conscrew grass (Austrostipa scabra), phalaris (Phalaris aquatica), sheep burr (Acaena novae-zeelandiae), and wallaby grasses (Rytidosperma racemosum and R. laeve).	Historically grazed, but not currently. Area to be fenced to exclude future grazing.	7 farm dams	Grassland providing habitat and foreging opportunities for a range of common and issed brots and repilles, in addition to uncommon and issed force.  Dams providing habitat for common amphabitat, order and foreging habitat for the foreging habitat
Derived grassland	8.5	Moderate quality, consistent with the EPBC Act definition of the listed critically endangered community box gum woodland, however has no canopy stratum as a result of past land uses.	Understorey: Speargrass (Austrostipa scabra), Austrostipa densiflora, wheatgrass (Elymus scaber), kangaroo grass (Themeda australis), snow grass (Poa sieberiana) and wallaby grass (Rytidosperma racemosum).	Historically grazed, but not currently. Area to be fenced to exclude future grazing.	-	as above
			9			

3) Flora, Fauna, Habitats and Cultural sites on your property

a) Previous surveys	Please list these if available, include both natural and cultural surveys	Umwelt (Australia) Pty Limited: Ecological Assessment, 2003 - 2004 Umwelt (Australia) Pty Limited: Ecological Assessment, October - December 2011 Umwelt (Australia) Pty Limited: Ecological Assessment, December 2012 Umwelt (Australia) Pty Limited: Non-Indigenous Archaeology Assessment, May 2005 Umwelt (Australia) Pty Limited: Aboriginal Archaeological Assessment, May 2005
b) Plant Species	Do you know any of the plant species found on your property?	Attach a list
c) Native animals seen on your property	Do you know the types of native animals (birds, mammals, reptiles etc.) that you have seen on the property.	Attach a list.  Write: C for commonly seen ones. U for uncommon and R for rarely seen ones If you are unsure of what they are, give an approximate indication of the type of animal.?
	Do you know of any unusual feature or animal sightings in your district?	A number of the species listed in Attachment 2 are protected under either Commonwealth or NSW threatened species legislation.
d) Wetlands/Rivers		Please show dams/lakes on property map on (p.4)
	How many are fenced (indicate completely and partially) ?	0
	How many have islands?	0
	What river frontage do you have? How many kilometres?	N/A
	Has the vegetation along the banks of the river been cleared?	N/A
e) Cultural Heritage	Briefly describe any historical or Aboriginal sites or objects and list reports.	A number of previous Aboriginal archaeological surveys and assessments undertaken within the Quarry area have identified 94 Aboriginal archaeological sites. The Biodiversity Offset Area includes an existing cultural heritage management zone, which contains upwards of 20 Aboriginal archaeological sites. The cultural heritage management zone is managed in accordance with the Lynwood Quarry Aboriginal Heritage Management Plan (Umwelt, 2011).

# 4) Regional Context and Connection with other bushland areas

Adjacent landuses surrounding property	Lynwood Quarry to the north; quarry access road to east; Hume Highway to south; rural land use including grazing surrounding site	
Distance to the nearest areas of bushland	Approximately 8km west of Bungonia State Conservation Area	
Nearest National Park/Nature Reserve/State Forest	Morton NP / Tarlo River NP / Wingello SCA / Cookbundoon NR / Wingello SF	
General Topography	Gently undulating	

# 5) Achievements and Aims of Property Management

Current Landuses . (grazing, tourism, farm forestry, conservation) Is there a residence currently or planned on the property?	The area has historically been used for grazing. The Biodiversity Offset Area is currently not being utilised and is within Holcim's holdings for the Lynwood Quarry.
Objectives Of Management (i.e., what will you hope to achieve through managing your property with conservation in mind.)	The objective of the long term management of the site is for use as a biodiversity offset under the EPBC Act. The management of the site is aimed at protecting the biodiversity in perpetuity, and improving the quality and resilience of the critically endangered box gum woodland community present. Part of the site is also to be protected to conserve its significant Aboriginal cultural heritage values.
Future Uses and Planned Habitat Restoration. Activities planned for habitat restoration. (including regeneration, planting and other activities eg woodlots, shelterbelts, fencing for regeneration, constructing or modifying dams.)	Fencing of entire site, exclusion of grazing, revegetation using direct seeding and tubestock, weed control and pest animal management.
Management issues. (fire, weeds, feral animals, works required.)	Weed density is considered to be low to moderate within the Biodiversity Offset Area. The area will be subject to six monthly weed assessments by Holcim's Environmental Officer. Outbreaks of weeds, in particular noxious weeds will be controlled using suitable control measures such as spraying, slashing or manual removal. Feral animals to be monitored during six monthly inspections.

# 7) Other

Are you involved in other programs eg Landcare, Farm Forestry etc?	N/A
Are you in touch with other organisations regarding covenants and financial assistance (eg your Catchment Management Authority), Stewardship Programs, Nature Conservation Trust, ?	N/A
How did you find out about the conservation agreements and wildlife refuges?	NSW Government
Why do you want to have your property considered for one of the above options?	The conditions of approval for use of this site as a biodiversity offset under the EPBC Act require in perpetuity protection of the site. By placing a conservation agreement on the land title, the land would have future protection under both EPBC and NSW legislative requirements. Holcim has also previously committed to the NSW government that the Aboriginal cultural heritage values of part of the site (part of the area is designated as an Aboriginal Cultural Heritage Management Zone) would be subject to protection and conservation.
Other concerns / Issues for consideration:	N/A

#### **BROAD VEGETATION TYPES**

#### 1. RAINFOREST (CLOSED FOREST)

Dense cover of non-eucalypts. Ferns, vines, buttress trunks, orchids, elkhorns and staghorns growing on trees and rocks. Coast and coastal mountains.

#### 2. WET SCLEROPHYLL FOREST

Tall eucalypts - tops usually touching. Soft-leafed shrubs with ferns. Coast and gullies

#### 3. DRY SCLEROPHYLL FOREST

Tall eucalypts, tops touching or nearly so. Hard-leafed shrubs such as banksia and bottlebrushes underneath trees. Coast, Tablelands and Blue Mountains.

#### 4. WOODLAND

Scattered trees small to medium height, with shrubs and grasses in between. Western slopes, tablelands and plains. Do not include areas where natural vegetation has been cleared and sown to pasture or cultivated, and where only isolated shade trees are left.

#### 5. MALLEE

Small eucalypts with many stems rising from a swollen base. Crowns frequently interlaced. Shrubs not continuous. Semi-arid/sandy soils.

#### 6. SHRUBLANDS

Shrubs generally less than 3 metres high. Semi-arid plains (Includes scrub)

#### 7. HEATHLAND

Coastal heathlands; small shrubs; species include Banksia, Hakea, Tea Trees, Acacias, Grevilleas.

#### 8. GRASSLANDS

Treeless. Areas dominated by native grass species. Tablelands and some western areas.

#### 9. WETLANDS

Freshwater and saltwater swamps, lagoons and wetlands. River gums, sedges, rushes.

#### 10. MANGROVES

#### 11. OTHER

Semi-natural or natural areas of rock outcrops, caves etc.

#### 12. RECONSTRUCTED OR OTHER HABITAT

Revegetated areas; woodlots; shelterbelts; dams

#### 13. MODIFIED LANDSCAPES

Native vegetation removed eg cropping, improved pastures

# 6) Maps

### Please provide us with a "Mud Map" of your property?

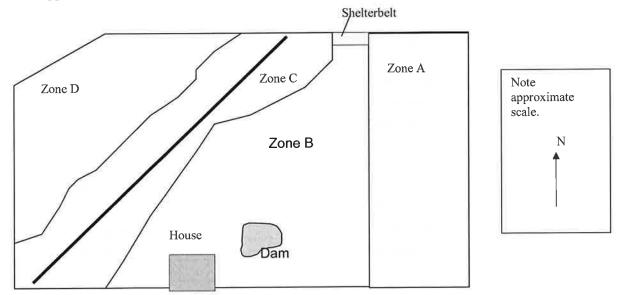
You can use a "Mud Map" or use an accurate property map to provide a map as per the example given below:

**Note:** the area may cover a range of habitats/landuses.

- VCA: You may indicate the area which you are interested in having a VCA over, but you can included other uses on the property
- Wildlife Refuge: The refuge may cover the whole or part of the property. As such a range of landuses/habitats may be included.

Provide a rough map to give an indication of the land uses on the property and the types of vegetation and habitats.

- Mark in location of house; buildings; dams; creeks.
- Mark approximate areas of different vegetation types and landuses, and label see example below



Label the Zones by referring to the habitat description in the table on Page 2:

Try and simplify the zones to include all area where the landuse or vegetation is similar.

#### **LOCATION MAP**

Attach a map showing the location of your property, and the easiest way to get to your property from the nearest town or major road so that an inspection can be undertaken. — this could be a parish map which can be obtained from Department of Lands. Please list aerial photographic run(s) and number(s) for your property if you know them.

#### **PHOTOS**

Please attach photos of wildlife habitats and other significant features on the property.

### **Attachment 1: Flora List**

Family	Scientific Name	Common Name
FILICOPSIDA (Fern	s)	
Adiantaceae	Cheilanthes sieberi subsp. sieberi	poison rock fern
MAGNOLIOPSIDA (	(Flowering Plants) - Lillidae (Monocots)	
Anthericaceae	Dichopogon fimbriatus	nodding chocolate lily
	Laxmannia gracilis	slender wire lily
Anthericaceae	Tricoryne elatior	yellow autumn-lily
Cyperaceae	Fimbristylis dichotoma	common fridge-sedge
	Lepidosperma gunnii	
	Lepidosperma urophorum	
	Schoenus apogon	fluke bogrush
Hypoxidaceae	Hypoxis hygrometrica var. hygrometrica	golden weather grass
Iridaceae	*Romulea rosea	onion grass
Juncaceae	Juncus filicaulis	
Lomandraceae	Lomandra filiformis subsp. coriacea	wattle mat-rush
	Lomandra longifolia	spiny-headed mat-rush
	Lomandra multiflora subsp. multiflora	many-flowered mat-rush
Orchidaceae	Microtis sp.	onion orchid
Phormiaceae	Dianella longifolia	blue flax-lily
	Dianella revoluta var. revoluta	blue flax-lily
	Stypandra glauca	nodding blue lily
Poaceae	*Aira caryophyllea	silvery hairgrass
	*Anthoxanthum odoratum	sweet vernal grass
	Aristida ramosa	purple wiregrass
	Austrodanthonia caespitosa	ringed wallaby grass
	Austrodanthonia monticola	wallaby grass
	Austrodanthonia racemosa var. racemosa	wallaby grass
	Austrodanthonia tenuior	wallaby grass
	Austrostipa densiflora	speargrass
	Austrostipa mollis	speargrass
	Austrostipa rudis	speargrass
	Austrostipa scabra subsp. falcata	speargrass
	*Briza maxima	quaking grass
	*Briza minor	shivery grass
	Cynodon dactylon	common couch
	Dichelachne micrantha	shorthair plumegrass
	Echinopogon caespitosus var. caespitosus	tufted hedgehog grass
	Entolasia stricta	wiry panic
	Eragrostis leptostachya	paddock lovegrass
	*Lolium perenne	perennial ryegrass

Family	Scientific Name	Common Name
	Microlaena stipoides	weeping grass
	*Nassella trichotoma	serrated tussock
	Panicum effusum	hairy panic
	Panicum simile	two-colour panic
	Poa sieberiana	snowgrass
	Themeda australis	kangaroo grass
	*Vulpia bromoides	squirrel tail fesque
MAGNOLIOPSIDA (	Flowering Plants) - Magnoliidae (Dicots)	
Apiaceae	Hydrocotyle laxiflora	stinking pennywort
Asteraceae	Cassinia aculeata	dolly bush
	Cassinia arcuata	sifton bush
	Chrysocephalum apiculatum	common everlasting
	*Cirsium vulgare	spear thistle
	*Conyza sp.	fleabane
	Cotula australis	common cotula
	Cymbonotus lawsonianus	bears-ear
	Euchiton gymnocephalus	creeping cudweed
	Euchiton involucratus	star cudweed
	* Gamochaeta purpurea	purple cudweed
	*Hypochaeris radicata	catsear
	Leucochrysum albicans subsp. albicans var. tricolor	hoary sunray
	Ozothamnus diosmifolius	white dogwood
	*Senecio madagascariensis	fireweed
	Senecio quadridentatus	cotton fireweed
	Solenogyne bellioides	
	Solenogyne dominii	
	*Sonchus oleraceus	common sowthistle
	*Tolpis barbata	yellow hawkweed
	Triptilodiscus pygmaeus	common sunray
	Vittadinia gracilis	
	Vittadinia muelleri	
	Vittadinia sp.	
Brassicaceae	*Lepidium africanum	
Campanulaceae	Wahlenbergia gracilis	sprawling bluebell
•	Wahlenbergia multicaulis	Tadgell's bluebell
	Wahlenbergia sp.	bluebell
Caryophyllaceae	*Paronychia brasiliana	Chilean whitlow wort
A = E A	*Petrorhagia nanteuilii	
	*Silene gallica	

2

Family	Scientific Name	Common Name	
	*Spergularia rubra	sandspurry	
Casuarinaceae	Allocasuarina littoralis	black sheoak	
Chenopodiaceae	Einadia nutans subsp. nutans	climbing saltbush	
Clusiaceae	Hypericum gramineum	small St John's wort	
Convolvulaceae	Dichondra repens	kidney weed	
Dilleniaceae	Hibbertia incana		
	Hibbertia obtusifolia	hoary guinea flower	
Ericaceae	Astroloma humifusum	native cranberry	
(Styphelioideae)	Brachyloma daphnoides	daphne heath	
	Lissanthe strigosa	peach heath	
	Melichrus urceolatus	urn heath	
Euphorbiaceae	Chamaesyce drummondii	caustic weed	
Fabaceae	Bossiaea prostrata		
(Faboideae)	Daviesia acicularis		
	Hardenbergia violacea	false sarsaparilla	
	Indigofera australis	Australian indigo	
	Jacksonia scoparia	dogwood	
	*Trifolium arvense	haresfoot clover	
	*Trifolium campestre	hop clover	
Fabaceae	Acacia brownii	heath wattle	
(Mimosoideae)	Acacia decurrens	black wattle	
	Acacia mearnsii	black wattle	
Gentianaceae	*Centaurium erythraea	common centaury	
	*Centaurium tenuiflorum		
	Schenkia spicata	spike centaury	
Geraniaceae	Geranium sp.		
Goodeniaceae	Goodenia hederacea subsp. hederacea	forest goodenia	
	Goodenia paniculata	branched goodenia	
Haloragaceae	Gonocarpus tetragynus		
	Haloragis heterophylla	rough raspwort	
Malvaceae	*Modiola caroliniana	red-flowered mallow	
	Calytrix tetragona	common fringe-myrtle	
	Eucalyptus prob. blakelyi	Blakely's red gum	
	Eucalyptus poss. blakelyi	Blakely's red gum	
	Eucalyptus goniocalyx	bundy	
	Eucalyptus macrorhyncha	red stringybark	
	Eucalyptus melliodora	yellow box	
	Eucalyptus poss. tereticornis	Forest red gum	
	Kunzea parvifolia	violet kunzea	
	Leptospermum sp.	slender tea-tree	

Family	Scientific Name	Common Name
Oxalidaceae	Oxalis exilis	
	Oxalis perennans	
Phyllanthaceae	Poranthera microphylla	
Plantaginaceae	*Plantago lanceolata	lamb's tongues
Polygonaceae	*Acetosella vulgaris	sheep sorrel
	*Polygonum aviculare	wireweed
Primulaceae	*Anagallis arvensis	scarlet/blue pimpernel
Rubiaceae	Opercularia diphylla	
	Pomax umbellata	
	*Richardia stellaris	
Scrophulariaceae	*Verbascum virgatum	twiggy mullein
	Veronica plebeia	trailing speedwell
Solanaceae	*Solanum nigrum	black-berry nightshade
Thymelaeaceae	Pimelea curviflora var. sericea	
	Pimelea linifolia subsp. linifolia	slender rice-flower

<sup>\*</sup> Species not indigenous to Study Area

### Attachment 2: Fauna List

C= Common U = Uncommon R = Rarely seen

Scientific Name	Common Name	Conserva	ation Status	Surve	y Period	Occurrence
		TSC Act	EPBC Act	2003/04	December 2012	
AMPHIBIANS		<u> </u>				
Myobatrachidae						
Crinia parinsignifera	eastern sign-bearing froglet			Х	Х	С
Crinia signifera	common eastern froglet			Х	X	С
Limnodynastes tasmaniensis	spotted marsh frog			Х	Х	С
Uperoleia laevigata	smooth toadlet			Х	Х	С
Hylidae						
Litoria fallax	green reed frog, dwarf tree frog			Х		U
Litoria peronii	Peron's tree frog			Х	Х	С
REPTILES					110000	1
Cheloniidae						
Chelodina longicollis	snake-necked turtle			Х	X	С
Agamidae						
Pogona barbata	eastern bearded dragon			Х		U
Scincidae						
Unidentified skink					Х	
Ctenotus taeniolatus	copper-tailed skink			Х		U
Egernia major	land mullet			Х		U
Egernia whitii	White's skink			Х		U
Lampropholis delicata	grass skink			Х		U
Lampropholis guichenoti	garden skink			Х		U
Tiliqua scincoides	eastern blue-tongued lizard			Х		U

Scientific Name	Common Name	Conserva	tion Status	Survey	Period	Occurrence
		TSC Act	EPBC Act	2003/04	December 2012	
Elapidae						
Pseudechis porphyriacus	red-bellied black snake			Х	X	С
BIRDS						
Phasianidae	4					
Coturnix pectoralis	stubble quail				X	U
Anatidae	4					
Chenonetta jubata	Australian wood duck			Х	X	С
Anas superciliosa	Pacific black duck			X	X	С
Anas gracilis	grey teal			Х	X	С
Podicipedidae	- 4					
Tachybaptus novaehollandiae	Australasian grebe			Х	X	С
Poliocephalus poliocephalus	hoary-headed grebe				X	U
Pelecanidae						
Pelecanus conspicillatus	Australian pelican				X	U
Ardeidae			40		-10	
Egretta novaehollandiae	white-faced heron			Х	X	С
Threskiornithidae		14				
Threskiornis spinicollis	straw-necked ibis			Х		U
Accipitridae		12				
Accipiter fasciatus	brown goshawk			X	X	С
Aquila audax	wedge-tailed eagle			X	X	С
Falconidae						
Falco longipennis	Australian hobby			X		U
Falco cenchroides	nankeen kestrel			Х	X	С
Charadriidae	3					
Elseyornis melanops	black-fronted dotterel				X	U
Vanellus tricolor	banded lapwing				X	U
Columbidae						

Scientific Name	Common Name	Conserva	ation Status	Surve	/ Period	Occurrence
		TSC Act	EPBC Act	2003/04	December 2012	
Phaps chalcoptera	common bronzewing			Х		U
Ocyphaps lophotes	crested pigeon			Х	X	С
Cacatuidae						
Calyptorhynchus funereus	yellow-tailed black-cockatoo			Χ		U
Cacatua roseicapilla	galah			Х		U
Cacatua tenuirostris	long-billed corella			Х		U
Psittacidae	•	7,				
Platycercus elegans	crimson rosella			Χ	X	С
Platycercus eximius	eastern rosella			Х	X	С
Psephotus haematonotus	red-rumped parrot			Х	X	С
Psephotus varius	mulga parrot			Χ		U
Cuculidae						
Chrysococcyx basalis	Horsfield's bronze-cuckoo			Χ		U
Strigidae						
Ninox novaeseelandiae	southern boobook			Χ		U
Aegothelidae						
Aegotheles cristatus	Australian owlet-nightjar			Χ		U
Halcyonidae						
Dacelo novaeguineae	laughing kookaburra			Χ		U
Climacteridae						
Corombates leucophaeus	white-throated treecreeper			Χ	X	С
Maluridae						
Malurus cyaneus	superb fairy-wren			Х	Х	С
Pardalotidae						
Pardalotus striatus	striated pardalote			Х		U
Chthonicola sagittata	speckled warbler	V		Х	Х	С
Gerygone albogularis	white-throated gerygone			X	X	С
Acanthiza pusilla	brown thornbill			Х		U

Scientific Name	Common Name	Conserva	tion Status	Surve	y Period	Occurrence
		TSC Act	EPBC Act	2003/04	December 2012	
Acanthiza reguloides	buff-rumped thornbill			Х	X	С
Acanthiza chrysorrhoa	yellow-rumped thornbill			X	X	С
Acanthiza nana	yellow thornbill			Χ		U
Acanthiza lineata	striated thornbill			X	X	С
Meliphagidae						
Anthochaera carunculata	red wattlebird			X	X	C
Anthochaera chrysoptera	little wattlebird			Х		U
Philemon corniculatus	noisy friarbird			X	X	С
Manorina melanocephala	noisy miner			X	Х	С
Lichenostomus chrysops	yellow-faced honeyeater			X		U
Lichenostomus leucotis	white-eared honeyeater			Х		U
Melithreptus brevirostris	brown-headed honeyeater			Х		U
Melithreptus lunatus	white-naped honeyeater			X		U
Acanthorhynchus tenuirostris	eastern spinebill			Х		U
Petroicidae	7					
Petroica boodang	scarlet robin	V		Х	X	C
Petroica rosea	rose robin			X		U
Neosittidae		117				
Daphoenositta chrysoptera	varied sittella	V		Х	X	С
Campephagidae						
Coracina novaehollandiae	black-faced cuckoo-shrike			Х	X	С
Lalage sueurii	white-winged triller			Х	X	С
Pachycephalidae					T	
Pachycephala pectoralis	golden whistler			X		UU
Pachycephala rufiventris	rufous whistler				X	U
Colluricincla harmonica	grey shrike-thrush			X	X	С
Artamidae			-		7	
Artamus cyanopterus	dusky woodswallow			Х	X	С

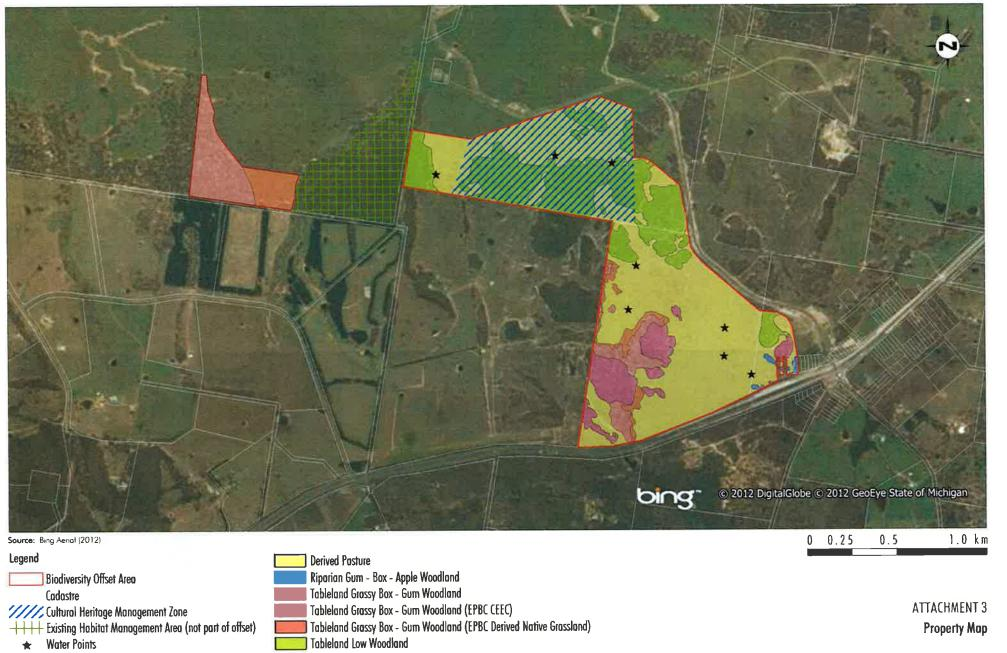
Scientific Name	Common Name	Conserva	ation Status	Surve	y Period	Occurrence
		TSC Act	EPBC Act	2003/04	December 2012	
Cracticus torquatus	grey butcherbird				X	U
Cracticus nigrogularis	pied butcherbird			Χ		U
Gymnorhina tibicen	Australian magpie			Χ	X	С
Strepera graculina	pied currawong			Х	X	С
Strepera versicolor	grey currawong			Х		U
Rhipiduridae			· · · · · · · · · · · · · · · · · · ·			
Rhipidura fuliginosa	Grey fantail			Х	X	С
Rhipidura leucophrys	willie wagtail			Х	X	С
Corvidae						
Corvus coronoides	Australian raven			Х	X	С
Monarchidae			\\			
Myiagra rubecula	leaden flycatcher			Х	X	С
Grallina cyanoleuca	magpie-lark			Х	X	С
Corcoracidae					-	
Corcorax melanorhamphos	white-winged chough			Х	X	С
Alaudidae						
Alauda arvensis*	skylark			Х		U
Motacilidae						
Anthus novaeseelandiae	Australasian pipit			X	X	С
Passeridae						
Neochmia temporalis	red-browed finch			Х		U
Hirundinidae						
Hirundo neoxena	welcome swallow			Х	Х	С
Hirundo ariel	fairy martin			Х		U
Zosteropidae						
Zosterops lateralis	silvereye			Х		U
Sturnidae						
Sturnus vulgaris*	common starling			Х	X	С

Scientific Name	Common Name	Conserva	tion Status	Surve	Occurrence	
		TSC Act	EPBC Act	2003/04	December 2012	
Acridotheres tristis*	common myna			Х	X	С
MAMMALS						
Tachyglossidae						
Tachyglossus aculeatus	short-beaked echidna			X		U
Dasyuridae						
Antechinus flavipes	yellow-footed antechinus			X		U
Antechinus stuartii	brown antechinus			X		U
Vombatidae					141	
Vombatus ursinus	common wombat			Х	X	С
Petauridae						
Petaurus breviceps	sugar glider			X	X	C
Petaurus norfolcensis	squirrel glider	V		X		U
Pseudocheiridae		11				
Pseudocheirus peregrinus	common ringtail possum			Х	X	С
Phalangeridae				90		
Trichosurus vulpecula	common brushtail possum			Х	X	С
Macropodidae			w/-	×		
Macropus giganteus	eastern grey kangaroo			Х	X	С
Macropus robustus	common wallaroo			Х	X	C
Wallabia bicolor	swamp wallaby			X	X	C
Emballonuridae						
Saccolaimus flaviventris	yellow-bellied sheathtail-bat	V			X	U
Molossidae	IV VZ					
Mormopterus norfolkensis	eastern freetail-bat	V		Х		U
Nyctinomus australis	white-striped freetail-bat				X	U
Mormopterus "Species 2"	eastern freetail-bat				X	U
Mormopterus "Species 4"	southern freetail-bat				X	U
Vespertilionidae						

Scientific Name	Common Name	Conserva	ation Status	Surve	y Period	Occurrence
		TSC Act	EPBC Act	2003/04	December 2012	
Miniopterus schreibersii oceanensis	eastern bentwing-bat	V		Х	X	С
Nyctophilus sp.	unidentified long-eared bat				X	U
Chalinolobus dwyeri	large-eared pied bat	V	V		X	U
Chalinolobus gouldii	Gould's wattled bat			Х	X	С
Chalinolobus morio	chocolate wattled bat			Х	X	С
Falsistrellus tasmaniensis	eastern false pipistrelle	V		Х		U
Scotorepens orion	eastern broad-nosed bat			Х		U
Vespadelus darlingtoni	large forest bat			Х	X	С
Vespadelus regulus	southern forest bat			Χ	X	С
Vespadelus vulturnus	little forest bat			Χ	X	С
Muridae						
Rattus rattus*	black rat			Х		U
Canidae			<u> </u>			
Canis lupus dingo*	dingo			Х		U
Vulpes vulpes*	fox			Х	Х	С
Felidae		, , , , , , , , , , , , , , , , , , ,	***			
Felis catus*	cat			Х		U
Bovidae						
Bos taurus*	cow			Х		U
Leporidae						
Oryctolagus cuniculus*	rabbit			Χ	X	С
Lepus capensis*	brown hare			Х		U

<sup>\*</sup> Species not indigenous to Study Area





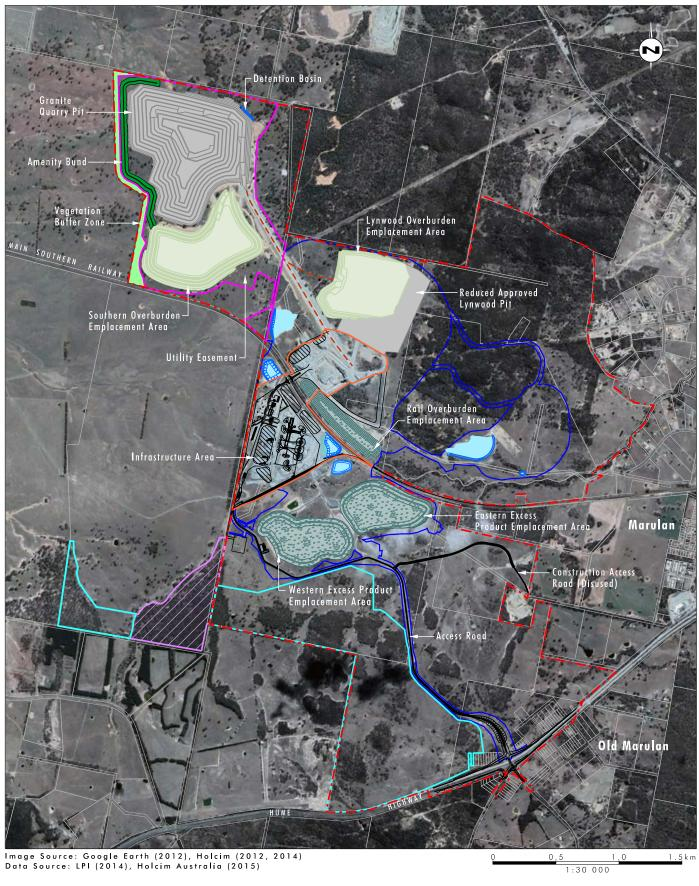
# Attachment 4: Site Photograph





# **Appendix 4: Overview of Operations**







**□** □ Approved Project Area ■ Lynwood Infrastructure Area Approved Disturbance Footprint Granite Pit Disturbance Footprint - Lynwood Infrastructure Layout Habitat Management Area

□ Biodiversity Offset Area Quarry Pit

Overburden Emplacement Area

Vegetation Buffer Zone

Emplacement Area Dam

Amenity Bund --- Haul Road

FIGURE 1

**Overview of Operations**