Strength. Performance. Passion.



Jandra Quarry Annual Review 2017

Holcim (Australia) Pty Ltd



TABLE OF CONTENTS

1	STA	STATEMENT OF COMPLIANCE				
2	INTE	RODUC	CTION	. 9		
	2.1	Name	and Contact Details	14		
3	APP	ROVA	LS	15		
4	OPE	RATIC	DNS SUMMARY	16		
	4.1	Explor	ation	16		
	4.2	Land F	Preparation	16		
	4.3	Const	ruction Activities	16		
	4.4	Quarry	y Operations	16		
	4.5		Reporting Period			
5	ACT	IONS	REQUIRED FROM 2016 ANNUAL REVIEW	17		
6	ENV	IRONN	MENTAL PERFORMANCE	19		
	6.1	Noise		19		
	6.1.′	1 E	IS Predictions	19		
	6.1.2	2 A	pproved Criteria	20		
	6.1.3	3 K	Yey Environmental Performance	20		
	6.1.4	4 N	Ianagement Measures	22		
	6.1.8	5 P	Proposed Improvements	22		
	6.2	Air Qu	ality	22		
	6.2.1	1 E	nvironmental Assessment Predictions	22		
	6.2.2	2 A	pproved Criteria	24		
	6.2.3	3 K	ey Environmental Performance	24		
	6.	.2.3.1	Depositional Dust	24		
	6.	.2.3.2	PM ₁₀ Monitoring	26		
	6.2.4	4 N	lanagement Measures	28		
	6.2.5	5 P	Proposed Improvements	28		
	6.3	Blastir	ng	28		
	6.3.1	1 E	nvironmental Assessment Predictions	28		
	6.3.2	2 A	pproved Criteria	28		
	6.3.3	3 K	ey Environmental Performance	28		
	6.3.4	4 N	lanagement Measures	30		
	6.3.5	5 P	Proposed Improvement	30		
	6.4	Traffic	Management	30		
	6.4.′	1 E	nvironmental Assessment Predictions	30		
	6.4.2	2 A	pproved Criteria	30		
	6.4.3	3 K	ey Environmental Performance	30		

	6.	4.4	Proposed Improvements	31
	6.5	Bio	odiversity	31
	6.	5.1	Environmental Assessment Predictions	31
	6.	5.2	Approved Criteria	31
	6.	5.3	Key Environmental Performance	31
	6.	5.4	Management Measures	31
	6.	5.5	Proposed Improvements	31
	6.6	He	pritage	32
	6.	6.1	Environmental Assessment Predictions	32
	6.	6.2	Approved Criteria	32
	6.	6.3	Key Environmental Performance	32
	6.	6.4	Management Measures	32
	6.	6.5	Proposed Improvements	32
	6.7	W	aste Minimisation	32
	6.	7.1	Management Measures	32
	6.	7.2	Proposed Improvements	32
	6.8	Su	mmary of Environmental Performance	33
7	W	ATEF	R MANAGEMENT	34
	7.1	EI	S Predictions	34
	7.2	Ap	proved Criteria	34
	7.3	W	ater Use and Storage	35
	7.4	Su	rface Water Results	35
	7.5	Gr	oundwater Results	36
	7.	5.1	Water Take	36
8	R	EHAE	BILITATION AND LANDSCAPE MANAGEMENT	37
	8.1	Re	habilitation Performance during the Reporting Period	37
	8.2	Su	mmary of Current Rehabilitation and Disturbance	
	8.3		tions for the next Reporting Period	
9	С		UNITY	
	9.1		ommunity Engagement Activities	
	9.2		ommunity Contributions	
	9.3		omplaints	
1(
1				
12			VITIES TO BE COMPLETED IN THE NEXT REPORTING PERIOD	
13				
14	+	APP	ENDICES	

TABLES

Table 1: Statement of Commitments	6
Table 2: DPE Compliance Status Key	6
Table 3: Non – Compliances – Jandra Quarry	7
Table 4: Annual Review Requirement	13
Table 5: Approvals for Jandra Operations	15
Table 6: EPL Fee-Based Activity at Jandra Quarry	15
Table 7: Total Product Distributed (Jandra Quarry)	16
Table 8: Actions required from Annual Review - DPE	17
Table 9: Actions required from Annual Review – Holcim Proposed Actions	18
Table 10: Stage 1 Assessment without asphalt plant operating (exceedances in bold)	19
Table 11: Noise Criteria	20
Table 12: Noise Compliance Assessment (Muller Acoustic Consultants, 2017)	21
Table 13: Summary of Contemporaneous Impact and Background – R1	23
Table 14: Predicted Incremental & Cumulative Annual Average TSP Concentrations (μ g/m ³)	23
Table 15: Predicted Incremental Annual Average Dust Deposition Rate (g/m ² /month)	24
Table 16: Long – term impact assessment criteria for particulate matter	24
Table 17: Short – term impact assessment criteria for particulate matter	24
Table 18: Long – term impact assessment criteria for deposited dust	24
Table 19: Dust Monitoring (Dust Deposition) - 2017	25
Table 20: Depositional Dust Monitoring Summary (2016-2017)	26
Table 21: PM ₁₀ Monitoring – 2017	27
Table 22: Blasting Criteria for Jandra Quarry	28
Table 23: 2017 Blast Monitoring Results for Jandra Quarry	
Table 24: Summary of Performance	33
Table 25: Water Balance Modelling from Surface Water Management Plan	34
Table 26: EPL Discharge Monitoring Requirements	35
Table 27: Monthly surface water results	36
Table 28: Rehabilitation Performance	37
Table 29: Rehabilitation and Disturbance Status	38
Table 30: Rehabilitation and Closure Actions for the Next Reporting Period	38
Table 31: Summary of Incidents and Non Compliances	42
Table 32: Proposed Improvement Measures	44

FIGURES

Figure 1: Regional Locality	9
Figure 2: Aerial view of the Jandra Quarry, located on the Pacific Highway, Possum Brush	10
Figure 3: Approved Quarry Operations (Source: Umwelt)	11
Figure 4: Biodiversity Offset Area and Disturbance (Source Umwelt)	12
Figure 5: Jandra Quarry Rehabilitation and Disturbance	39

APPENDICES

Appendix 1 – Transport Sum	nmary
----------------------------	-------

Appendix 2 – Quarterly Noise Monitoring

Appendix 3 – Close Out of Audit Recommendations

SITE DETAILS

Name of operation	Jandra Quarry		
Name of operator	Holcim (Australia) Pty Ltd		
Development consent / project approval #	DA 213-10-99 (Modification 5)		
Name of holder of development consent / project approval	Holcim (Australia) Pty Ltd		
Annual Review start date	January 1, 2017		
Annual Review end date	December 31, 2017		
Note. a) The Annual Review is an 'environmental audit' for the purposes of section 122B(2) of the Environmental Planning and Assessment Act 1979. Section 122E provides that a person must not include false or misleading information (or provide information for inclusion in) an audit report produced to the Minister in connection with an environmental audit if the person knows that the information is false or misleading in a material respect. The maximum penalty is, in the case of a corporation, \$1 million and for an individual, \$250,000. b) The Crimes Act 1900 contains other offences relating to false and misleading information: section 192G (Intention to defraud by false or misleading statement—maximum penalty 5 years imprisonment); sections 307A, 307B and 307C (False or misleading applications/information/documents—maximum penalty 2 years imprisonment or \$22,000, or both). Name of authorised reporting officer Matt Neil			
Title of authorised reporting officer	Quarry Manager		
Signature of authorised reporting officer ULTL			
Date	29 March 2018		

1 STATEMENT OF COMPLIANCE

See **Table 1** for statement of commitments for the 2017 reporting period for Jandra Quarry. **Table 3** details the non-compliances identified within the reporting period.

Were all conditions of the relevant approval(s) complied with?			
DA 213-10-99 (Mod 5)	NO - see table below for further details.		
EPL No. 2796	YES		

Table 2: DPE Compliance Status	Key
--------------------------------	-----

Risk level	Colour code	Description	
High	Non-compliant	Non-compliance with potential for significant environmental consequences, regardless of the likelihood of occurrence	
Medium Non-compliant to occur; or		 potential for serious environmental consequences, but is unlikely to occur; or potential for moderate environmental consequences, but is likely 	
Low Non-compliant • potential fo		 Non-compliance with: potential for moderate environmental consequences, but is unlikely to occur; or potential for low environmental consequences, but is likely to occur 	
Admin NC	Non-compliant	Only to be applied where the non-compliance does not result in any risk of environmental harm (e.g. submitting a report to government later than required under approval conditions)	

Table 3: Non – Compliances – Jandra Quarry

Relevant approval	Condition #	Condition description (summary)	Compliance status	Section addressed in Annual Review/Comment
DA 213-10-99 (Mod 5)	Condition 10 Schedule 3.	The Applicant shall ensure that all reasonable and feasible avoidance and mitigation measures are employed so that particulate matter emissions generated by the development do not cause exceedances of the criteria listed in Tables 5, 6 and 7 at any residence on privately-owned land $Table 5: Long-term impact assessment criteria for particulate matter$ $\hline Pollutant & Averaging Period & Criterion \\ Particulate matter < 10 \mum (PM_{10}) & Annual & *30 \mug/m^3 \\ \hline Particulate matter < 10 \mum (PM_{10}) & 24 hour & *50 \mug/m^3 \\ \hline Particulate matter < 10 \mum (PM_{10}) & 24 hour & *50 \mug/m^3 \\ \hline Particulate matter < 10 \mum (PM_{10}) & 24 hour & *50 \mug/m^3 \\ \hline Particulate matter < 10 \mum (PM_{10}) & 24 hour & *50 \mug/m^3 \\ \hline Particulate matter < 10 \mum (PM_{10}) & 24 hour & *50 \mug/m^3 \\ \hline Particulate matter < 10 \mum (PM_{10}) & 24 hour & *50 \mug/m^3 \\ \hline Particulate matter < 10 \mum (PM_{10}) & 24 hour & *50 \mug/m^3 \\ \hline Particulate matter < 10 \mum (PM_{10}) & 24 hour & *50 \mug/m^3 \\ \hline Particulate matter < 10 \mum (PM_{10}) & 24 hour & *50 \mug/m^3 \\ \hline Particulate matter < 10 \mum (PM_{10}) & 24 hour & *50 \mug/m^3 \\ \hline Particulate matter < 10 \mum (PM_{10}) & 24 hour & *50 \mug/m^3 \\ \hline Particulate matter < 10 \mum (PM_{10}) & 24 hour & *50 \mug/m^3 \\ \hline Particulate matter < 10 \mum (PM_{10}) & 24 hour & *50 \mug/m^3 \\ \hline Particulate matter < 10 \mum (PM_{10}) & 24 hour & *50 \mug/m^3 \\ \hline Particulate matter < 10 \mum (PM_{10}) & 24 hour & *50 \mug/m^3 \\ \hline Particulate matter < 10 \mum (PM_{10}) & 24 hour & *50 \mug/m^3 \\ \hline Particulate matter < 10 \mum (PM_{10}) & 24 hour & *50 \mug/m^3 \\ \hline Particulate matter < 10 \mum (PM_{10}) & 24 hour & *50 \mug/m^3 \\ \hline Particulate matter < 10 \mum (PM_{10}) & 24 hour & *50 \mug/m^3 \\ \hline Particulate matter < 10 \mum (PM_{10}) & 24 hour & *50 \mug/m^3 \\ \hline Particulate matter < 10 \mum (PM_{10}) & 24 hour & *50 \mug/m^3 \\ \hline Particulate matter < 10 \mum (PM_{10}) & 24 hour & *50 \mug/m^3 \\ \hline Particulate matter < 10 \mum (PM_{10}) & 24 hour & *50 \mug/m^3 \\ \hline Particulate matter < 10 \mum (PM_{10}) & 24 hour & *50 \mug/m^3 \\ \hline Particulate matter < 10 \mum (PM_{10}) & 24 hour$	Low Risk Non - Compliant	Non - compliance as PM ₁₀ monitoring only commenced in May 2017. There also appears to have been problems with data collection at times since May 2017.
DA 213-10-99 (Mod 5)	Condition 12 Schedule 3.	The Applicant shall: c) regularly assess air quality monitoring data and relocate, modify and/or stop operations on site to ensure compliance with the air quality criteria in this consent;	Low Risk Non - Compliant	PM ₁₀ monitoring only commenced in May 2017. There also appears to have been problems with data collection at times since May 2017. Section 6.2
DA 213-10-99 (Mod 5)	Condition 14 Schedule 3	 The Applicant shall prepare and implement an <i>Air Quality Management Plan</i> for the development to the satisfaction of the Secretary. This plan must: (d) include an air quality monitoring program that: Is capable of evaluating the performance of the 	Low Risk Non - Compliant	PM ₁₀ monitoring only commenced in May 2017. There also appears to have been problems with data collection at times since May 2017.

Relevant approval	Condition #	Condition description (summary)	Compliance status	Section addressed in Annual Review/Comment
		 development; Includes a protocol for determining any exceedances of the relevant conditions of consent; Effectively supports the air quality management system; and Evaluates and reports on the adequacy of the air quality management system. 		Section 6.2
DA 213-10-99 (Mod 5)	Condition 6 Schedule 5	The Applicant shall notify, at the earliest opportunity, the Secretary and any other relevant agencies of any incident that has caused, or threatens to cause, material harm to the environment. For any other incident associated with the development, the Applicant shall notify the Secretary and any other relevant agencies as soon as practicable after the Applicant becomes aware of the incident. Within 7 days of the date of the incident, the Applicant shall provide the Secretary and any relevant agencies with a detailed report on the incident, and such further reports as may be requested.	Admin Non - Compliant	Holcim has reviewed its procedure regarding incident notification.
DA 213-10-99 (Mod 5)	Condition 9(d), Schedule 3	Include a blast fume management protocol to demonstrate how emissions will be minimized including risk management strategies if blast fumes are generated.	Admin Non - Compliant	Section 6.3 (Blasting)

2 INTRODUCTION

Holcim (Australia) Pty Ltd (Holcim) operates Jandra Quarry, a hard rock quarry located on the Pacific Highway, Possum Brush in the Greater Taree Local Government Area. The site operates under Development Consent (DA -213-10-99 Modification 5) approved by the New South Wales (NSW) Department of Planning and Environment (DPE) on 13 March 2015.

The site also operates in accordance with Environment Protection Licence (EPL) No. 2796 issued by the Environmental Protection Authority (EPA). A regional locality figure and aerial view of the site are outlined in **Figure 1** and **Figure 2** below. **Figure 3** outlines the approved quarry operations and **Figure 4** outlines the offset areas.



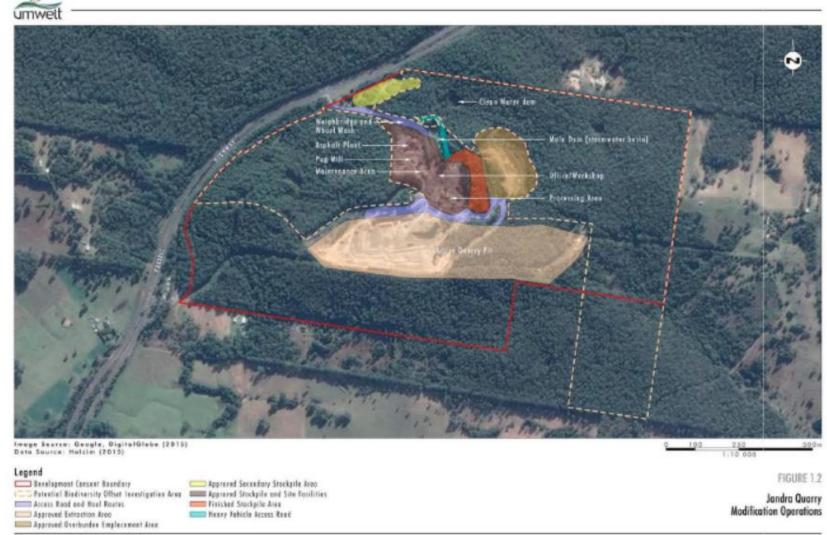
Figure 1: Regional Locality



Figure 2: Aerial view of the Jandra Quarry, located on the Pacific Highway, Possum Brush.



Figure 3: Approved Quarry Operations (Source: Umwelt)



File Nome (A4): #01/3604_002.dgn

Figure 4: Biodiversity Offset Area and Disturbance (Source Umwelt)

In accordance with Schedule 5, Condition 4 of the modified Development Consent the site is required to undertake an Annual Review of the site. This Annual Review has been prepared in accordance with Condition 6.3 (Annual Performance Monitoring) of the Development Consent and in accordance with the *Annual Review Guideline: post approvals requirements for state significance mining developments* (October 2015). The Annual Review requirements and the section where they have been addressed in this document have been provided in **Table 4**.

Condition	Section in Annual Review
4. Annual Review	Section 4 and 6
Annual Review By the end of March each year, the Applicant shall review the environmental performance of the development to the satisfaction of the Secretary. This review must:	
(a) describe the development (including rehabilitation) that was carried out in the previous calendar year, and the development that is proposed to be carried out over the current calendar year;	
(b) include a comprehensive review of the monitoring results and complaints records of the development over the previous calendar year, which includes a comparison of these results against:	Section 6 and 7
 the relevant statutory requirements, limits or performance measures/criteria;. the monitoring results of previous years, and the relevant predictions in the documents listed in condition 2 of Schedule 2; 	
(c) identify any non-compliance over the last year, and describe what actions were (or are being) taken to ensure compliance;	Section 1 and 11
(d) identify any trends in the monitoring data over the life of the development;	Section 6 and 7
(e) identify any discrepancies between the predicted and actual impacts of the development, and analyse the potential cause of any significant discrepancies; and	Section 6
(f) describe what measures will be implemented over the current calendar year to improve the environmental performance of the development	Section 12

2.1 Name and Contact Details

Quarry Manager

Matt Neil Work: +61 2 6554 3169 Mob: +61 429 790 627 matt.neil@lafargeholcim.com

North NSW Aggregates Manager

Chris Hamilton Work: +61 2 6656 8620 Mob: +61 429 790 213 chris.s.hamilton@lafargeholcim.com

Planning & Environment Coordinator NSW/ACT

Amy Nelson Work: +61 2 9412 6572 Mob: +61 429 790 923 amy.nelson@lafargeholcim.com

3 APPROVALS

The site operates under the following approvals listed in Table 5.

Table 5: Approvals for Jandra Operations

Approval	Regulatory Authority
DA 213-10-99 (Modification No. 5)	NSW Department of Planning & Environment
EPL No. 2796	NSW Environmental Protection Authority

Holcim holds EPL 2796 which covers its activities at Jandra Quarry. **Table 6** outlines the EPL licensing limits.

Table 6: EPL Fee-Based Activity at Jandra Quarry

Scheduled Activity	Fee Based Activity	Scale		
Crushing, grinding or separating	Crushing, grinding or separating	> 100,000 – 500,000 T processed		
Extractive activities	Land-based extractive activity	>100,000 – 500,000 T extracted, processed or stored		
Resource recovery	Recovery of general waste	Any waste recovered		
Waste storage	Waste storage – other types of waste	Any other types of waste stored		

4 OPERATIONS SUMMARY

4.1 Exploration

No exploration activities were completed during the Annual Review period.

4.2 Land Preparation

There was no land preparation (clearing) undertaken during the Annual Review period. Activities were completed within the existing quarry footprint.

4.3 Construction Activities

The only construction completed during the Annual Review period was the installation of new office amenities at the site, with this being a portable building.

4.4 Quarry Operations

Development activities undertaken at Jandra Quarry in 2017 included:

- Stripping of topsoil and overburden within the existing extraction limit boundary;
- Drill, blast, load and haul activities; and
- Crushing, screening and stockpiling of product.

Extraction and processing operations in 2017 were undertaken between 6am and 10pm, Monday to Friday and between 6am and 6pm on Saturdays. Transportation operations in 2017 were undertaken between 6am and 10pm, Monday to Saturday. These timeframes are in accordance with the permissible hours outlined in Schedule 2, Condition 10 of the Project Approval DA 213-10-99 (Modification No. 5) dated 13 March 2015.

Table 7 include a summary of the operations undertaken during the reporting period against the development consent conditions regarding product transported from Jandra Quarry. Production and sales volumes for the reporting period have been submitted to the Division of Resources and Geosciences (DRG).

Material	Approved limit (Sch 2, Condition 8 & 9)	Previous reporting period	This reporting period
Product Extracted Total	490 000 T	315 205 T	335,705 T
Product Sales Total	475 000 T	308 080T	299,945 T

Table 7: Total Product Distributed (Jandra Quarry)

4.5 Next Reporting Period

Operational activities proposed to be carried out at Jandra Quarry in 2018, include:

- Stripping of topsoil and overburden within the existing extraction limit boundary;
- Drill, blast, load and haul activities;
- Crushing, screening and stockpiling of product; and
- Progressive maintenance of rehabilitation in the completed bench at RL 50 on the northern face.

5 ACTIONS REQUIRED FROM 2016 ANNUAL REVIEW

The actions listed in **Table 8** were required as part of the findings of the 2016 Annual Review. These items have been closed out in accordance with the conditions of the Development Consent. Note, some of the section references have now changed based on the restructured 2017 Annual Review.

Section	Requirement	Compliance Status
Section 2.0 Introduction	Please revise Figure 1 to show the regional context , approved extraction footprint , current operational disturbance footprint and offset areas	Completed for 2016 Annual Review Resubmission – November 2017. Also see Figure 1 – 4.
Section 4.0 Operations Summary	Please report the cumulative total extraction for the site, to show compliance with Schedule 2 Condition 7 of the approval.	Completed for 2016 Annual Review Resubmission – November 2017. Outlined in Section 4.4 of this document.
Section 4.0 Operations Summary	Please report annual quarry production data as provided to the Division of Resources and Geosciences (DRG) using the standard form for that purpose, as required by Schedule 2 Condition 18 of the approval.	Volumes of quarry material transported from site are provided in Appendix 1. Total product distributed from Jandra Quarry is provided in Table 7.
Section 6.1 Noise	Please present all quarterly noise monitoring results (including full copies of monitoring reports as an appendix), as required by Schedule 3 Condition 4 of the approval and Section 8.1.1 of the <i>Noise and Blast</i> <i>Management Plan</i>	Completed for 2016 Annual Review Resubmission – November 2017. Also see Appendix 2 .
Section 6.0 Environmental Performance	Please include a section to report on the effectiveness of waste minimisation and management measures, as required by Schedule 3 Condition 35 of the approval.	Completed for 2016 Annual Review Resubmission – November 2017. Outlined in Section 6.7 of this document.
Section 6.6 Summary of Environmental Performance	Please include the approval criteria and EIS predictions values in the table for all aspects, as required by Schedule 5 Condition 4 of the approval.	Outlined within Section 6.
Section 8.0 Community	Please provide a discussion on trends in complaint data (graph preferred), as required by Schedule 5 Condition 4 of the approval.	See Section 9.3.
Section 9.0 Independent Audit	Please include a status update for all recommendations and agreed actions as per letter from Holcim to the Department dated 9 August 2016. The status update for Schedule 3 Condition 13(a) has not been provided.	Close out of audit recommendations letter provided in Appendix 3.

Table 8: Actions required from Annual Review - DPE

Section	Requirement	Compliance Status
Schedule 10.0 Incidents and non- compliance	 Please provide further information on the non-compliances identified in Table 3 in this section. Details should include: the particulars of any non-compliance; identify the date when the non-compliance occurred, if applicable; if relevant, identify the precise location where the non-compliance occurred (using maps or diagrams as appropriate); the cause of the non-compliance; what action has been, or will be, taken to mitigate any adverse effects of the non-compliance; and what action has been, or will be, taken to prevent a recurrence of the non-compliance. 	Section 11 of this document

Table 9: Actions required from Annual Review – Holcim Proposed Actions
--

Commitment	Compliance Status				
Progressive Rehabilitation - The site will continue to progressively rehabilitate available areas.	Rehabilitation of approximately 0.2 ha of terminal benches was completed in 2017. Rehabilitation to continue in 2018.				
Installation of Solar Lighting - If required, the site will install solar lighting (with approval from RMS) at the intersection to the Pacific Highway and Quarry Access Road to allow dispatch prior to 7am and after 6pm.	Anticipated installation at end of April 2018. This process has taken longer than expected due to the requirement to obtain third party approval with the RMS.				

6 ENVIRONMENTAL PERFORMANCE

6.1 Noise

6.1.1 EIS Predictions

The noise and blasting impact assessment in the Environmental Assessment (2014) considered the potential impacts of the proposed modification on nearby sensitive residential receivers.

Noise levels (without asphalt production) below the early morning shoulder project criteria, are predicted at all private residential receiver locations and for all stages of the quarry life, provided that operations are restricted during this time including:

- No works in the approved overburden emplacement area;
- No works above RL50; and
- No operation of the mobile processing plant.

Noise levels (without asphalt production) above the day / evening criteria are predicted at three private residential receivers and range from a marginal 2 dBA to 5 dBA above the criteria. Holcim is confident that these noise levels will not be perceived as a nuisance and has negotiated agreements with the potentially affected property owners.

Predicted noise levels from the Environmental Assessment (2014) from asphalt production were up to 7 dBA above the criteria at one private residential receiver R1 during all periods and all stages of the quarry development, as this receiver has a line of sight to the asphalt plant. Holcim has a negotiated agreement with the property holder of R1

Jandra Quarry is currently only in Stage 1 of its development plan as described in the Noise and Blasting Impact Assessment detailed within the Environmental Assessment (2014). Table 10 details the noise modelling for this stage. When compared with the data in **Table 12** all results have been below that modelled within the Environmental Assessment (2014).

Receptor	Day / Evenin 7 am to 10 pm	g (dBA Leq)	Early morning shoulder (dBA Leq) 6 am to 7 am				
	Project	Predicted level	Project	Predicted lev	Predicted level		
	Criteria	Neutral	criteria	Neutral	Worst case		
R1	41	41	40	41	46		
R2	38	30	38	30	35		
R3	51	<30	50	<30	30		
R4	41	34	40	33	38		
R5	41	40	40	38	43		
R6	38	32	38	32	37		
R7	38	<30	38	<30	<30		
R8 (Holeim)	41	33	40	32	36		
R9 (Holeim)	41	38	40	36	40		
R10 (Hokim)	38	44	38	43	47		

Table 10: Stage 1 Assessment without asphalt plant operating (exceedances in bold)

6.1.2 Approved Criteria

Criteria for each of the receivers R1 – R10, as outlined in the Conditions of Consent, for both quarry operation and combined quarry and asphalt production operations are provided in **Table 11**.

	Quarry Op	perations	Quarry Operations and Asphalt Plant Production			
- Location	6am – 10pm	6am – 10pm	10pm – 6am	10pm – 6am		
	LAeq(15min)	LAeq(15min)	LAeq(15min)	LA1(1min)		
R1 ^{1.2}	46	48	46	51		
R2	36	40	35	48		
R3 ^{1, 2}	N/A	N/A	N/A	N/A		
R4	36	40	39	51		
R5	40	41	39	51		
R6	36	40	35	48		
R7	35	36	35	48		
<i>R8</i> ^{1, 2}	N/A	N/A	N/A	N/A		
$R9^{1,2}$	N/A	N/A	N/A	N/A		
R10 ^{1.2}	N/A	N/A	N/A	N/A		

Table 11: Noise Criteria

Note 1: Noise criteria are not applicable to these receivers as per Section 4 of the NBMP.

Note 2: Either quarry owned or excluded from the assessment as per Section 4 of the NBMP.

6.1.3 Key Environmental Performance

Noise monitoring was undertaken by Muller Acoustic Consulting quarterly in 2017. The assessments identified that noise emissions generated by Jandra Quarry were in compliance with relevant statutory noise criteria specified in the Conditions of Consent on all occasions at all assessed locations. The compliance assessments for each residential receiver (R2, R4, R5, R6 and R7) are presented in **Table 12**.

Assessment Receive Period No.		Quarry Noise Contribution	Quarrying Noise Criteria	Noise Compliant			Quarry NoiseQuarrying and Asphalt Production CriteriaCompliant			pliant			
		LAeq ₍₁	5min)	Q1	Q2	Q3	Q4	Day/evenin Night L	g LAeq _(15min) .A1 _(1min)	Q1	Q2	Q3	Q4
	R2	Nil	36	~	~	~	~	N/A	40	~	~	~	~
	R4	Nil	36	~	~	~	~	N/A	40	~	~	~	~
Day	R5	Nil	40	~	~	~	~	N/A	41	~	~	~	~
	R6	Nil	36	~	~	~	~	N/A	40	~	~	~	~
	R7	Nil	35	~	~	~	~	N/A	36	~	~	~	~
	R2	Nil	36	~	~	~	~	N/A	40	~	~	~	~
	R4	Nil	36	~	~	~	~	N/A	40	~	~	~	~
Evening	R5	Nil	40	~	~	~	~	N/A	41	~	~	~	~
	R6	Nil	36	~	~	~	~	N/A	40	~	~	~	~
	R7	Nil	35	~	~	~	~	N/A	36	~	~	~	~
	R2	Nil	35	~	~	~	~	Nil	48	~	~	~	~
	R4	Nil	39	~	~	~	~	Nil	51	~	~	~	~
Night	R5	Nil	39	~	~	~	~	Nil	51	~	~	~	~
	R6	Nil	35	~	~	~	~	Nil	48	~	~	~	~
	R7	Nil	35	\checkmark	~	✓	✓	Nil	48	~	~	~	✓

Table 12: Noise Compliance Assessment (Muller Acoustic Consultants, 2017)

Longterm Trends:

2017 was the first full year of quarterly noise monitoring undertaken at Jandra Quarry. During 2016 noise monitoring at Jandra Quarry was undertaken only in Quarter 4. This noise monitoring was undertaken post approval of the *Noise and Blast Management Plan* by DPE and the independent environmental audit. There were no noise complaints received during 2016 and the results of the Q4 monitoring were within the required noise criteria. This is consistent with 2017 results, with no noise related complaints and compliance with criteria at all monitoring locations on all monitoring occasions.

Trends are not yet available as 2017 is the first full year noise monitoring data is available.

Comparison to EIS Predictions:

2017 noise results at Jandra Quarry remained consistent with EIS predictions. The well-established vegetative buffer and distance between the operations and the sensitive receivers assists the Quarry in meeting these predictions.

6.1.4 Management Measures

Management measures relating to noise are outlined within the Jandra Quarry Noise and Blast Management Plan. These include:

- Defined operating hours;
- Work restrictions during the early morning shoulder period;
- Monitoring for noise and meteorological conditions;
- Broadband reversing beepers;
- Staff and contractors have been inducted; and
- Controlled blasting activities.

6.1.5 **Proposed Improvements**

None proposed relating to noise management.

6.2 Air Quality

6.2.1 Environmental Assessment Predictions

Jandra Quarry is currently in Stage 1 of its development plan as described in the Air Quality Impact Assessment detailed within the Environmental Assessment (2014). **Table 13** to **15** are the modelled dust contributions expected from Jandra Quarry. The air quality impact assessment concluded that with the implementation of existing and additional feasible management measures, all relevant air quality criteria could be met at all identified sensitive residential receivers for all stages of the quarry development.

Date	Highest Background (µg/m ²)	Predicted Increment (µg/m ³)	Total (µg/m ³)	Date	Background (µg/m ²)	Highest Increment (µg/m ³)	Total (µg/m ³)
	10250 - 103 - 11		S	tage 1			
22-11-2012	45.8	0.6	46.4	83-86-2013	10.8	34.3	45.1
09-01-2013	42.7	0.0	42.7	22-06-2013	11.6	30.2	41.8
29-08-2013	41.3	0.3	41.6	30-07-2013	13.7	25.0	38.7
07-11-2012	40.7	0.0	40.7	08-07-2013	14.2	24.9	39.1
06-10-2012	40.6	0.3	40.9	07-06-2013	9.2	22.9	32.1
			S	tage 2			
22-11-2012	45.8	0.3	46.1	03-06-2013	10.8	28.3	39.1
09-01-2013	42.7	0.0	42.7	22-06-2013	11.6	20.7	32.3
29-08-2013	41.3	0.3	41.6	17-05-2013	10.2	19.0	29.2
07-11-2012	40.7	0.0	40.7	30-07-2013	13.7	18.9	32.6
06-10-2012	40.6	0.1	40.7	08-07-2013	14.2	16.3	30.5
			S	tage 2			
06-10-2012	40.6	0.2	40.8	03-06-2013	10.8	33.0	43.8
07-11-2012	40.7	0.0	40.7	22-06-2013	11.6	25.3	38.9
22-11-2012	45.8	0.9	46.7	25-06-2013	8.7	21.1	29.8
09-01-2013	42.7	0.0	42.7	08-07-2013	14.2	22.8	37.0
29-08-2013	41.3	0.3	41.6	30-07-2013	13.7	22.9	36.6
Criteria			50				50

Table 13: Summary of Contemporaneous Impact and Background – R1

Note: Top 5 shown for each Stage of operation

Table 14: Predicted Incremental & Cumulative Annual Average TSP Concentrations (µg/m³)

Receptor ID		Increment			Cumulative)
	Stage 1	Stage 2	Stage 3	Stage 1	Stage 2	Stage 3
		Pri	vately Owned Re	ceptors		
R1	2.5	2.6	2.8	48.5	48.6	48.8
R2	0.3	0.3	0.4	46.3	46.3	46.4
R3	0.8	0.7	0.6	46.8	46.7	46.6
R4	0.9	0.8	0.7	46.9	46.8	46.7
R5	0.6	0.5	0.5	46.6	46.5	46.5
R6	0.4	0.4	0.5	46.4	46.4	46.5
R7	0.1	0.1	0.2	46.1	46.1	46.2
R11	0.4	0.4	0.3	46.4	46.4	46.3
R12	0.3	0.3	0.3	46.3	46.3	46.3
R13	0.3	0.3	0.3	46.3	46.3	46.3
R14	0.3	0.3	0.3	46.3	46.3	46.3
R15	0.2	0.2	0.2	46.2	46.2	46.2
R16	0.3	0.2	0.2	46.3	46.2	46.2
R17	<0.1	<0.1	0.1	<46.1	<46.1	46.1
R18	<0.1	<0.1	<0.1	<46.1	<46.1	<46.1
R19	0.4	0.4	0.5	46.4	46.4	46.5
		Q	uarry Owned Re	ceptors		
R8	1.3	1.1	1.0	47.3	47.1	47.0
R9	1.7	1.7	1.7	47.7	47.7	47.7
R10	1.5	1.5	4.6	47.5	47.5	50.6
Criteria					90	

Receptor ID	Stage 1	Stage 2	Stage 3
	Privately Owr	ned Receptors	
R1	<0.1	<0.1	<0.1
22	<0.1	<0.1	<0.1
રડ	<0.1	<0.1	<0.1
R4	<0.1	<0.1	<0.1
R5	s0.1	< 0.1	s 0.1
R6	<0.1	<0.1	<0.1
R7	<0.1	<0.1	<0.1
R11	<0.1	<0.1	<0.1
R12	<0.1	<0.1	<0.1
R13	<0.1	<0.1	<0.1
R14	<0.1	<0.1	<0.1
R15	<0.1	<0.1	⊲0.1
R16	<0.1	<0.1	<0.1
R17	<0.1	<0.1	<0.1
R18	<0.1	<0.1	<0.1
R19	<0.1	<0.1	<0.1
	Quarry Own	ed Receptors	
R8	<0.1	<0.1	<0.1

Table 15: Predicted Incremental Annual Average Dust Deposition Rate (g/m²/month)

6.2.2 Approved Criteria

Air Quality monitoring is required to be undertaken in accordance with the following development consent conditions:

Table 16: Long – term impact assessment c	riteria for particulate matter
---	--------------------------------

Pollutant	Averaging Period	^d Criterion
Total suspended particulate (TSP) matter	Annual	^a 90 µg/m ³
Particulate matter < 10 µm (PM ₁₀)	Annual	^a 30 µg/m ³

Table 17: Short - term impact assessment criteria for particulate matter

Pollutant	Averaging Period	^d Criterion
Particulate matter < 10 µm (PM ₁₀)	24 hour	^a 50 µg/m ³

Table 18: Long - term impact assessment criteria for deposited dust

Pollutant	Averaging	Maximum increase in	Maximum total deposited
	Period	deposited dust level	dust level
c Deposited dust	Annual	^b 2 g/m ² /month	^a 4 g/m ² /month

6.2.3 Key Environmental Performance

6.2.3.1 Depositional Dust

Dust deposition monitoring has been undertaken at the Jandra Quarry throughout the 2017 reporting period with all results within the expected levels of criteria at each monitoring point. Results are shown in **Table 19**.

Start Date	End Date	DDG 1	DDG 2	DDG 3	DDG 4	DDG 5		
		(g/m²/month)						
6-Dec-16	11-Jan-17	0.5	0.5	1	0.7	1.2		
11-Jan-17	08-Feb-17	0.9	1.4	1	1.3	1.2		
08-Feb-17	10-Mar-17	1.2	1.5	1.1	0.9	9.8*		
10-Mar-17	11-Apr-17	0.8	1.5	0.4	0.4	7.4		
11-Apr-17	09-May-17	0.6	0.6	0.2	0.3	0.9		
09-May-17	06-Jun-17	0.3	0.4	0.6	0.5	0.9		
06-Jun-17	03-Jul-17	0.2	0.3	0.2	0.2	3.1		
03-Jul-17	01-Aug-17	0.3	0.3	0.2	0.6	5.1		
01-Aug-17	29-Aug-17	0.2	0.4	0.6	0.6	2.3		
29-Aug-17	26-Sep-17	0.6	0.9	0.5	0.6	1.1		
26-Sep-17	24-Oct-17	0.5	0.8	0.7	0.4	1.5		
24-Oct-17	21-Nov-17	1	1.5	1.3	0.9	1.9		
21-Nov-17	19-Dec-17	0.6	0.5	1	0.5	1.1		
Annual Average (4g/m²/year)		0.6	0.8	0.7	0.6	2.9		
Annual Average – contaminated samples removed *contaminated samples (bird dropping, insects, vegetation)		0.6	0.8	0.7	0.6	2.3		
Result		Compliant	Compliant	Compliant	Compliant	Compliant		

Table 19: Dust Monitoring (Dust Deposition) - 2017

The February/March sample from DDG5 was contaminated with plant material. As such this result has been removed from the annual average for DGG5.

The annual average of all gauges was below the development consent criteria for depositional dust gauges. This was also the case in the previous Annual Review period indicating effective dust management.

Dust Depositional Gauge	Monitoring Summary for Annual Review Period	Monitoring Results 2017 Period	Monitoring Results 2016 Period
		(g/m²/ r	nonth)
	Insoluble Solids Reporting Period Average	0.6	0.4
DDG1	Max. Insoluble Solids	1.2	0.8
	Min. Insoluble Solids	0.2	<0.1
	Insoluble Solids Reporting Period Average	0.8	0.9
DDG2	Max. Insoluble Solids	1.5	2.9
	Min. Insoluble Solids	0.3	<0.1
	Insoluble Solids Reporting Period Average	0.7	0.5
DDG3	Max. Insoluble Solids	1.3	0.7
	Min. Insoluble Solids	0.2	<0.2
	Insoluble Solids Reporting Period Average	0.6	0.7
DDG4	Max. Insoluble Solids	1.3	1.8
	Min. Insoluble Solids	0.2	0.4
	Insoluble Solids Reporting Period Average	2.9	1.2
DDG5	Max. Insoluble Solids	9.8	1.9
	Min. Insoluble Solids	0.9	0.2

Table 20: Depositional Dust Monitoring Summary (2016-2017)

6.2.3.2 PM₁₀ Monitoring

 PM_{10} monitoring is required to be undertaken in accordance with the criteria provided in **Table 16** and **Table 17**.

The site had commenced works to install a PM_{10} monitor in 2016 however; it was identified during an electrical hazards audit that the approved location would not meet Holcim's minimum Safety Health & Environment (SHE) electrical standards. Several actions were required to meet these minimum safety standards. Monitoring for PM_{10} first commenced in May 2017. Results are provided in Table 21.

Table 21: PM₁₀ Monitoring – 2017

Date	ΡΜ ₁₀ (μg/m³)	Comment
13-May-17	16	-
19-May-17	27	-
25-May-17	<2	Paper did not run
31-May-17	<2	Paper did not run
06-Jun-17	12	-
12-Jun-17	22	-
06-Jul-17	5	-
12-Jul-17	5	-
05-Aug-17	11	One paper run throughout the month
04-Sep-17	3	Paper damaged
10-Sep-17	14	-
16-Sep-17	12	-
22-Sep-17	22	-
28-Sep-17	40	-
04-Oct-17	34	-
16-Oct-17	27	-
28-Oct-17	7	-
03-Nov-17	12	Paper ran twice
15-Nov-17	2	-
21-Nov-17	9	-
27-Nov-17	4	-
03-Dec-17	10	-
09-Dec-17	10	-
15-Dec-17	18	-
21-Dec-17	12	-
27-Dec-17	12	-
Annual Average (30µg/m³/year)	14.4	It is noted that there were errors in the
Result	Within Criteria for the Year so Far	monitoring methodology throughout 2017.

Dust levels have been low, however it is noted that there have been errors in the monitoring methodology, including papers running longer than required and damaged papers.

Longterm Trends:

From 2015 – 2017 the annual depositional dust levels have been within the criteria. As 2017 was the first year of PM_{10} monitoring there are no trends available.

Comparison to EIS Predictions:

The results for depositional dust and PM_{10} were within the predicted limits of the EIS predictions.

6.2.4 Management Measures

Dust minimisation and control measures implemented on site include:

- The use of a watercart that follows specified procedures to achieve the most optimal dust control measures;
- Sprays throughout the plant;
- Speed limits across the site;
- Dust covers in place across the screening building;
- Inspections;
- Defined operating hours;
- Monitoring for air quality and meteorological conditions; and
- Training of staff and contractors.

6.2.5 Proposed Improvements

There is a commitment to improving data capture from the PM₁₀ monitor in 2018.

6.3 Blasting

6.3.1 Environmental Assessment Predictions

The Noise and Blasting Impact Assessment (SLR, 2014) identified the MIC that allows the ANZEC Guidelines for human comfort to be met, at the closest private (non-Holcim owned) residences, during all stages of the quarry development.

The design of blasts will then be optimised to limit the possibility of EPA criteria exceedances, when blast locations are closer to residences and preferred blast designs can be used for blast locations with adequate distances to residences.

6.3.2 Approved Criteria

The site undertook blasts in 2017 in accordance with the criteria listed in Table 22.

Table 22: Blasting Criteria for Jandra Quarry

Location	Airblast overpressure (dB(Lin Peak))	Ground vibration (mm/s)	Allowable exceedance
Any residence on	120	10	0%
privately owned land, or any public infrastructure	115	5	5% of the total number of blasts over a period of 12 months

6.3.3 Key Environmental Performance

Results of blasting undertaken in 2017 are shown in Table 23.

Table 23: 2017 Blast Monitoring Results for Jandra Quarry

	Monitoring	Overpressure (dBL)	Vibration (mm/s)	Compliance	
Date	Location	(Criteria Limit 115 dBL)	(Criteria Limit 5 mm/s)	with Approved Criteria	
16/1/2017 1:52pm	Residence 1	108.9	3.10	Compliant	
20/2/2017	Residence	106.8	2.44	Compliant	

	Monitoring	Overpressure (dBL)	Vibration (mm/s)	Compliance	
Date	Location	(Criteria Limit 115 dBL)	(Criteria Limit 5 mm/s)	with Approved Criteria	
11:50am					
20/3/2017 9:47am	Residence	106.8	0.66	Compliant	
20/3/2017 11:11am	Residence	106.0	1.71	Compliant	
13/4/2017 9:57am	Residence	113.1	0.62	Compliant	
14/4/2017 12:50pm	Residence	Nil trigger	Nil trigger	Compliant	
9/5/2017 2:01pm	Residence 2	108.9	1.31	Compliant	
6/6/2017	Residence	107.3	0.54	Compliant	
27/6/2017 12:18pm	Residence	103.1	0.35	Compliant	
21/6/2017 12:52pm	Residence	109.2	1.33	Compliant	
10/7/2017 11:34am	Residence 3	109.1	0.52	Compliant	
24/7/2017 1:26pm	Residence	103.1	0.59	Compliant	
31/7/2017 12:50pm	Residence	103.5	0.60	Compliant	
10/10/2017 11:22am	Residence	84.1	0.55	Compliant	
25/10/2017 1:23pm	Residence	113.2	0.52	Compliant	
15/11/2017 12:50pm	Residence	103.2	0.48	Compliant	

Blasting Notes:

1. 2 slightly staggered blasts captured by the blasting monitor. Designed by blasting contractors.

2. 3 slightly staggered blasts captured by the blasting monitor. Designed by blasting contractors.

3. 2 slightly staggered blasts captured by the blasting monitor. Designed by blasting contractors.

All blasts in 2017 were within the Development Consent criteria.

Sensitive receivers near the quarry are notified prior to blasting as per the *Jandra Quarry Noise and Blast Management Plan.* This process is managed by the weighbridge staff who send a text message to the tenants the day before a planned blast is undertaken.

Longterm Trends:

From 2015 – 2017 the blasting levels have been within the Development Consent criteria.

Comparison to EIS Predictions:

The results for blasting were within the predicted limits of the EIS predictions.

6.3.4 Management Measures

Management measures relating to blasting are outlined within the *Jandra Quarry Noise and Blast Management Plan*, which includes a Drill and Blast Procedure. This procedure outlines the key steps of the blasting process including design, drilling, loading and firing.

6.3.5 Proposed Improvement

No improvements to blasting practices are required.

6.4 Traffic Management

6.4.1 Environmental Assessment Predictions

Section 3.5.6 of the Environmental Assessment (2014) stated that at peak demand, the maximum number of heavy vehicles leaving the site to deliver product to customers would reach approximately 12 (24 truck movements) per hour. This has been calculated based on a minimum loading time of approximately 5 minutes per truck. It is unlikely that, on a typical day, these peaks in demand will occur for more than a few hours at a time. A detailed assessment of traffic and transport is outlined within Section 6.2 of the Environmental Assessment (2014).

6.4.2 Approved Criteria

The site is required to operate traffic and manage transport through compliance with the requirements of the conditions listed below:

Pacific Highway Intersection

- 31. The Applicant shall maintain the intersection of the Pacific Highway and the Jandra Quarry Access Road, for the duration of product transport from the site, to the satisfaction of the RMS.
- 32. The Applicant shall install and subsequently maintain street lighting at the intersection of the Pacific Highway and the Jandra Quarry Access Road, to the satisfaction of the RMS, prior to transporting quarry products from the site outside of the hours 7 am to 6 pm. Any works affecting the Pacific Highway must not take place without the prior approval of the RMS.

Monitoring of Product Transport

- 33. The Applicant shall keep accurate records of:
 - (a) the amount of quarry products, including asphalt, transported from the site (calendar month and year);
 - (b) the number of laden vehicle movements to and from the site (day, calendar month and year); and
 - (c) publish these records on its website at the end of each calendar quarter.

6.4.3 Key Environmental Performance

The site has maintained the intersection at the Pacific Highway and Quarry Access Road in accordance with the conditions in **Section 6.4.2**. No impacts to the intersection have been identified during the reporting period.

The site has not operated outside the hours of 7am and 6pm. Holcim are investigating a solar lighting option to install at the intersection in accordance with Schedule 3, Condition 32 of the consent. No operations outside the approved hours will occur until the solar lights are signed off by RMS and installed at the intersection.

All truck movements and quarry product volumes are published on the Holcim (Jandra Quarry) webpage in accordance with Schedule 3, Condition 33 of the consent. A summary of transport data for 2017 is appended to this Annual Review as Appendix 1.

Management Measures

Management measures relating to traffic include:

- Defined haulage times;
- Covered loads leaving site;
- Defined haulage limits; and
- Trained transport operators.

6.4.4 Proposed Improvements

There are no proposed improvements relating to transport.

6.5 Biodiversity

6.5.1 Environmental Assessment Predictions

The Environmental Assessment (2014) assessed the biodiversity impacts associated with clearing an additional 1.284 hectares of native vegetation. The Flora and Fauna Assessment accompanying the EIS stated: *"With the implementation of flora and fauna management measures included in the Flora and Fauna Management Plan and this* Environmental Assessment (2014), *(depending on the outcome of the targeted surveys for the Eastern Underground Orchid) the proposed modification would not result in any significant impacts on biodiversity on site and in surrounding bushland".*

6.5.2 Approved Criteria

There are no specific criteria relating to biodiversity within the Development Consent. Schedule 3 Condition 25 outlines the requirement to complete a *Biodiversity and Rehabilitation Plan* with this document dated December 2015.

6.5.3 Key Environmental Performance

There were limited impacts to biodiversity in the reporting period as vegetation clearance was not required.

Four campaigns of weed spraying targeting Lantana (*Lantana* sp.) and Tobacco weed (*Solanum mauritianum*) were completed along the internal haul in the reporting period.

The installed nest boxes were monitored throughout the year however have not shown signs of occupancy to date.

Comparison to EIS Predictions:

There were limited impacts to biodiversity within the Annual Review period. This is consistent with the EIS predictions.

6.5.4 Management Measures

Management measures relating to biodiversity are outlined within the *Jandra Quarry Biodiversity Management Plan*. These include:

- Weed and feral animal management;
- Pre clearance surveys and tree felling procedures;
- Salvaging of habitat resources;
- Nest box installation;
- Bushfire management; and
- Rehabilitation and biodiversity offset area monitoring.

6.5.5 Proposed Improvements

Weed spraying will continue at the site during the next reporting period.

Quarterly inspections of the nest boxes by Holcim staff will continue to occur during next reporting period.

Ecological pre-clearance surveys will be required in the next reporting period for vegetation clearing required to extend the eastern end of the approved extraction boundary.

A feral animal assessment will be undertaken in the next reporting period to determine if there is a need for managing feral animals in the rehabilitation area and Biodiversity Offset Area. A feral animal control program will be completed if required. To date, Holcim employees have not reported any sightings of feral animals within these areas.

6.6 Heritage

6.6.1 Environmental Assessment Predictions

An extensive AHIMS search was conducted on 5 February 2014 for the purposes of an Aboriginal Heritage Due Diligence Assessment for the Environmental Assessment (2014). The search covered an area of approximately 10 square kilometres, which encompassed the disturbance area of the new heavy vehicle access road and expansion of the existing finished product stockpile area. Seven recorded sites are within the Jandra Quarry development consent boundary. All seven of these sites were determined to be of low or medium significance. No Aboriginal archaeological sites registered on AHIMS are located within the disturbance area of the new heavy vehicle access road and expansion of the existing finished product stockpile area. There are no predicted detrimental impacts to Aboriginal and cultural heritage.

6.6.2 Approved Criteria

There are no specific criteria relating to Aboriginal and Cultural Heritage within the Development Consent. Schedule 3 Condition 29 outlines the requirement to prepare an *Aboriginal Cultural Heritage Management Plan.*

6.6.3 Key Environmental Performance

There were no issues relating to Aboriginal and Cultural Heritage in 2017. There was no additional clearing during the Annual Review period.

6.6.4 Management Measures

Management measures relating to heritage are outlined within the Jandra Quarry Aboriginal Cultural Heritage Management Plan. These include:

- Consultation with Aboriginal stakeholders during the preparation of the Jandra Quarry Aboriginal Cultural Heritage Management Plan;
- Records of known sites of Aboriginal heritage significance;
- The Quarry Manager or delegate will undertake monthly inspections of the known Aboriginal and cultural heritage sites;
- Training of staff and contractors; and
- Procedure for impacts of unexpected finds.

6.6.5 **Proposed Improvements**

There are no proposed improvements relating to Aboriginal and cultural heritage.

6.7 Waste Minimisation

6.7.1 Management Measures

Wherever possible, Jandra Quarry implements initiatives to minimise the waste generated from our operations. General waste is minimised and all oil, cardboard, paper and steel is sorted on site and sent to recycling facilities in the region. This is significantly reducing the amount of waste going to landfill.

Tyres from machines are used for traffic management, garden edging and signage stabilisers. This reduces the use of raw materials as well as diverting rubber from landfill.

6.7.2 Proposed Improvements

There are no proposed improvements to waste management during the Annual Review period.

6.8 Summary of Environmental Performance

A summary of the performance of environmental management measures and sampling results are detailed in Table 24.

Table 24: Summary of Performance

Aspect	Approval criteria / EIS prediction	Performance during the reporting period	Trend / key management implications	Implemented/ proposed management actions
Noise	EIS predictions are all below development consent criteria.	Quarter 4 monitoring has met the Development Consent Criteria.	Meets criteria.	None required.
Air quality	EIS predictions are all below development consent criteria.	Dust deposition results are within criteria of EPL, EIS and Development Consent. PM ₁₀ monitoring has not been undertaken.	Dust deposition has been consistent with EIS and previous Annual Review reporting. PM ₁₀ monitoring has not been undertaken.	None required. 2018 will be the first full year of monitoring.
Blasting	EIS predictions are all below development consent criteria.	All blasts in 2017 were within the Development Consent criteria.	Blast results continue to remain within approved criteria and EIS predictions.	None required.
Water Management	EIS predictions are all below development consent criteria.	No discharge during 2017	Surface water generally meets criteria. No discharge during 2017.	Groundwater assessment will be undertaken during the 2018 reporting period, subject to intersection of the water table.
Biodiversity	2014 EA Mod – The proposed modification would not result in any significant impacts on biodiversity on site and in surrounding bushland.	No additional impacts - no clearing.	Operating as per <i>Biodiversity and Rehabilitation Management Plan.</i>	None required.
Heritage	No predictions	No impacts	Continued to be no impacts	None required.

7 WATER MANAGEMENT

7.1 EIS Predictions

The predictive modelling within the Environmental Assessment (July 2014) pertains to the water balance for Jandra Quarry (**Table 25**). During the reporting period, the water available on site was all that was required for operations providing Holcim with the confidence in the water balance figures. There are no other predictive figures for surface water management.

	Current			Stage 1		
Summary Results	Dry Year	Mean Year	Wet Year	Dry Year	Mean Year	Wet Year
Total Runoff (ML/yr)	35	98	165	34	97	164
Total Demands (ML/yr) ¹	25.60	24.88	24.11	36.60	35.64	34.63
Stormwater Supplied (ML/yr)2	25.46	24.88	24.11	32.13	35.45	34.63
Total Storage Top Up (ML/yr)	0.13	0.00	0.00	4.46	0.19	0.00
% Demand Met	99%	100%	100%	88%	99%	100%
Spill Volume (ML/yr)	4	68	131	3	57	112

Table 25: Water Balance Modelling from Surface Water Management Plan

	Stage 2			Stage 3		
Summary Results	Dry Year	Mean Year	Wet Year	Dry Year	Mean Year	Wet Year
Total Runoff (ML/yr)	39	110	186	45	129	219
Total Demands (ML/yr)	36.42	35.47	34.46	34.60	33.74	32.82
Stormwater Supplied (ML/yr)	32.32	35.34	34,46	31.85	33.74	32.82
Total Storage Top Up (ML/yr)	4.09	0.13	0.00	2.75	0.00	0.00
% Demand Met	89%	100%	100%	92%	100%	100%
Spill Volume (ML/yr)	4	70	139	9	90	174

The Environmental Assessment (2014) stated with the implementation of surface water management measures included in the *Soil and Water Management Plan*, the EPL and this EA, the proposed modification would not result in any significant impacts on the downstream environments.

7.2 Approved Criteria

The site is required to monitor and record discharge events from the Main Dam offsite in accordance with the requirements listed in **Table 26** taken from the EPL.

Table 26: EPL Discharge Monitoring Requirements

Pollutant	Units of Measure	50 percentile concentration limit	90 percentile concentration limit	3DGM concentration limit	100 percentile concentration limit
pH	pH				6.5-8.5
Total suspended solids	miligrams per litre				50

POINT 1

Pollutant	Units of measure	Frequency	Sampling Method
pH	pH	Each overflow event	Grab sample
Total suspended solids	milligrams per litre	2 times daily during discharge	Grab sample
Turbidity	nephelometric turbidity units	2 times daily during discharge	Grab sample

7.3 Water Use and Storage

Effective control of erosion and sediment movement at the site is currently achieved via the following measures:

- Sedimentation basins;
- Wash off water collection and primary treatment systems;
- Minimisation of disturbed areas;
- Diversion of clean water from undisturbed areas around working areas;
- Temporary erosion and sediment controls prior to commencement of topsoil and overburden removal;
- Sequential clearing and rehabilitation of the quarry as extraction of material proceeds; and
- Twice yearly maintenance of erosion and sediment control structures to ensure their efficiency.

7.4 Surface Water Results

There was no discharge at site during 2017. A summary of the monthly water results are outlined in **Table 27**.

Date	рН	TSS (mg/L)	Result
11-Jan-17	8.0	9	Within Criteria
08-Feb-17	8.0	52	Outside criteria, but not a discharge result
10-Mar-17	7.4	284	Outside criteria, but not a discharge result
11-Apr-17	8.1	23	Within Criteria
09-May-17	8.2	48	Within Criteria
06-Jun-17	8.2	58	Outside criteria, but not a discharge result
03-Jul-17	8.3	67	Outside criteria, but not a discharge result
01-Aug-17	7.9	50	Within Criteria
29-Aug-17	8.4	20	Within Criteria
26-Sep-17	8.3	33	Within Criteria
24-Oct-17	7.8	111	Outside criteria, but not a discharge result
21-Nov-17	7.9	11	Within Criteria
19-Dec-17	7.5	21	Within Criteria

Table 27: Monthly surface water results

The pH results from the monthly sampling was slightly alkaline ranging from 7.4 to 8.3. There was a large variability in TSS results ranging from 9mg/L to 284mg/L. Results are heavily linked to rainfall events, with higher TSS levels often occurring following significant rainfall events.

Longterm Trends:

The results from 2015 to 2017 were reviewed for surface water. Results were similar over a long period with slightly alkaline pH and a large variability in TSS results. Although there was no discharge in 2017, there is a system in place at the site where samples are obtained prior to a discharge event, with the goal of containing water onsite if the water quality parameters are not within the EPL requirements.

Comparison to EIS Predictions:

The Environmental Assessment (2014) stated the increase in scale of the operations not result in any significant impacts on the downstream environments. With there being no discharge events during the Annual Review period and the site operating as per the *Soil and Water Management Plan*, Holcim consider this prediction has been met.

7.5 Groundwater Results

No groundwater monitoring was completed at Jandra during the Annual Review period.

7.5.1 Water Take

There is no groundwater extraction licences at Jandra Quarry, therefore there has been no water take.

8 REHABILITATION AND LANDSCAPE MANAGEMENT

8.1 Rehabilitation Performance during the Reporting Period

A summary of rehabilitation at Jandra Quarry is outlined in **Table 28**.

Guideline Requirement	Site Comment
	Rehabilitation of benches continued during the Annual Review period as per the <i>Biodiversity</i> <i>and Rehabilitation Management Plan</i> . There was approximately 0.2 ha of rehabilitation completed during the Annual Review period.
Extent of the operations and rehabilitation at completion of the reporting period	Quarry benches are landscaped and vegetated using native tree and understorey species, to minimise the visual impact of the quarry.
	The rehabilitation process includes placing approximately 1 metre of overburden on benches, followed by 300mm of topsoil. Tubestocking is the preferred rehabilitation method on benches.
Agreed post- rehabilitation land use	The <i>Biodiversity and Rehabilitation</i> <i>Management Plan</i> outlines the proposed rehabilitation at the site.
	The proposed final land use is native woodland.
Key rehabilitation performance indicators	Key performance indicators are outlined within the <i>Biodiversity and Rehabilitation Management</i> <i>Plan</i> . Rehabilitation inspections are completed by Holcim.
Renovation or removal of buildings	None during reporting period.
Any other Rehabilitation Taken including: Exploration activities; Infrastructure; Dams; and The installation or maintenance of fences, bunds and any other works.	No rehabilitation of exploration, infrastructure or dams undertaken during the Annual Review period.
Any rehabilitation areas which have received formal sign off from DRG	None.
Variations to activities undertaken to those proposed (including why there were variations and whether DRG was notified)	Rehabilitation completed as per the <i>Biodiversity</i> and <i>Rehabilitation Management Plan</i> .
Outcomes of trials, research projects and other initiatives	No trials.
Key issues that may affect successful rehabilitation	There are several potential issues including availability of material, seed stock, climatic events and rehabilitation methodology.

8.2 Summary of Current Rehabilitation and Disturbance

A summary of the rehabilitation and disturbance status is outlined in Table 29.

Table 29: Rehabilitation and Disturbance Status

Quarry Area Type	This Reporting Period (Actual)	Next Reporting Period (Forecast)
Quality Area Type	Current Annual Review Period (ha)	Next Annual Review Period (ha)
A. Total Quarry Footprint ₁	21.0	23.2
B. Total Active Disturbance ₂	19.6	21.1
C. Land Being Prepared for Rehabilitation ₃	0	0
D. Land Under Active Rehabilitation ₄	1.4	2.1
E. Completed Rehabilitation ₅	0	0

1 Total disturbance and rehabilitation.

2 Total disturbance within the Project Approval boundary

3 Rehabilitation that is being shaped in a phase of decommissioning, landform establishment and growth medium development.

- 4 rehabilitation under a phase of ecosystem and land use establishment or ecosystem and land use sustainability
- 5 This refers to rehabilitation that has been signed off from the DRG.

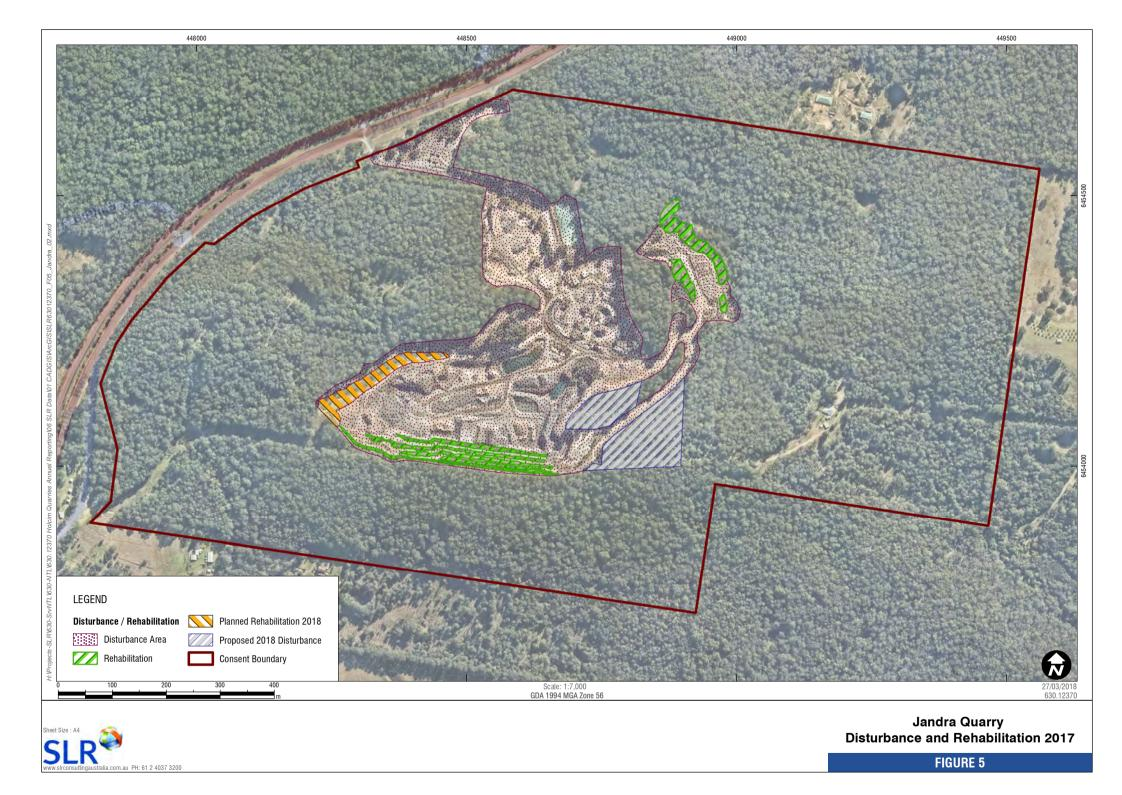
At the end of 2017 there was approximately 19.6 Ha of active disturbance and 1.4 Ha of active rehabilitation. There is proposed to be 2.2 Ha of additional disturbance in 2018 and 0.7 Ha of additional rehabilitation in 2018 at Jandra Quarry.

8.3 Actions for the next Reporting Period

The DPE 2015 Annual Review Guidelines require the Annual Review to outline the rehabilitation actions proposed during the next reporting period. These actions are detailed in **Table 30**.

Requirement	Site Comment
Describe the steps to be undertaken to progress agreement during next reporting period, where final rehabilitation outcomes have not yet been agreed between stakeholders	Rehabilitation to continue as per the <i>Biodiversity</i> and Rehabilitation Management Plan.
Outline proposed rehabilitation trials, research projects and other initiatives to be undertaken during next reporting period	No proposed rehabilitation trials.
Summary of rehabilitation activities proposed for next report period	There is planned to be the rehabilitation of the RL50 Northern Bench (0.3 ha).

The rehabilitation and disturbance areas at Jandra Quarry are outlined in Figure 5



9 COMMUNITY

9.1 Community Engagement Activities

Holcim has maintained community engagement measures during the reporting period by undertaking the following activities in accordance with Schedule 5, Condition 7 and 10 of the Development Consent:

- Maintenance of a website (containing publicly available documents);
- A telephone number, email and postal address (on the website) for community complaints and feedback;
- A copy of the Complaints Register is maintained on the company website; and
- All documents and items displayed on the website are regularly updated by Holcim staff.

9.2 Community Contributions

Holcim has provided discounted material to nearby neighbours during the Annual Review period. Sponsorships have also been provided to Riding for the Disabled and the local Archery Club.

9.3 Complaints

A review of the Holcim Safety, Health & Environment (SHE) reporting database (INX) did not identify any complaints from external stakeholders during the 2017 reporting period.

A link to all publicly listed information including complaints registers and contacts for locals in the community is attached below showing compliance with this condition.

http://www.holcim.com.au/about-us/community-link/jandra-quarry-possum-brush-taree-nsw.html

10 INDEPENDENT AUDIT

The site undertook an Independent Environmental Audit (IEA) in 2016 in accordance with the timeframes of the Development Consent. All actions raised in IEA have been undertaken in accordance with the recommendations made by GHD Consultants. All actions were closed out in 2016.

11 INCIDENTS AND NON-COMPLIANCE

Table 31 summarises the incidents and non - compliances at Jandra in 2017. It should be noted that the first three incidents/non – compliances have already been outlined within the letter from Holcim to the DPE dated 23 January 2018 responding to a Show Cause Notice.

Date	Incident/Non Compliance	Action/Comment
		As outlined in the 2016 Annual Review, the site commenced works to install a PM ₁₀ monitor in 2016 however, it was identified during an electrical hazards audit that the approved location would not meet Holcim's minimum Safety Health and Environment (SHE} electrical standards.
Until 13 May 2017 when PM ₁₀ monitoring commenced. Errors since monitoring commencement.	DA 213-10-99 (Mod 5) Condition 10 Schedule 3. PM_{10} monitoring only commenced in May 2017. Errors in data collection.	Several actions were required to meet these minimum safety standards. These actions have now been completed and the site commenced PM_{10} monitoring on 13 May 2017. Holcim is committed to providing a zero harm environment for its employees and worked effectively to eliminate the identified risk and enable monitoring to commence in a safe manner, as soon as practicable.
		Dust levels have been low, however it is noted that there have been errors in the monitoring methodology, including papers running longer than required and damaged papers. There is a commitment to improving data capture from the PM ₁₀ monitor in 2018.
Until 13 May 2017 when PM ₁₀ monitoring commenced. Errors since monitoring commencement.	DA 213-10-99 (Mod 5) Condition 12 Schedule 3. PM_{10} monitoring only commenced in May 2017. Errors in data collection.	Same action as above.
Until 13 May 2017 when PM ₁₀ monitoring commenced. Errors since monitoring commencement.	DA 213-10-99 (Mod 5) Condition 14 Schedule 3 PM ₁₀ monitoring only commenced in May 2017	Same action as above.

Table 31: Summary of Incidents and Non Compliances

Date	Incident/Non Compliance	Action/Comment
Until 13 May 2017 when PM ₁₀ monitoring commenced. Errors since monitoring commencement.	DA 213-10-99 (Mod 5) Condition 6 Schedule 5 Holcim did not notify the DPE within 7 days of the date of an incident/exceedance (relating to commencement of PM ₁₀ monitoring.	Holcim is not of the opinion that the failure to monitor outlined above resulted in an incident that has caused, or threatens to cause, material harm to the environment. Irrespective of this, Holcim worked to resolve the relevant procurement and safety issues as soon as practicable at the site to enable the necessary monitoring to be undertaken moving forward. Regardless, Holcim will review its procedure for reporting of incidents to ensure that, if any doubt exists regarding material harm, incidents are reported at the earliest opportunity to the Secretary.
Throughout period	DA 213-10-99 (Mod 5)	There is no blast fume protocol within the Jandra Quarry Blast Management Plan. The site currently uses the contractor's protocol. The Blast Management Plan will be updated to include a protocol.

12 ACTIVITIES TO BE COMPLETED IN THE NEXT REPORTING PERIOD

Holcim staff will undertake the following works and improvement measures and projects in 2018 to ensure compliance with the consent and to ensure that effective environmental management controls are in place and operating in accordance with the requirements of the Consent.

Improvement Measure	Activities
Progressive Rehabilitation	The site will continue to progressively rehabilitate available areas.
Desilting of the sites main process pond/sediment Basin	The site initiated an intensive campaign to dewater and desilt the main process pond/sediment basin. The benefits of this include greater free board management and increased water quality holdings.
Biodiversity	Weed spraying will continue at the site during the next reporting period. Quarterly inspections of the nest boxes by Holcim staff will continue to occur during next reporting period. Ecological pre-clearance surveys will be required in the next reporting period for vegetation clearing required to extend the eastern end of the approved extraction boundary. A feral animal assessment will be undertaken in the next reporting period to determine if there is a need for managing feral animals in the rehabilitation area and Biodiversity Offset Area. A feral animal control program will be completed if required. To date, Holcim employees have not reported any sightings of feral animals within these areas.

Table 32: Proposed Improvement Measures

13 REFERENCES

Department of Planning and Environment (2015) Jandra Quarry Project Approval (DA 213-10-99) - Notice of Modification

Holcim (2017) Jandra Quarry Annual Review 2016;

Holcim (2015) Environmental Management Plans

Holcim (2014) Jandra Quarry Environmental Assessment - Intensification in Production

Office of Environment and Heritage - Environment Protection Licence 2796

14 APPENDICES

APPENDIX 1 TRANSPORT SUMMARY



Jandra Quarry Transport 2017

rolume (1) 0 0 0 0 0 0 0 0 0 0 0 0 0 0 0 0 0 0 0	Truck Movements 36 38 0 0 51 36 23 36 41 41 12	Volume (1) 1057.88 1050.6 1128.94 0 0 1597.16 1104.21 554.82 1100.09 1315.58	Truck Movements 27 20 45 0 0 0 46 56 74	Volume (T) 819.51 569.48 1172.58 0 0 1415.87 1595.63	Truck Movements 0 33 31 28 31	Volume (T) 0 1022.5 940.3 772.1	Truck Movem ents 65 55 52 48 52	Volume (T) 2043.1 1688.3 1556.5 1336.74	Truck Movements 59 54 2	Volume (T) 1652.43 1570.08	Truck Movements	Volume (T) 103.72	Truck Movem ents 32	Volume (T)	Truck Movements	Volume (T)	Truck Movem ents	Volume (T)	Truck Movements	Volume (1)	Truck Movem ents	Volume (T)
0 0 0 0 0 622.22 610.14 751.29 887.6	36 34 38 0 0 0 51 36 23 34 41 12	1050.6 1128.94 0 0 1597.16 1104.21 634.82 1100.09	0 46 56	569 48 1172 58 0 0 1415 87 1595 63	31 28 31	940.3 772.1	48	1688.3 1556.5	59 54 2	1570.08	3	103.72	32	954.22								
0 0 0 0 0 622.22 610.14 751.29 887.6	34 38 0 51 36 23 23 34 41 12	1128.94 0 0 1597.16 1104.21 634.82 1100.09	0 46 56	1172.58 0 0 1415.87 1595.63	31 28 31	940.3 772.1	48	1556.5	54 2		0					914.82	0	0		1264.32	35	1020.92
0 622.22 610.14 751.29 867.6	38 0 51 36 23 34 41 12	0 0 1597.16 1104.21 634.82 1100.09	0 46 56	0 0 1415.87 1595.63	31 28 31	940.3 772.1	48		2			0	48	1365.01	0	0	0	0	47	1086.62	0	0
0 622.22 610.14 751.29 867.6	0 0 51 36 23 34 41 12	0 1597.16 1104.21 634.82 1100.09	0 46 56	0 1415.87 1595.63	28 31	772.1		1336.74		65.08	50	1580.24	44	1361.3	0	0	58	1817.64	31	921.23	0	0
0 622.22 610.14 751.29 867.6	0 51 36 23 34 41 12	1104.21 634.82 1100.09	0 46 56 74	1595.63	31		F 0		0	0	42	1284.39	35	1032.74	28	863.76	67	2024.42	0	0	15	467.56
0 622.22 610.14 751.29 867.6	51 36 23 34 41 12	1104.21 634.82 1100.09	46 56 74	1595.63				1622.76	57	1772.29	58	1512.05	12	390.9	30	873.34	37	1138.34	0	0	0	0
0 622.22 610.14 751.29 867.6	36 23 34 41 12	634.82 1100.09	56 74			892.49	0	0	84	2490.51	58	1657.44	0	0	17	520.2	29	882.35	30	742.48	130	3325.96
610.14 751.29 867.6	23 34 41 12	1100.09	74		19	627.22	0	0	90	2539.82	46	1292.91	57	1635.66	22	602.28	0	0	41	872.46	32	873.18
610.14 751.29 867.6	34 41 12			1801.7	0	0	58	1710.95	39	1196.34	0	0	38	1139.96	25	706.9	0	0	12	204.88	49	1602.76
751.29 867.6	41 12	1015.00	45	1145.14	0	0	65	1969.58	8	222.18	0	0	22	667.56	0	0	34	982.74	34	739.4	0	0
867.6	12		33	1017.2	37	1189.62	55	1688.88	0	0	48	1348.02	37	1151.82	0	0	39	1084.22	37	888.04	0	
		397.56	1	12.06	72	2048.14	50	1567.74	0	0	54	1651.47	34	1005.38	25	722.58	38	1000.52	0	0	46	1158.08
435.55	0	0	0	0	63	1645.81	63	1870.2	0	0	43	1277.46	0	0	55	1431.9	29	820.04	0	0	34	910.74
0	52	1517.82	29	895.16	28	787.2	2	66.8	11	362.62	51	1556.18	0	0	40	1244.64	53	1353.32	25	717.7	27	803.24
	44	1384.43	25	735.28	0	0	0	0	31	991.14	54	1685.65	30	871.96	31	901.34	3	103.3	28	906.08	40	1106.45
0	53	1550.29	11	397.66	0	0	49	1376.76	49	1550.26	0	0	30	773.18	43	925.96	0	0	70	2074.78	39	1141.16
621.36	50	1537.05	7	230.2	0	0	53	1550.54	53	1597.59	0	0	36	1126.84	0	0	39	1055.8	78	1893.16	2	15.18
723.29	52	1520.28	18	507.48	0	0	66	1913.26	20	652.24	45	1462.14	37	1110.42	0	0	69	1602.48	57	1555	0	0
989.35	0	0	0	0	15	428.12	86	2549.04		0	51	1653.26	24	604.4	60	1155.06	74	1652.32	0	0	26	636.26
777.78	0	0	0	0	32	970.8	44	1388.17	33	1045.54	34	1070.76	0	0	54	1178.66	64	1519.6	0	0	27	746.96
1027.17	47	1482.43	31	1014.98	41	1220.48	0	0	57	1350.88	31	887.34	0	0	53	1215	27	859.98	60	1433.7	25	789.8
0	66	1986.51	42	1269.94	39	1105.32	0	0	47	1383.99	33	925.98	37	1058.68	74	2029.52	0	0	57	1676.24	10	276.48
0	67	2125.67	45	1404.37	0	0	45	1412.52	47	1700.6	6	76.4	30	885.52	75	2297.42	0	0	76	2011.98	0	0
1092.86	66	2121.78	27	889.98	0	0	49	1362.88	91	1773.71	0	0	38	1039.8	0	0	30	828.69	64	1535.34	0	0
1174.04	52	1637.41	14	398.94	0	0	53	1691.3	0	0	60	1793.74	43	1165.56	0	0	49	1094.32	54	1441.46	0	0
634.38	0	0	0	0	0	0	47	1414.86	0	0	43	1337.94	37	902.34	115	3248.04	53	1380.08	0	0	0	0
0	0	0	0	0	46	1240.4	53	1634.96	51	1582.18	19	592.82	0	0	107	2721.12	61	1682.54	0	0	0	0
0	29	929.6	32	975.66	49	1340.23	3	99.68	67	2080.11	34	1116.06	0	0	79	2094.51	62	1231.4	46	1315.34	0	
0	22	677.54	63	1652.8	32	1003.62	0	0	28	825.78	43	1313.62	20	518.7	95	2545.26	0	0	67	1837.22	0	0
0	0	0	50	1384.07	0	0	38	1222.68	17	564.8	0	0	23	608.38	71	2320.54	0	0	59	1782.62	0	0
927.68	0	0	26	678.72	0	0	69	2130.3	31	943.38	0	0	41	1052	0	0	0	1038.3	49	1548.78	0	0
960.39	0	0	14	438.06	0	0	80	2337.98	0	0	33	1047.59	40	1230.97	0	0	63	1528.08	0	0	0	0
12215.1	905	27857.95	781	22422.49	596	17234.35	1300	39206.48	1026	29913.55	937	28227.18	825	23553.3	1131	30512.85	978	26680.48	1072	28448.83	537	14874.73
	62495.54 0	Q2 = 86354.38	Q3 = 82	293.33 Q	4 = 70004.04)																	
1221																						

APPENDIX 2 QUARTERLY NOISE MONITORING

Quarterly Noise Monitoring Assessment

Jandra Quarry, March 2017.



Prepared for : VGT Pty Limited (on behalf of Holcim Pty Ltd) April 2017

Document Information

Quarterly Noise Monitoring Assessment

Jandra Quarry, Possum Brush, NSW

March 2017

Prepared for: VGT Pty Limited (on behalf of Holcim Pty Ltd)

Prepared by: Muller Acoustic Consulting Pty Ltd PO Box 262, Newcastle NSW 2300 ABN: 36 602 225 132 P: +61 2 4920 1833 www.mulleracoustic.com

Document ID	Status	Date	Prepared By	Signed	Reviewed By	Signed	
MAC160381RP2	Final	13 April 2017	Robin Heaton	Robin Heaton	Oliver Muller	al	

DISCLAIMER

All documents produced by Muller Acoustic Consulting Pty Ltd (MAC) are prepared for a particular client's requirements and are based on a specific scope, circumstances and limitations derived between MAC and the client. Information and/or report(s) prepared by MAC may not be suitable for uses other than the original intended objective. No parties other than the client should use or reproduce any information and/or report(s) without obtaining permission from MAC. Any information and/or documents prepared by MAC is not to be reproduced, presented or reviewed except in full.



CONTENTS

1		INTRODUCTION	5
2		NOISE CRITERIA	.7
3		METHODOLOGY	.9
	3.1	LOCALITY	.9
	3.2	2 NOISE MONITORING LOCATIONS	.9
	3.3	3 ASSESSMENT METHODOLOGY	.9
4		RESULTS	13
	4.1	ASSESSMENT RESULTS - LOCATION M1	13
	4.2	2 ASSESSMENT RESULTS - LOCATION M2	14
	4.3	ASSESSMENT RESULTS – LOCATION M3	15
5		NOISE COMPLIANCE ASSESSMENT	17
6		CONCLUSION	19
A	PPEI	NDIX A - GLOSSARY OF TERMS	21



This page has been intentionally left blank



1 Introduction

Muller Acoustic Consulting Pty Ltd (MAC) has been commissioned by VGT Pty Limited (VGT) on behalf of Holcim Pty Ltd (Holcim) to complete a Noise Monitoring Assessment (NMA) for the March 2017 quarter for Jandra Quarry ('the quarry'), Possum Brush, NSW.

The monitoring has been conducted in accordance with the Jandra Noise Management Plan and in general accordance with Conditions L4.2 to L4.8 of the EPL #2796 (EPL); at three representative monitoring locations. This assessment has been undertaken during Quarter 1, 2017 and forms part of the annual noise monitoring program to address conditions of the EPL.

The assessment has been conducted in accordance with the following documents:

- NSW Environment Protection Authority (EPA), Industrial Noise Policy (INP), 2000;
- Environment Protection Licence EPL #2796; and
- Standards Australia AS 1055.1:1997 Acoustics Description and measurement of environmental noise - General Procedures.

A glossary of terms, definitions and abbreviations used in this report is provided in Appendix A.



This page has been intentionally left blank



2 Noise Criteria

Schedule 3, Section 1 of the Jandra Quarry Conditions of Consent, first approved on 30 March 2000 and modified on 13 March 2015, outlines the applicable noise criteria for residential receivers R1 - R7 surrounding the quarry site. Schedule 3 presents noise criteria which are applicable for two different operational activities undertaken onsite.

The first set of criteria (presented in Table 2 of the consent) are applicable when the site undertakes quarrying operations during the hours of 6am to 10pm.

The second set of criteria (presented in Table 3 of the consent) are applicable to 24 hour operations when quarrying operations and asphalt production occur simultaneously.

Furthermore, Section 5 of the Jandra Noise and Blasting Management Plan (NBMP) outlines that noise criteria do not apply at R1, R3, R8 - R10. Section 5 of the NBMP states:

- 'Holcim has executed a negotiated agreement with the property owner of R1 which excludes this receptor from the approved noise criteria';
- 'R3 is not included in the approved noise criteria as this receiver represented road noise and the EA concluded that road noise impacts as a consequence of the development were below guideline thresholds and didn't warrant further assessment'; and
- *Receivers R8, R9 & R10 are Holcim owned residences and the approved criteria only apply to privately owned land'.*

Table 1 presents the criteria for each of the receivers R1 – R10 as outlined in the Conditions of Consent for both quarry operation and combined quarry and asphalt production operations taking into account notes outlined in the NBMP.



Table 1 Noise Criteria										
	Quarry Op	perations	Quarry Operations and A	Asphalt Plant Production						
Location	6am – 10pm	6am – 10pm	10pm – 6am	10pm – 6am						
	LAeq(15min)	LAeq(15min)	LAeq(15min)	LA1(1min)						
R1 ^{1,2}	46	48	46	51						
R2	36	40	35	48						
$R3^{1, 2}$	N/A	N/A	N/A	N/A						
R4	36	40	39	51						
R5	40	41	39	51						
R6	36	40	35	48						
R7	35	36	35	48						
$R8^{1,2}$	N/A	N/A	N/A	N/A						
$R9^{1,2}$	N/A	N/A	N/A	N/A						
R10 ^{1, 2}	N/A	N/A	N/A	N/A						

Note 1: Noise criteria are not applicable to these receivers as per Section 4 of the NBMP.

Note 2: Either quarry owned or excluded from the assessment as per Section 4 of the NBMP.



3 Methodology

3.1 Locality

The quarry is located in Possum Brush, NSW approximately 16km south of Taree, NSW. Receivers in the locality surrounding the quarry are primarily rural/residential. The Pacific Highway is situated to the west of the site, with highway traffic a dominant noise source at all assessed receivers. To the east, the quarry is bounded by rural properties with noise from Tuncurry Road dominating the acoustic environment. The monitoring locations with respect to the quarry and assessed receivers are presented in the locality plan shown in **Figure 1**.

3.2 Noise Monitoring Locations

Three monitoring locations have been selected as part of the NMA and in accordance with the NBMP. M1 is located adjacent to R1 to the north of the quarry and is used as a reference location for the northern catchment. It is noted that this assessment location has a negotiated agreement with Holcim, hence noise criteria are not mandatory. M2 is representative of receivers R2, R6 and R7, to the east of the quarry and M3 is situated to the west of the quarry and is representative of receivers R4 and R5.

3.3 Assessment Methodology

The attended noise surveys were conducted in general accordance with the procedures described in Australian Standard AS 1055-1997, "Acoustics - Description and Measurement of Environmental Noise" and the EPL. The measurements were carried out using Svantek Type 1, 977 noise analyser on Thursday 30 March 2017 and Friday 31 March 2017. The acoustic instrumentation used carries current NATA calibration and complies with AS IEC 61672.1-2004-Electroacoustics - Sound level meters - Specifications. Calibration of all instrumentation was checked prior to and following measurements. Drift in calibration did not exceed ±0.5dBA.

Noise measurements were of 15 minutes in duration and where possible, throughout each survey the operator quantified the contribution of each significant noise source. One measurement was conducted at each of the monitoring locations during the day monitoring period. Although the site was not undertaking Asphalt batching, evening and night measurements were undertaken for completeness. However due to the unprecedented April 2017 rainfall during the evening and night, measurements could not be completed at M1 and M3 during the evening period and all locations (M1 – M3) during the night period. An additional round of noise measurements was undertaken during the night/morning shoulder period (5.45am to 7.00am).



Extraneous noise sources were excluded from the analysis to calculate the LAeq(15min) quarry noise contribution for comparison against the relevant EPL criteria (criteria). In the event of quarry attributed noise being above criteria, prevailing meteorological conditions for the monitoring period were sourced from Taree airport's meteorological station and analysed in accordance with Appendix E4 of the INP to determine the stability category present at the time of each attended measurement.

The meteorological analysis has been completed to determine applicability of results in accordance with Condition L4.5 of the EPL. Results obtained during non-prevailing meteorological conditions (ie F Class Stability in conjunction with a 2m/s drainage wind or a G Class Stability) are considered not applicable against the EPL criteria.



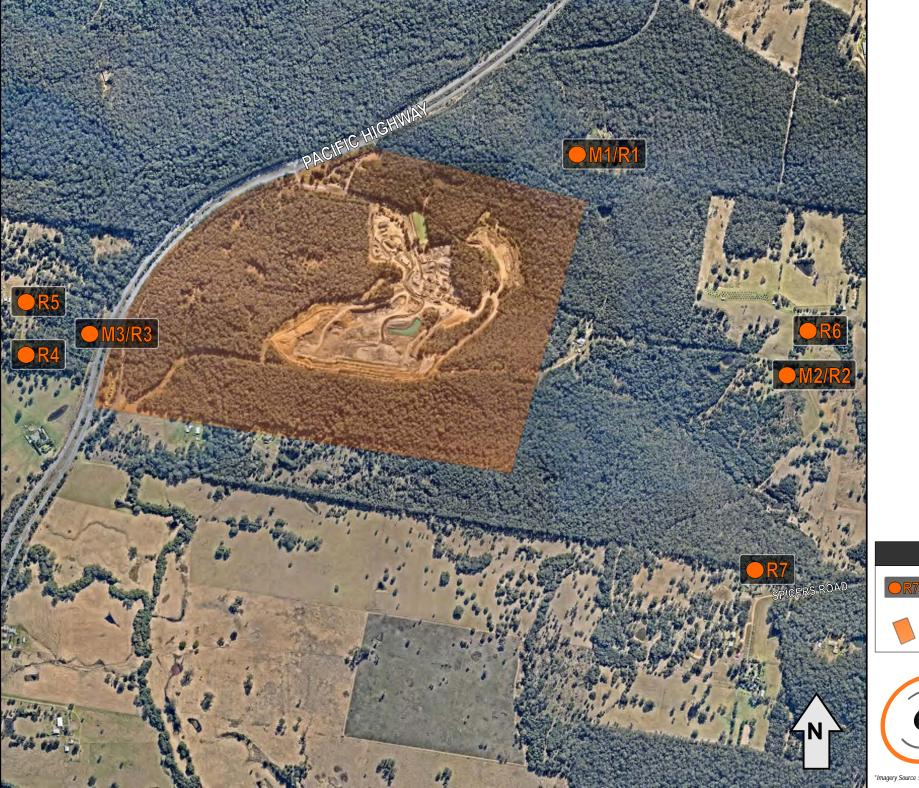
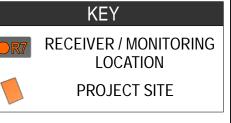


FIGURE 1







*Imagery Source : nearmap

This page has been intentionally left blank



4 Results

4.1 Assessment Results - Location M1

The monitored noise level contributions and observed meteorological conditions for each assessment period at location M1 for Friday 31 March 2017 are presented in **Table 2**.

Table 2 Operator-Attended Noise Survey Results – Location M1							
Date	Time (hrs)	Descriptor (dBA re 20 µPa)			- Meteorology	Description and SPL, dBA	
		LAmax	LAeq	LA90			
						Leaves Rustling 46 – 48	
	0.50		46	43	Dir: Westerly	Insects 43 – 45	
31/03/2017	8:56	54			Wind Speed: 0.5m/s	Highway traffic 45 – 48	
	(Day)				Rain: Nil	Quarry Bang 47	
						Faint Engine Revs at Site 37	
	Jand	ra Quarry L	Aeq(15min)	Contributio	on	37	
		56	44	42		Highway Traffic 44 - 46	
	6:40				Dir: Westerly Wind Speed: 0.4m/s Rain: Nil	Insects and Frogs 42 - 45	
01/00/0017	(Night /					Quarry Hum 36 - 41	
31/03/2017	Morning					Leaves Rustling and	
	Shoulder)					Dripping 40 - 48	
						Aircraft Overhead 44 - 47	
	Jand	36					



4.2 Assessment Results - Location M2

The monitored noise level contributions and observed meteorological conditions for each assessment period at location M2 for Thursday 30 March and Friday 31 March 2017 are presented in **Table 3**.

T:	Descriptor (dBA re 20 µPa)				Description and SPL,	
Time (hrs)	LAmax	LAmax LAeq LA90		Meteorology	dBA	
8:06 (Day)	72	Dir: Westerly 72 47 39 Wind Speed: 0.5m/s Rain: Nil		Wind Speed: 0.5m/s	Aircraft Noise 46 - 49 Insects 42 - 47 Traffic Hum 42 - 47 Passing Car 56 - 70	
Jandra Quarry LAeq(15min) Contribution						
18:33)/03/2017 58 40 33 (Evening)		Dir: Northerly Wind Speed: 0.1m/s Rain: Nil	Insects 36 - 43 Traffic Hum 37 - 40 Birds 41 - 52 Leaves Rustling 42 - 4			
Jar	dra Quarry	LAeq(15mi	n) Contributi	on	Quarry Inaudible	
5:37 Dir: Westerly /03/2017 (Morning 59 49 44 Wind Speed: 1.0m shoulder) Rain: Nil		Wind Speed: 1.0m/s	Insects 47 - 53 Traffic Hum 44 - 51 Leaves Dripping 45 - 5 Leaves Rustling 44 - 44			
	(Day) Jan 18:33 (Evening) Jan 5:37 (Morning	8:06 (Day) Jandra Quarry 18:33 (Evening) 5:37 (Morning 59	8:06 (Day) Jandra Quarry LAeq(15mi 18:33 (Evening) Jandra Quarry LAeq(15mi 5:37 (Morning 59 49	8:06 (Day) 72 47 39 Jandra Quarry LAeq(15min) Contributi 18:33 (Evening) 58 40 33 Jandra Quarry LAeq(15min) Contributi 5:37 (Morning 59 49 44	8:06 (Day)724739Dir: Westerly Wind Speed: 0.5m/s Rain: NilJandra Quarry LAeq(15min) ContributionJandra Quarry LAeq(15min) ContributionDir: Northerly Wind Speed: 0.1m/s Rain: Nil18:33 (Evening)584033Dir: Northerly Wind Speed: 0.1m/s Rain: NilJandra Quarry LAeq(15min) ContributionDir: Northerly Wind Speed: 0.1m/s Rain: Nil5:37594944(Morning594944	



4.3 Assessment Results - Location M3

The monitored noise level contributions and observed meteorological conditions for each assessment period at location M3 for Friday 31 March 2017 are presented in **Table 4**.

Table 4 Operator-Attended Noise Survey Results – Location M3						
Date	Time (hrs)	Descriptor (dBA re 20 µPa)			Meteorology	Description and SPL, dBA
Date		LAmax	LAeq	LA90	Weteerology	
	8:34	74	50	46	Dir: Westerly	Leaves Rustling 46 - 50
31/03/2017					Wind Speed: 0. 3m/s	Leaves Dripping 45 - 48
	(Day)				Rain: Nil	Highway traffic 48 - 60
Jandra Quarry LAeq(15min) Contribution						Quarry Inaudible
	6:06		50	45	Dir: Westerly	Insects 45 - 48
31/03/2017	(Night /	60			Wind Speed: m/s	Highway Traffic 46 - 60
51/03/2017	Morning				Rain: Nil	Birds 46 - 50
	Shoulder)				Rain. Nii	Birds 40 - 50
Jandra Quarry LAeq(15min) Contribution						Quarry Inaudible



This page has been intentionally left blank



5 Noise Compliance Assessment

The compliance assessment for each residential receiver R2, R4, R5, R6 and R7 are presented in **Table 5** to **Table 7** for day, evening and night assessment periods.

Table 5 Daytime Noise Compliance Assessment						
Receiver	Quarry Noise	Quarrying Noise		Quarrying & Asphalt		
	Contribution	Criteria	Compliant	Production Criteria	Compliant	
No. —	LAeq(15min)	LAeq(15min)		LAeq(15min)	—	
R2	Nil	36	\checkmark	40	\checkmark	
R4	Nil	36	\checkmark	40	\checkmark	
R5	Nil	40	\checkmark	41	\checkmark	
R6	Nil	36	\checkmark	40	\checkmark	
R7	Nil	35	\checkmark	36	\checkmark	

Table 6 Evening Noise Compliance Assessment						
Dessiver	Quarry Noise	Quarrying Noise		Quarrying & Asphalt		
Receiver	Contribution	Criteria	Compliant	Production Criteria	Compliant	
No. —	LAeq(15min)	LAeq(15min)		LAeq(15min)		
R2	Nil	36	√	40	\checkmark	
R4	Nil	36	\checkmark	40	\checkmark	
R5	Nil	40	\checkmark	41	\checkmark	
R6	Nil	36	\checkmark	40	\checkmark	
R7	Nil	35	\checkmark	36	\checkmark	

Table 7 N	Table 7 Night-time Noise Compliance Assessment							
Receiver	Quarry Noise	Quarrying & Asphalt		Quarry Noise	Quarrying & Asphalt			
	Contribution	Production Criteria	Compliant	Contribution	Production Criteria	Compliant		
No	LAeq(15min)	LAeq(15min)		LA1(1min)	LA1(1min)			
R2	Nil	35	\checkmark	Nil	48	\checkmark		
R4	Nil	39	\checkmark	Nil	51	\checkmark		
R5	Nil	39	\checkmark	Nil	51	\checkmark		
R6	Nil	35	\checkmark	Nil	48	\checkmark		
R7	Nil	35	\checkmark	Nil	48	\checkmark		



This page has been intentionally left blank



6 Conclusion

Muller Acoustic Consulting Pty Ltd (MAC) has completed a noise monitoring assessment for VGT Pty Ltd on behalf of Holcim Pty Ltd at the Jandra Quarry, Possum Brush, NSW. The assessment was completed to assess the quarry's compliance with the relevant criteria outlined in their EPL (EPL#2796) for several residential receivers surrounding the quarry.

Attended noise monitoring was undertaken on Thursday 30 March 2017 and Friday 31 March 2017 at representative monitoring locations with quarry noise contributions compared against the relevant criteria. The assessment has identified that noise emissions generated by Jandra Quarry comply with relevant statutory noise criteria specified in the conditions of consent at all assessed residential receivers.



This page has been intentionally left blank



Appendix A - Glossary of Terms



 Table A1 provides a number of technical terms have been used in this report.

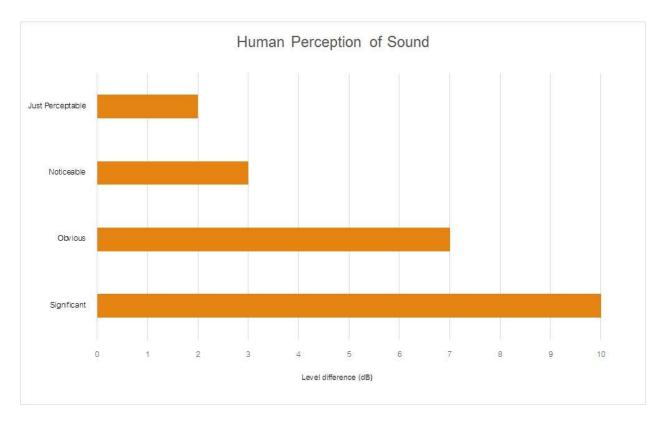
Term	Description
1/3 Octave	Single octave bands divided into three parts
Octave	A division of the frequency range into bands, the upper frequency limit of each band being twice
	the lower frequency limit.
ABL	Assessment Background Level (ABL) is defined in the INP as a single figure background level for
	each assessment period (day, evening and night). It is the tenth percentile of the measured LA90
	statistical noise levels.
Adverse Weather	Weather effects that enhance noise (that is, wind and temperature inversions) that occur at a site
	for a significant period of time (that is, wind occurring more than 30% of the time in any
	assessment period in any season and/or temperature inversions occurring more than 30% of the
	nights in winter).
Ambient Noise	The noise associated with a given environment. Typically a composite of sounds from many
	sources located both near and far where no particular sound is dominant.
A Weighting	A standard weighting of the audible frequencies designed to reflect the response of the human
	ear to noise.
dBA	Noise is measured in units called decibels (dB). There are several scales for describing noise, the
	most common being the 'A-weighted' scale. This attempts to closely approximate the frequency
	response of the human ear.
dB(Z), dB(L)	Decibels Linear or decibels Z-weighted.
Hertz (Hz)	The measure of frequency of sound wave oscillations per second - 1 oscillation per second
	equals 1 hertz.
LA10	A noise level which is exceeded 10 % of the time. It is approximately equivalent to the average of
	maximum noise levels.
LA90	Commonly referred to as the background noise, this is the level exceeded 90 % of the time.
LAeq	The summation of noise over a selected period of time. It is the energy average noise from a
	source, and is the equivalent continuous sound pressure level over a given period.
LAmax	The maximum root mean squared (rms) sound pressure level received at the microphone during a
	measuring interval.
RBL	The Rating Background Level (RBL) is an overall single figure background level representing
	each assessment period over the whole monitoring period. The RBL is used to determine the
	intrusiveness criteria for noise assessment purposes and is the median of the ABL's.
Sound power level (LW)	This is a measure of the total power radiated by a source. The sound power of a source is a
	fundamental location of the source and is independent of the surrounding environment. Or a
	measure of the energy emitted from a source as sound and is given by :
	= 10.log10 (W/Wo)
	Where : W is the sound power in watts and Wo is the sound reference power at 10-12 watts.



Table A2 Common Noise Sources and Their Typical Sound Pressure Levels (SPL), dBA				
Source	Typical Sound Level			
Threshold of pain	140			
Jet engine	130			
Hydraulic hammer	120			
Chainsaw	110			
Industrial workshop	100			
Lawn-mower (operator position)	90			
Heavy traffic (footpath)	80			
Elevated speech	70			
Typical conversation	60			
Ambient suburban environment	40			
Ambient rural environment	30			
Bedroom (night with windows closed)	20			
Threshold of hearing	0			

 Table A2 provides a list of common noise sources and their typical sound level.







Muller Acoustic Consulting Pty Ltd PO Box 262, Newcastle NSW 2300 ABN: 36 602 225 132 P: +61 2 4920 1833 www.mulleracoustic.com



Quarterly Noise Monitoring Assessment

Jandra Quarry, June 2017



Prepared for : VGT Pty Ltd (on behalf of Holcim Pty Ltd) July 2017

Document Information

Quarterly Noise Monitoring Assessment

Jandra Quarry, Possum Brush, NSW

June 2017

Prepared for: VGT Pty Limited (on behalf of Holcim Pty Ltd)

Prepared by: Muller Acoustic Consulting Pty Ltd PO Box 262, Newcastle NSW 2300 ABN: 36 602 225 132 P: +61 2 4920 1833 www.mulleracoustic.com

Document ID	Status	Date Prepared By		Signed	Reviewed By	Signed
MAC160381RP3	Final	13 July 2017	Robin Heaton	Roben Heaton	Oliver Muller	al

DISCLAIMER

All documents produced by Muller Acoustic Consulting Pty Ltd (MAC) are prepared for a particular client's requirements and are based on a specific scope, circumstances and limitations derived between MAC and the client. Information and/or report(s) prepared by MAC may not be suitable for uses other than the original intended objective. No parties other than the client should use or reproduce any information and/or report(s) without obtaining permission from MAC. Any information and/or documents prepared by MAC is not to be reproduced, presented or reviewed except in full.



CONTENTS

1		INTRODUCTION	5
2		NOISE CRITERIA	7
3		METHODOLOGY	9
	3.1	LOCALITY	9
	3.2	NOISE MONITORING LOCATIONS	9
	3.3	ASSESSMENT METHODOLOGY	9
4		RESULTS	. 11
	4.1	ASSESSMENT RESULTS - LOCATION M1	. 11
	4.2	ASSESSMENT RESULTS - LOCATION M2	. 12
	4.3	ASSESSMENT RESULTS - LOCATION M3	. 13
5		NOISE COMPLIANCE ASSESSMENT	. 15
6		DISCUSSION	. 17
	6.1	DISCUSSION OF RESULTS - LOCATION M1	. 17
	6.2	DISCUSSION OF RESULTS - LOCATION M2	. 17
	6.3	DISCUSSION OF RESULTS - LOCATION M3	. 17
7		CONCLUSION	. 19

APPENDIX A - GLOSSARY OF TERMS





1 Introduction

Muller Acoustic Consulting Pty Ltd (MAC) has been commissioned by VGT Pty Limited (VGT) on behalf of Holcim Pty Ltd (Holcim) to complete a Noise Monitoring Assessment (NMA) for the June 2017 quarter for Jandra Quarry ('the quarry'), Possum Brush, NSW.

The monitoring has been conducted in accordance with the Jandra Noise Management Plan and in general accordance with Conditions L4.2 to L4.8 of the EPL #2796 (EPL); at three representative monitoring locations. This assessment has been undertaken during Quarter 2, 2017 and forms part of the annual noise monitoring program to address conditions of the EPL.

The assessment has been conducted in accordance with the following documents:

- NSW Environment Protection Authority (EPA), Industrial Noise Policy (INP), 2000;
- Environment Protection Licence EPL #2796; and
- Standards Australia AS 1055.1:1997 Acoustics Description and measurement of environmental noise - General Procedures.

A glossary of terms, definitions and abbreviations used in this report is provided in Appendix A.





2 Noise Criteria

Schedule 3, Section 1 of the Jandra Quarry Conditions of Consent, first approved on 30 March 2000 and modified on 13 March 2015, outlines the applicable noise criteria for residential receivers R1 - R7 surrounding the quarry site. Schedule 3 presents noise criteria which are applicable for two different operational activities undertaken onsite.

The first set of criteria (presented in Table 2 of the consent) are applicable when the site undertakes quarrying operations during the hours of 6am to 10pm.

The second set of criteria (presented in Table 3 of the consent) are applicable to 24 hour operations when quarrying operations and asphalt production occur simultaneously.

Furthermore, Section 5 of the Jandra Noise and Blasting Management Plan (NBMP) outlines that noise criteria do not apply at R1, R3, R8 - R10. Section 5 of the NBMP states:

- 'Holcim has executed a negotiated agreement with the property owner of R1 which excludes this receptor from the approved noise criteria';
- 'R3 is not included in the approved noise criteria as this receiver represented road noise and the EA concluded that road noise impacts as a consequence of the development were below guideline thresholds and didn't warrant further assessment'; and
- Receivers R8, R9 & R10 are Holcim owned residences and the approved criteria only apply to privately owned land'.



 Table 1 presents the criteria for each of the receivers R1 – R10 as outlined in the Conditions of Consent

 for both quarry operation and combined quarry and asphalt production operations.

Table 1 Noise Criteria							
	Quarry Operations	Quarry Operations and Asphalt Plant Production					
Location	6am – 10pm	6am – 10pm	10pm – 6am	10pm – 6am			
	LAeq(15min)	LAeq(15min)	LAeq(15min)	LA1(1min)			
R1 ^{1,2}	46	48	46	51			
R2	36	40	35	48			
R3 ^{1, 2}	N/A	N/A	N/A	N/A			
R4	36	40	39	51			
R5	40	41	39	51			
R6	36	40	35	48			
R7	35	36	35	48			
<i>R8</i> ^{1, 2}	N/A	N/A	N/A	N/A			
$R9^{1, 2}$	N/A	N/A	N/A	N/A			
R10 ^{1, 2}	N/A	N/A	N/A	N/A			

Note 1: Noise criteria are not applicable to these receivers as per Section 5 of the NBMP.

Note 2: Either quarry owned or excluded from the assessment as per Section 5 of the NBMP.



3 Methodology

3.1 Locality

The quarry is located in Possum Brush, NSW approximately 16km south of Taree, NSW. Receivers in the locality surrounding the quarry are primarily rural/residential. The Pacific Highway is situated to the west of the site, with highway traffic a dominant noise source at all assessed receivers. To the east, the quarry is bounded by rural properties with noise from Tuncurry Road dominating the acoustic environment. The monitoring locations with respect to the quarry and assessed receivers are presented in the locality plan shown in **Figure 1**.

3.2 Noise Monitoring Locations

Three monitoring locations have been selected as part of the NMA and in accordance with the NBMP. M1 is located adjacent to R1 to the north of the quarry and is used as a reference location for the northern catchment. It is noted that this assessment location has a negotiated agreement with Holcim, hence noise criteria are not mandatory. M2 is representative of receivers R2, R6 and R7, to the east of the quarry and M3 is situated to the west of the quarry and is representative of receivers R4 and R5.

3.3 Assessment Methodology

The attended noise surveys were conducted in general accordance with the procedures described in Australian Standard AS 1055-1997, "Acoustics - Description and Measurement of Environmental Noise" and the EPL. The measurements were carried out using Svantek Type 1, 971 noise analyser on Tuesday 27 June 2017 and Wednesday 28 June 2017. The acoustic instrumentation used carries current NATA calibration and complies with AS IEC 61672.1-2004-Electroacoustics - Sound level meters - Specifications. Calibration of all instrumentation was checked prior to and following measurements. Drift in calibration did not exceed ±0.5dBA.

Noise measurements were of 15 minutes in duration and where possible, throughout each survey the operator quantified the contribution of each significant noise source. One measurement was conducted at each of the monitoring locations during the day monitoring period. Although the site was not undertaking Asphalting, evening measurements were undertaken for completeness. An additional round of noise measurements were completed during the night/morning shoulder period.



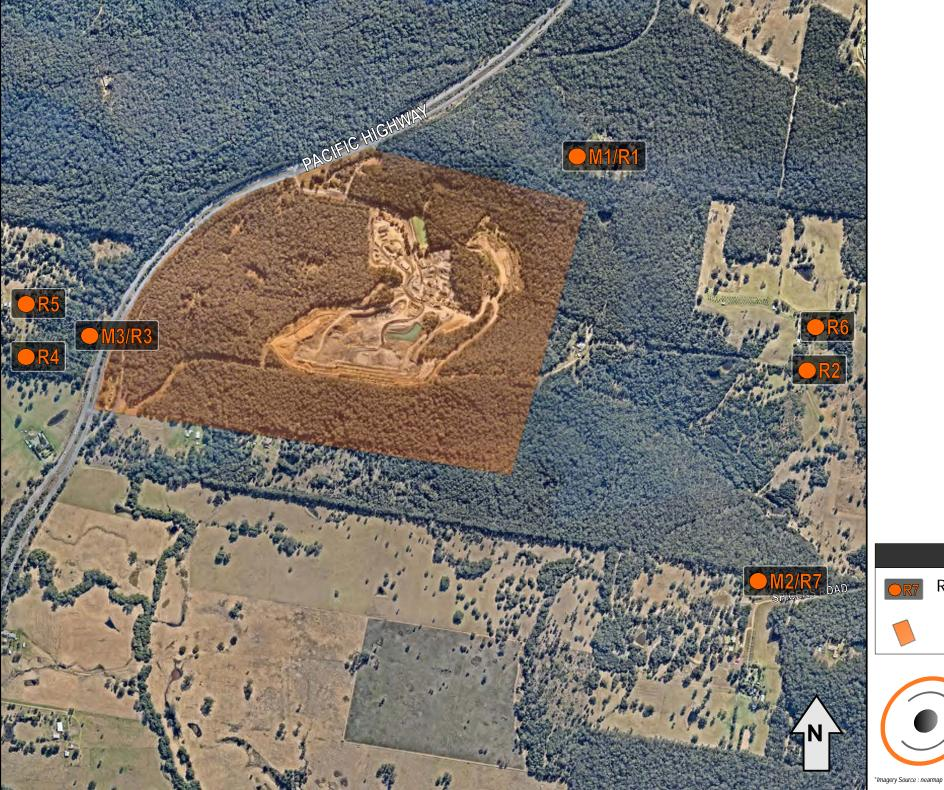
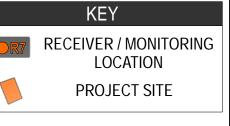


FIGURE 1

LOCALITY PLAN REF: MAC160381 300m





4 Results

4.1 Assessment Results - Location M1

The monitored noise level contributions and observed meteorological conditions for each assessment period at location M1 for Tuesday 27 June 2017 and Wednesday 28 June 2017 are presented in **Table 2**.

Table 2 Operator-Attended Noise Survey Results – Location M1							
Date	Time (hre)	Descript	or (dBA re	20 µPa)	Matagralagy	Description and SPL,	
Date	Time (hrs)	LAmax	LAeq	LA90	Meteorology	dBA	
						Highway traffic 42-47	
	09:23				Dir: W	Birds 34-45	
28/6/17		60	44	41	Wind Speed: 0.1 m/s	Insects <32	
	(Day)				Rain: Nil	Aircraft 39-58	
						Quarry Operations 31-36	
	33						
27/6/17	19:00 (Evening)	57	49	45	Dir: S Wind Speed: 0.1 m/s Rain: Nil	Highway traffic 44-53 Insects <40	
	Jan	dra Quarry	LAeq(15m	in) Contribut	ion	Quarry Inaudible	
	05:34				Dir: W	Wind in trees 31-36	
28/6/17	(Morning shoulder)	56	46	42	Wind Speed: 0.1 m/s Rain: Nil	Highway traffic 31-41	
	Jandra Quarry LAeq(15min) Contribution						



4.2 Assessment Results - Location M2

The monitored noise level contributions and observed meteorological conditions for each assessment period at location M2 for Tuesday 27 June 2017 and Wednesday 28 June 2017 are presented in **Table 3**.

Table 3 Operator-Attended Noise Survey Results – Location M2							
Date	Time (hrs)	Descript	or (dBA re	20 µPa)	Meteorology	Description and SPL,	
Dale	Time (fills)	LAmax	LAeq	LA90	Meteorology	dBA	
					Dir: W	Highway traffic 35-42	
28/6/17	08:50	71	44	39	Wind Speed: 0.1 m/s	Birds 33-44	
20/0/17	(Day)	7.1	44	39	Rain: Nil	Dog 21-34	
					Rain. Nii	Rooster 32-39	
	Jandra Quarry LAeq(15min) Contribution						
	19:31				Dir: S	Highway traffic 31-39	
27/6/17		47	36	31	Wind Speed: 0.1 m/s	Insects <30	
	(Evening)				Rain: Nil	Insects < 30	
	Jar	dra Quarry	LAeq(15m	in) Contribut	ion	Quarry Inaudible	
	05:02				Dir: S	Livestock <34	
28/6/17	(Morning	57	35	31	Wind Speed: 0.1 m/s	Highway traffic 28-33	
	shoulder)				Rain: Nil	Insects <30	
	Jar	dra Quarry	LAeq(15m	in) Contribut	ion	Quarry Inaudible	



4.3 Assessment Results - Location M3

The monitored noise level contributions and observed meteorological conditions for each assessment period at location M3 for Tuesday 27 June 2017 and Wednesday 28 June 2017 are presented in **Table 4**.

Table 4 Operator-Attended Noise Survey Results – Location M3							
Date	Time (hrs)	Descript	or (dBA re	20 µPa)	Meteorology	Description and SPL, dBA	
Buto		LAmax	LAeq	LA90	motoorology		
	09:49				Dir: W	Highway traffic 52-71	
28/6/17		75	62	52	Wind Speed: 0.1 m/s	0 ,	
	(Day)				Rain: Nil	Birds 39-61	
	Jand	ra Quarry L	Aeq(15min)	Contributio	n	Quarry Inaudible	
	18:30 (Evening)		8 61	49	Dir: S	Lichwov troffic 17 CE	
27/6/17		78			Wind Speed: 0.2 m/s	Highway traffic 47-65	
					Rain: Nil	Insects <30	
	Jand	ra Quarry L	Aeq(15min)	Contributio	n	Quarry Inaudible	
	06:11				Dir: W		
28/6/17	(Morning	73	60	47	Wind Speed: 0.1 m/s	Highway traffic 37-68	
	shoulder)				Rain: Nil	Wind in trees 36-38	
	Jand	Quarry Inaudible					





5 Noise Compliance Assessment

The compliance assessment for each residential receiver R2, R4, R5, R6 and R7 are presented in **Table 5** to **Table 7** for day, evening and night assessment periods.

Table 5 Da	Table 5 Daytime Noise Compliance Assessment								
Dessiver	Quarry Noise Quarrying Noise			Quarrying & Asphalt					
Receiver	Contribution	Criteria	Compliant	Production Criteria	Compliant				
No. —	LAeq(15min) LAeq(15min)		_	LAeq(15min)	—				
R2	Nil	36	\checkmark	40	\checkmark				
R4	Nil	36	\checkmark	40	\checkmark				
R5	Nil	40	\checkmark	41	\checkmark				
R6	Nil	36	\checkmark	40	\checkmark				
R7	Nil	35	\checkmark	36	\checkmark				

Table 6 Evening Noise Compliance Assessment								
Dessiver	Quarry Noise Quarrying Noise			Quarrying & Asphalt				
Receiver No. —	Contribution	Criteria	Compliant	Production Criteria	Compliant			
NU. —	LAeq(15min)	(15min) LAeq(15min)		LAeq(15min)	—			
R2	Nil	36	\checkmark	40	\checkmark			
R4	Nil	36	\checkmark	40	\checkmark			
R5	Nil	40	\checkmark	41	\checkmark			
R6	Nil	36	\checkmark	40	\checkmark			
R7	Nil	35	\checkmark	36	\checkmark			

Table 7 N	Table 7 Night-time Noise Compliance Assessment									
Receiver	Quarry Noise	Quarrying & Asphalt		Quarry Noise	Quarrying & Asphalt					
	Contribution	Production Criteria Compliant		Contribution	Production Criteria	Compliant				
No	LAeq(15min)	LAeq(15min)		LA1(1min)	LA1(1min)	-				
R2	Nil	35	\checkmark	Nil	48	\checkmark				
R4	Nil	39	\checkmark	Nil	51	\checkmark				
R5	Nil	39	\checkmark	Nil	51	\checkmark				
R6	Nil	35	\checkmark	Nil	48	\checkmark				
R7	Nil	35	\checkmark	Nil	48	\checkmark				





6 Discussion

6.1 Discussion of Results - Location M1

It is noted that this location is a reference location only and criteria are not applicable under the EPL for this receiver. Monitoring on 27 June 2017 and 28 June 2017 identified that quarry noise was audible on one of three occasions during the June 2017 monitoring assessment. Quarry noise emissions were audible during the day period on 28 June 2017. Quarry emissions ranged from 31dBA to 36dBA, it is noted that the quarry was not operational during the evening period although background measurements were undertaken for completeness. Extraneous sources audible during the three attended surveys included birds, wind in trees, insects, aircraft and highway traffic.

6.2 Discussion of Results - Location M2

Monitoring results at M2 during the June 2017 quarter were dominated by highway traffic that was mostly constant during all three attended measurements. Quarry emissions were inaudible on all three occasions, therefore satisfying the relevant daytime noise limits. The quarry was not operational during the evening period, although ambient measurements were undertaken to satisfy the EPL. Extraneous sources include birds, highway traffic, dog, rooster, insects and livestock.

6.3 Discussion of Results - Location M3

Quarry noise was inaudible on all three occasions during the June 2017 survey period satisfying the morning, daytime and evening criteria. The quarry was not operational during the evening period although monitoring was completed as per the requirements of the EPL. Non-quarry noise sources included birds, highway traffic, insects, and wind in trees.





7 Conclusion

Muller Acoustic Consulting Pty Ltd (MAC) has completed a Noise Monitoring Assessment for VGT Pty Ltd on behalf of Holcim Pty Ltd at the Jandra Quarry, Possum Brush, NSW. The assessment was completed to assess the quarry's compliance with the relevant criteria outlined in their EPL (EPL#2796) for several residential receivers surrounding the quarry.

Attended noise monitoring was undertaken on Tuesday 27 June 2017 and Wednesday 28 June 2017 at representative monitoring locations with quarry noise contributions compared against the relevant criteria. The assessment has identified that noise emissions generated by Jandra Quarry comply with relevant statutory noise criteria specified in the Conditions of Consent at all assessed locations.





Appendix A - Glossary of Terms



 Table A1 provides a number of technical terms have been used in this report.

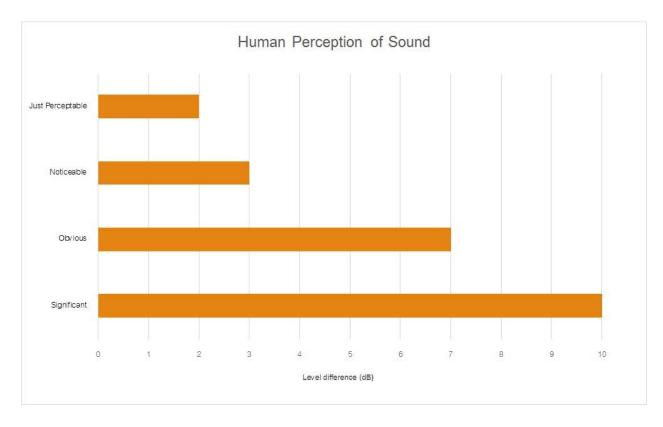
Term	Description
1/3 Octave	Single octave bands divided into three parts
Octave	A division of the frequency range into bands, the upper frequency limit of each band being twice
	the lower frequency limit.
ABL	Assessment Background Level (ABL) is defined in the INP as a single figure background level for
	each assessment period (day, evening and night). It is the tenth percentile of the measured LA90
	statistical noise levels.
Adverse Weather	Weather effects that enhance noise (that is, wind and temperature inversions) that occur at a site
	for a significant period of time (that is, wind occurring more than 30% of the time in any
	assessment period in any season and/or temperature inversions occurring more than 30% of the
	nights in winter).
Ambient Noise	The noise associated with a given environment. Typically a composite of sounds from many
	sources located both near and far where no particular sound is dominant.
A Weighting	A standard weighting of the audible frequencies designed to reflect the response of the human
	ear to noise.
dBA	Noise is measured in units called decibels (dB). There are several scales for describing noise, the
	most common being the 'A-weighted' scale. This attempts to closely approximate the frequency
	response of the human ear.
dB(Z), dB(L)	Decibels Linear or decibels Z-weighted.
Hertz (Hz)	The measure of frequency of sound wave oscillations per second - 1 oscillation per second
	equals 1 hertz.
LA10	A noise level which is exceeded 10 % of the time. It is approximately equivalent to the average of
	maximum noise levels.
LA90	Commonly referred to as the background noise, this is the level exceeded 90 % of the time.
LAeq	The summation of noise over a selected period of time. It is the energy average noise from a
	source, and is the equivalent continuous sound pressure level over a given period.
LAmax	The maximum root mean squared (rms) sound pressure level received at the microphone during a
	measuring interval.
RBL	The Rating Background Level (RBL) is an overall single figure background level representing
	each assessment period over the whole monitoring period. The RBL is used to determine the
	intrusiveness criteria for noise assessment purposes and is the median of the ABL's.
Sound power level (LW)	This is a measure of the total power radiated by a source. The sound power of a source is a
	fundamental location of the source and is independent of the surrounding environment. Or a
	measure of the energy emitted from a source as sound and is given by :
	= 10.log10 (W/Wo)
	Where : W is the sound power in watts and Wo is the sound reference power at 10-12 watts.



Table A2 Common Noise Sources and Their Typical Sound Pressure Levels (SPL), dBA					
Source	Typical Sound Level				
Threshold of pain	140				
Jet engine	130				
Hydraulic hammer	120				
Chainsaw	110				
Industrial workshop	100				
Lawn-mower (operator position)	90				
Heavy traffic (footpath)	80				
Elevated speech	70				
Typical conversation	60				
Ambient suburban environment	40				
Ambient rural environment	30				
Bedroom (night with windows closed)	20				
Threshold of hearing	0				

 Table A2 provides a list of common noise sources and their typical sound level.







Muller Acoustic Consulting Pty Ltd PO Box 262, Newcastle NSW 2300 ABN: 36 602 225 132 P: +61 2 4920 1833 www.mulleracoustic.com



Quarterly Noise Monitoring Assessment

Jandra Quarry, September 2017



Prepared for : VGT Pty Ltd (on behalf of Holcim Pty Ltd) October 2017

Document Information

Quarterly Noise Monitoring Assessment

Jandra Quarry, Possum Brush, NSW

September 2017

Prepared for: VGT Pty Limited (on behalf of Holcim Pty Ltd)

Prepared by: Muller Acoustic Consulting Pty Ltd PO Box 262, Newcastle NSW 2300 ABN: 36 602 225 132 P: +61 2 4920 1833 www.mulleracoustic.com

Document ID	Status	Date	Prepared By	Signed
MAC160381RP4	Final	16 October 2017	Oliver Muller	al.

DISCLAIMER

All documents produced by Muller Acoustic Consulting Pty Ltd (MAC) are prepared for a particular client's requirements and are based on a specific scope, circumstances and limitations derived between MAC and the client. Information and/or report(s) prepared by MAC may not be suitable for uses other than the original intended objective. No parties other than the client should use or reproduce any information and/or report(s) without obtaining permission from MAC. Any information and/or documents prepared by MAC is not to be reproduced, presented or reviewed except in full.



CONTENTS

1		INTRODUCTION	5				
2		NOISE CRITERIA	7				
3	3 METHODOLOGY						
	3.1	LOCALITY	9				
	3.2	NOISE MONITORING LOCATIONS	9				
	3.3	ASSESSMENT METHODOLOGY	9				
4		RESULTS	11				
	4.1	ASSESSMENT RESULTS - LOCATION M1	11				
	4.2	ASSESSMENT RESULTS - LOCATION M2	12				
	4.3	ASSESSMENT RESULTS - LOCATION M3	13				
5		NOISE COMPLIANCE ASSESSMENT	15				
6		DISCUSSION	17				
	6.1	DISCUSSION OF RESULTS - LOCATION M1	17				
	6.2	DISCUSSION OF RESULTS - LOCATION M2	17				
	6.3	DISCUSSION OF RESULTS - LOCATION M3	17				
7		CONCLUSION	19				

APPENDIX A - GLOSSARY OF TERMS





1 Introduction

Muller Acoustic Consulting Pty Ltd (MAC) has been commissioned by VGT Pty Limited (VGT) on behalf of Holcim Pty Ltd (Holcim) to complete a Noise Monitoring Assessment (NMA) for the September 2017 quarter for Jandra Quarry ('the quarry'), Possum Brush, NSW.

The monitoring has been conducted in accordance with the Jandra Noise Management Plan and in general accordance with Conditions L4.2 to L4.8 of the EPL #2796 (EPL); at three representative monitoring locations. This assessment has been undertaken during Quarter 3, 2017 and forms part of the annual noise monitoring program to address conditions of the EPL.

The assessment has been conducted in accordance with the following documents:

- NSW Environment Protection Authority (EPA), Industrial Noise Policy (INP), 2000;
- Environment Protection Licence EPL #2796; and
- Standards Australia AS 1055.1:1997 Acoustics Description and measurement of environmental noise - General Procedures.

A glossary of terms, definitions and abbreviations used in this report is provided in Appendix A.





2 Noise Criteria

Schedule 3, Section 1 of the Jandra Quarry Conditions of Consent, first approved on 30 March 2000 and modified on 13 March 2015, outlines the applicable noise criteria for residential receivers R1 - R7 surrounding the quarry site. Schedule 3 presents noise criteria which are applicable for two different operational activities undertaken onsite.

The first set of criteria (presented in Table 2 of the consent) are applicable when the site undertakes quarrying operations during the hours of 6am to 10pm.

The second set of criteria (presented in Table 3 of the consent) are applicable to 24 hour operations when quarrying operations and asphalt production occur simultaneously.

Furthermore, Section 5 of the Jandra Noise and Blasting Management Plan (NBMP) outlines that noise criteria do not apply at R1, R3, R8 - R10. Section 5 of the NBMP states:

- 'Holcim has executed a negotiated agreement with the property owner of R1 which excludes this receptor from the approved noise criteria';
- 'R3 is not included in the approved noise criteria as this receiver represented road noise and the EA concluded that road noise impacts as a consequence of the development were below guideline thresholds and didn't warrant further assessment'; and
- Receivers R8, R9 & R10 are Holcim owned residences and the approved criteria only apply to privately owned land'.



 Table 1 presents the criteria for each of the receivers R1 – R10 as outlined in the Conditions of Consent

 for both quarry operation and combined quarry and asphalt production operations.

Table 1 Noise Criteria							
	Quarry Operations	Quarry Operations and Asphalt Plant Production					
Location	6am – 10pm	6am – 10pm	10pm – 6am	10pm – 6am			
	LAeq(15min)	LAeq(15min)	LAeq(15min)	LA1(1min)			
R1 ^{1,2}	46	48	46	51			
R2	36	40	35	48			
R3 ^{1, 2}	N/A	N/A	N/A	N/A			
R4	36	40	39	51			
R5	40	41	39	51			
R6	36	40	35	48			
R7	35	36	35	48			
<i>R8</i> ^{1, 2}	N/A	N/A	N/A	N/A			
$R9^{1, 2}$	N/A	N/A	N/A	N/A			
R10 ^{1, 2}	N/A	N/A	N/A	N/A			

Note 1: Noise criteria are not applicable to these receivers as per Section 5 of the NBMP.

Note 2: Either quarry owned or excluded from the assessment as per Section 5 of the NBMP.



3 Methodology

3.1 Locality

The quarry is located in Possum Brush, NSW approximately 16km south of Taree, NSW. Receivers in the locality surrounding the quarry are primarily rural/residential. The Pacific Highway is situated to the west of the site, with highway traffic a dominant noise source at all assessed receivers. To the east, the quarry is bounded by rural properties with noise from Tuncurry Road dominating the acoustic environment. The monitoring locations with respect to the quarry and assessed receivers are presented in the locality plan shown in **Figure 1**.

3.2 Noise Monitoring Locations

Three monitoring locations have been selected as part of the NMA and in accordance with the NBMP. M1 is located adjacent to R1 to the north of the quarry and is used as a reference location for the northern catchment. It is noted that this assessment location has a negotiated agreement with Holcim, hence noise criteria are not mandatory. M2 is representative of receivers R2, R6 and R7, to the east of the quarry and M3 is situated to the west of the quarry and is representative of receivers R4 and R5.

3.3 Assessment Methodology

The attended noise surveys were conducted in general accordance with the procedures described in Australian Standard AS 1055-1997, "Acoustics - Description and Measurement of Environmental Noise" and the EPL. The measurements were carried out using Svantek Type 1, 971 noise analyser on Tuesday 19 September 2017 and Wednesday 20 September 2017. The acoustic instrumentation used carries current NATA calibration and complies with AS IEC 61672.1-2004-Electroacoustics - Sound level meters - Specifications. Calibration of all instrumentation was checked prior to and following measurements. Drift in calibration did not exceed ±0.5dBA.

Noise measurements were of 15 minutes in duration and where possible, throughout each survey the operator quantified the contribution of each significant noise source. One measurement was conducted at each of the monitoring locations during the day monitoring period. Although the site was not undertaking Asphalting, evening measurements were undertaken for completeness. An additional round of noise measurements were completed during the night/morning shoulder period.





FIGURE 1

LOCALITY PLAN REF: MAC160381 300m





Imagerv Source : nearmap

4 Results

4.1 Assessment Results - Location M1

The monitored noise level contributions and observed meteorological conditions for each assessment period at location M1 for Tuesday 19 September 2017 and Wednesday 20 September 2017 are presented in Table 2.

Date	Time (hrs)	Descriptor (dBA re 20 µPa)		20 µPa)	Matagenta	Description and SPL,
Date		LAmax	LAeq	LA90	Meteorology	dBA
	13:36 (Day)	63	43	39	Dir: SE	Birds 43-51
19/9/17					Wind Speed: 1.0 m/s	Distant traffic 39-46
					Rain: Nil	Wind in trees <43
	Jan	dra Quarry	LAeq(15mi	in) Contributi	ion	Quarry Inaudible
	18:35 (Evening)	58	43	40	Dir: SE	Insects <38 Highway traffic 38-42
19/9/17					Wind Speed: 0.1 m/s	
					Rain: Nil	
	Quarry Inaudible					
20/9/17	06:31 /17 (Morning 73				Dir: SE	Birds 48-72
		73	52	46	Wind Speed: 0.2 m/s	Highway traffic 48-53
	shoulder)	der)			Rain: Nil	
	Quarry Inaudible					



4.2 Assessment Results - Location M2

The monitored noise level contributions and observed meteorological conditions for each assessment period at location M2 for Tuesday 19 September 2017 and Wednesday 20 September 2017 are presented in **Table 3**.

able 3 Op	erator-Attend	ed Noise	Survey R	esults – Lo	ocation M2	
Date	Time (hrs)	Descript	or (dBA re	20 µPa)	Mataaralaay	Description and SPL,
Dale	nine (nis)	LAmax	LAeq	LA90	Meteorology	dBA
19/9/17	14:30 (Day)	63	46	41	Dir: SE Wind Speed: 0.8 m/s Rain: Nil	Local traffic 46-48 Aircraft 46-58 Wind in trees 39-41 Birds 38-45
	Jar	idra Quarry	LAeq(15mi	in) Contributi	on	Quarry Inaudible
19/9/17	18:00 (Evening)	64	43	34	Dir: S Wind Speed: 0.5 m/s Rain: Nil	Local traffic 38-42 Birds <39-57 Livestock 37-41 Aircraft 42-48 Dog bark 47-49
	Jar	ıdra Quarry	LAeq(15m	in) Contributi	on	Quarry Inaudible
20/9/17	06:00 (Morning shoulder)	57	44	35	Dir: S Wind Speed: 0.2 m/s Rain: Nil	Birds & roosters 34-49 Dog bark 43-54 Distant traffic 36-40 Livestock <44
	Jar	idra Quarry	LAeq(15mi	in) Contributi	on	Quarry Inaudible



4.3 Assessment Results - Location M3

The monitored noise level contributions and observed meteorological conditions for each assessment period at location M3 for Tuesday 19 September 2017 and Wednesday 20 September 2017 are presented in **Table 4**.

Table 4 Op	Table 4 Operator-Attended Noise Survey Results – Location M3					
Date	Time (hrs)	Descript	or (dBA re	20 µPa)	Meteorology	Description and SPL, dBA
Dale	Time (113)	LAmax	LAeq	LA90	weteorology	Description and of E, dBA
	13:59				Dir: SE	Highway traffic 48-52
19/9/17	(Day)	64	54	49	Wind Speed: 1.2 m/s	Wind in trees <48
	(Day)				Rain: Nil	Birds <48
	Jandi	Quarry Inaudible				
	19:00	65	5 56	48	Dir: SE	
19/9/17	(Evening)				Wind Speed: 0.1 m/s	Highway traffic 48-53
	(Evening)				Rain: Nil	
	Jandi	ra Quarry L/	Aeq(15min)	Contributio	on	Quarry Inaudible
	06:54				Dir: SE	Highway traffic 55-64
20/9/17	(Morning	68	58	49	Wind Speed: 0.1 m/s	Birds <57
	shoulder)				Rain: Nil	
	Jandi	Quarry Inaudible				





5 Noise Compliance Assessment

The compliance assessment for each residential receiver R2, R4, R5, R6 and R7 are presented in **Table 5** to **Table 7** for day, evening and morning shoulder/night assessment periods.

Table 5 Daytime Noise Compliance Assessment								
Receiver	Quarry Noise	Quarrying Noise		Quarrying & Asphalt				
	Contribution	Criteria	Compliant	Production Criteria	Compliant			
No. —	LAeq(15min)	LAeq(15min)	_	LAeq(15min)				
R2	Nil	36	\checkmark	40	\checkmark			
R4	Nil	36	\checkmark	40	\checkmark			
R5	Nil	40	\checkmark	41	\checkmark			
R6	Nil	36	\checkmark	40	\checkmark			
R7	Nil	35	\checkmark	36	\checkmark			

Table 6 Ev	ening Noise Comp	liance Assessment				
Receiver	Quarry Noise	Quarrying Noise		Quarrying & Asphalt		
No. –	Contribution	Criteria	Compliant	Production Criteria	Compliant	
NO. —	LAeq(15min)	LAeq(15min)		LAeq(15min)	—	
R2	Nil	36	\checkmark	40	\checkmark	
R4	Nil	36	\checkmark	40	\checkmark	
R5	Nil	40	\checkmark	41	\checkmark	
R6	Nil	36	\checkmark	40	\checkmark	
R7	Nil	35	\checkmark	36	\checkmark	

Table 7 Morning Shoulder/Night Noise Compliance Assessment								
Dereiter	Quarry Noise	Quarrying & Asphalt		Quarry Noise	Quarrying & Asphalt			
Receiver	Contribution	Production Criteria	Compliant	Contribution	Production Criteria	Compliant		
No	LAeq(15min)	LAeq(15min)	-	LA1(1min)	LA1(1min)	-		
R2	Nil	35	\checkmark	Nil	48	\checkmark		
R4	Nil	39	\checkmark	Nil	51	\checkmark		
R5	Nil	39	\checkmark	Nil	51	\checkmark		
R6	Nil	35	\checkmark	Nil	48	\checkmark		
R7	Nil	35	\checkmark	Nil	48	\checkmark		





6 Discussion

6.1 Discussion of Results - Location M1

It is noted that M1 is a reference location only, and criteria is not applicable under the EPL for this receiver. Monitoring on 19 September 2017 and 20 September 2017 identified that quarry noise was inaudible on all three occasions during the September 2017 monitoring assessment. It is noted that the quarry was not operational during the evening period although background measurements were undertaken for completeness. Extraneous sources audible during the three attended surveys included birds, wind in trees, insects and highway traffic.

6.2 Discussion of Results - Location M2

Monitoring results at M2 during the September 2017 quarter were dominated by highway traffic that was mostly constant during all three attended measurements. Quarry emissions were inaudible on all three occasions, therefore satisfying the relevant daytime noise limits. The quarry was not operational during the evening period, although ambient measurements were undertaken to satisfy the EPL. Extraneous sources include birds, highway traffic, dog bark, rooster, aircraft, insects and livestock.

6.3 Discussion of Results - Location M3

Quarry noise was inaudible on all three occasions during the September 2017 survey period satisfying the morning, daytime and evening criteria. The quarry was not operational during the evening period although monitoring was completed as per the requirements of the EPL. Non-quarry noise sources included birds, highway traffic and wind in trees.





7 Conclusion

Muller Acoustic Consulting Pty Ltd (MAC) has completed a Noise Monitoring Assessment for VGT Pty Ltd on behalf of Holcim Pty Ltd at the Jandra Quarry, Possum Brush, NSW. The assessment was completed to assess the quarry's compliance with the relevant criteria outlined in their EPL (EPL#2796) for several residential receivers surrounding the quarry.

Attended noise monitoring was undertaken on Tuesday 19 September 2017 and Wednesday 20 September 2017 at representative monitoring locations with quarry noise contributions compared against the relevant criteria. The assessment has identified that noise emissions generated by Jandra Quarry comply with relevant statutory noise criteria specified in the Conditions of Consent at all assessed locations.





Appendix A - Glossary of Terms



 Table A1 provides a number of technical terms have been used in this report.


Term	Description						
1/3 Octave	Single octave bands divided into three parts						
Octave	A division of the frequency range into bands, the upper frequency limit of each band being twice						
	the lower frequency limit.						
ABL	Assessment Background Level (ABL) is defined in the INP as a single figure background level for						
	each assessment period (day, evening and night). It is the tenth percentile of the measured LA90						
	statistical noise levels.						
Adverse Weather	Weather effects that enhance noise (that is, wind and temperature inversions) that occur at a site						
	for a significant period of time (that is, wind occurring more than 30% of the time in any						
	assessment period in any season and/or temperature inversions occurring more than 30% of the						
	nights in winter).						
Ambient Noise	The noise associated with a given environment. Typically a composite of sounds from many						
	sources located both near and far where no particular sound is dominant.						
A Weighting	A standard weighting of the audible frequencies designed to reflect the response of the human						
	ear to noise.						
dBA	Noise is measured in units called decibels (dB). There are several scales for describing noise, the						
	most common being the 'A-weighted' scale. This attempts to closely approximate the frequency						
	response of the human ear.						
dB(Z), dB(L)	Decibels Linear or decibels Z-weighted.						
Hertz (Hz)	The measure of frequency of sound wave oscillations per second - 1 oscillation per second						
	equals 1 hertz.						
LA10	A noise level which is exceeded 10 % of the time. It is approximately equivalent to the average of						
	maximum noise levels.						
LA90	Commonly referred to as the background noise, this is the level exceeded 90 % of the time.						
LAeq	The summation of noise over a selected period of time. It is the energy average noise from a						
	source, and is the equivalent continuous sound pressure level over a given period.						
LAmax	The maximum root mean squared (rms) sound pressure level received at the microphone during a						
	measuring interval.						
RBL	The Rating Background Level (RBL) is an overall single figure background level representing						
	each assessment period over the whole monitoring period. The RBL is used to determine the						
	intrusiveness criteria for noise assessment purposes and is the median of the ABL's.						
Sound power level (LW)	This is a measure of the total power radiated by a source. The sound power of a source is a						
	fundamental location of the source and is independent of the surrounding environment. Or a						
	measure of the energy emitted from a source as sound and is given by :						
	= 10.log10 (W/Wo)						
	Where : W is the sound power in watts and Wo is the sound reference power at 10-12 watts.						



Table A2 Common Noise Sources and Their Typical Sound Pressure Levels (SPL), dBA					
Source	Typical Sound Level				
Threshold of pain	140				
Jet engine	130				
Hydraulic hammer	120				
Chainsaw	110				
Industrial workshop	100				
Lawn-mower (operator position)	90				
Heavy traffic (footpath)	80				
Elevated speech	70				
Typical conversation	60				
Ambient suburban environment	40				
Ambient rural environment	30				
Bedroom (night with windows closed)	20				
Threshold of hearing	0				

 Table A2 provides a list of common noise sources and their typical sound level.







Muller Acoustic Consulting Pty Ltd PO Box 262, Newcastle NSW 2300 ABN: 36 602 225 132 P: +61 2 4920 1833 www.mulleracoustic.com



Quarterly Noise Monitoring Assessment

Jandra Quarry, December 2017



Prepared for : VGT Pty Ltd (on behalf of Holcim Pty Ltd) December 2017

Document Information

Quarterly Noise Monitoring Assessment

Jandra Quarry, Possum Brush, NSW

December 2017

Prepared for: VGT Pty Limited (on behalf of Holcim Pty Ltd)

Prepared by: Muller Acoustic Consulting Pty Ltd PO Box 262, Newcastle NSW 2300 ABN: 36 602 225 132 P: +61 2 4920 1833 www.mulleracoustic.com

Document ID	Status	Date	Prepared By	Signed
MAC160381RP5	Final	22 December 2017	Oliver Muller	al.

DISCLAIMER

All documents produced by Muller Acoustic Consulting Pty Ltd (MAC) are prepared for a particular client's requirements and are based on a specific scope, circumstances and limitations derived between MAC and the client. Information and/or report(s) prepared by MAC may not be suitable for uses other than the original intended objective. No parties other than the client should use or reproduce any information and/or report(s) without obtaining permission from MAC. Any information and/or documents prepared by MAC is not to be reproduced, presented or reviewed except in full.



CONTENTS

1		INTRODUCTION	5
2		NOISE CRITERIA	7
3		METHODOLOGY	9
	3.1	LOCALITY	9
	3.2	NOISE MONITORING LOCATIONS	9
	3.3	ASSESSMENT METHODOLOGY	9
4		RESULTS	. 11
	4.1	ASSESSMENT RESULTS - LOCATION M1	. 11
	4.2	ASSESSMENT RESULTS - LOCATION M2	. 12
	4.3	ASSESSMENT RESULTS - LOCATION M3	. 13
5		NOISE COMPLIANCE ASSESSMENT	. 15
6		DISCUSSION	. 17
	6.1	DISCUSSION OF RESULTS - LOCATION M1	. 17
	6.2	DISCUSSION OF RESULTS - LOCATION M2	. 17
	6.3	DISCUSSION OF RESULTS - LOCATION M3	. 17
7		CONCLUSION	. 19

APPENDIX A - GLOSSARY OF TERMS





1 Introduction

Muller Acoustic Consulting Pty Ltd (MAC) has been commissioned by VGT Pty Limited (VGT) on behalf of Holcim Pty Ltd (Holcim) to complete a Noise Monitoring Assessment (NMA) for the December 2017 quarter for Jandra Quarry ('the quarry'), Possum Brush, NSW.

The monitoring has been conducted in accordance with the Jandra Noise Management Plan and in general accordance with Conditions L4.2 to L4.8 of the EPL #2796 (EPL); at three representative monitoring locations. This assessment has been undertaken during Quarter 4, December 2017 and forms part of the annual noise monitoring program to address conditions of the EPL.

The assessment has been conducted in accordance with the following documents:

- NSW Environment Protection Authority (EPA), Noise Policy for Industry (NPI), 2017;
- Environment Protection Licence EPL #2796; and
- Standards Australia AS 1055.1:1997 Acoustics Description and measurement of environmental noise - General Procedures.

A glossary of terms, definitions and abbreviations used in this report is provided in Appendix A.





2 Noise Criteria

Schedule 3, Section 1 of the Jandra Quarry Conditions of Consent, first approved on 30 March 2000 and modified on 13 March 2015, outlines the applicable noise criteria for residential receivers surrounding the quarry site. Schedule 3 presents noise criteria which are applicable for two different operational activities undertaken onsite.

The first set of criteria (presented in Table 2 of the consent) are applicable when the site undertakes quarrying operations during the hours of 6am to 10pm.

The second set of criteria (presented in Table 3 of the consent) are applicable to 24 hour operations when quarrying operations and asphalt production occur simultaneously.

Furthermore, Section 5 of the Jandra Noise and Blasting Management Plan (NBMP) outlines that noise criteria do not apply at R1, R3, R8 - R10. Section 5 of the NBMP states:

- 'Holcim has executed a negotiated agreement with the property owner of R1 which excludes this receptor from the approved noise criteria';
- 'R3 is not included in the approved noise criteria as this receiver represented road noise and the EA concluded that road noise impacts as a consequence of the development were below guideline thresholds and didn't warrant further assessment'; and
- Receivers R8, R9 & R10 are Holcim owned residences and the approved criteria only apply to privately owned land'.



 Table 1 presents the criteria for each of the receivers R1 – R10 as outlined in the Conditions of Consent

 for both quarry operation and combined quarry and asphalt production operations.

Table 1 Noise Criteria							
	Quarry Operations	Quarry Operations and Asphalt Plant Production					
Location	6am – 10pm	6am – 10pm	10pm – 6am	10pm – 6am			
	dBA, LAeq(15min)	dBA, LAeq(15min)	dBA, LAeq(15min)	LA1(1min)			
R1 ^{1,2}	46	48	46	51			
R2	36	40	35	48			
R3 ^{1, 2}	N/A	N/A	N/A	N/A			
R4	36	40	39	51			
R5	40	41	39	51			
R6	36	40	35	48			
R7	35	36	35	48			
<i>R8</i> ^{1, 2}	N/A	N/A	N/A	N/A			
$R9^{1, 2}$	N/A	N/A	N/A	N/A			
<i>R10^{1, 2}</i>	N/A	N/A	N/A	N/A			

Note 1: Noise criteria are not applicable to these receivers as per Section 5 of the NBMP.

Note 2: Either quarry owned or excluded from the assessment as per Section 5 of the NBMP.



3 Methodology

3.1 Locality

The quarry is located in Possum Brush, NSW approximately 16km south of Taree, NSW. Receivers in the locality surrounding the quarry are primarily rural/residential. The Pacific Highway is situated to the west of the site, with highway traffic a dominant noise source at all assessed receivers. To the east, the quarry is bounded by rural properties with noise from Tuncurry Road dominating the acoustic environment. The monitoring locations with respect to the quarry and assessed receivers are presented in the locality plan shown in **Figure 1**.

3.2 Noise Monitoring Locations

Three monitoring locations have been selected as part of the NMA and in accordance with the NBMP. M1 is located adjacent to R1 to the north of the quarry and is used as a reference location for the northern catchment. It is noted that this assessment location has a negotiated agreement with Holcim, hence noise criteria are not mandatory. M2 is representative of receivers R2, R6 and R7, to the east of the quarry and M3 is situated to the west of the quarry and is representative of receivers R4 and R5.

3.3 Assessment Methodology

The attended noise surveys were conducted in general accordance with the procedures described in Australian Standard AS 1055-1997, "Acoustics - Description and Measurement of Environmental Noise" and the EPL. The measurements were carried out using Svantek Type 1, 971 noise analyser on Tuesday 12 December 2017 and Wednesday 13 December 2017. The acoustic instrumentation used carries current NATA calibration and complies with AS IEC 61672.1-2004-Electroacoustics - Sound level meters - Specifications. Calibration of all instrumentation was checked prior to and following measurements. Drift in calibration did not exceed ±0.5dBA.

Noise measurements were of 15 minutes in duration and where possible, throughout each survey the operator quantified the contribution of each significant noise source. One measurement was conducted at each of the monitoring locations during the day monitoring period. Although the site was not undertaking asphalting, evening measurements were undertaken for completeness. An additional round of noise measurements was completed during the night/morning shoulder period (ie 6am to 7am).





FIGURE 1

LOCALITY PLAN REF: MAC160381 300m





Imagerv Source : nearmap

4 Results

4.1 Assessment Results - Location M1

The monitored noise level contributions and observed meteorological conditions for each assessment period at location M1 for Tuesday 12 December 2017 and Wednesday 13 December 2017 are presented in **Table 2**.

Table 2 Ope	erator-Attend	ed Noise	Survey R	esults – Lo	ocation M1			
	Time (bre)	Descript	or (dBA re	20 µPa)	Mataaralaay	Description and SPL,		
Date	Time (hrs)	LAmax	LAeq	LA90	Meteorology	dBA		
					Dir: NE	Insects 61-63		
12/12/17	15:25	73	65	61	Wind Speed: 0.5m/s	Birds 61-69		
12/12/11	(Day)	13	05	01	Rain: Nil	Highway traffic 63-66		
					raill. Nil	Aircrafts 64-66		
	Jan	idra Quarry	LAeq(15m	in) Contributi	on	Quarry Inaudible		
	18:00 (Evening)						Dir: NE	Insects <44
12/12/17		60	47	43	Wind Speed: 1m/s Rain: Nil	Highway traffic 44-50		
12/12/11						Birds 46-51		
						Wind in trees <44		
	Jan	idra Quarry	LAeq(15m	in) Contributi	on	Quarry Inaudible		
	06:08				Dir: N	Highway traffic 41-54		
13/12/17	(Morning	69	52	44	Wind Speed: 0.1m/s	Birds 46-53		
	shoulder)				Rain: Nil	Dirus 40-33		
	Quarry Inaudible							



4.2 Assessment Results - Location M2

The monitored noise level contributions and observed meteorological conditions for each assessment period at location M2 for Tuesday 12 December 2017 and Wednesday 13 December 2017 are presented in **Table 3**.

able 3 Ope	erator-Attend	ed Noise	Survey R	esults – Lo	ocation M2	
Date	Time (hrs)	Descriptor (dBA re 20 µPa)			Meteorology	Description and SPL,
Dale	Time (Tits)	LAmax	LAeq	LA90	Meteorology	dBA
12/12/17	16:14 (Day)	67	51	45	Dir: N Wind Speed: 1m/s Rain: Nil	Insects 50-51 Wind in trees 50-51 Birds 49-53 Distant traffic 48-49
	Jar	ıdra Quarry	LAeq(15mi	n) Contributi	on	Quarry Inaudible
12/12/17	18:48 (Evening)	75	51	41	Dir: NE Wind Speed: 0.1m/s Rain: Nil	Insects <38 Roosters 38-45 Distant traffic 42-48 Wind in trees <38 Birds 42-65
	Jar	ıdra Quarry	LAeq(15m	n) Contributi	on	Quarry Inaudible
13/12/17	06:55 (Morning shoulder)	73	56	42	Dir: N Wind Speed: 0.1m/s Rain: Nil	Insects <41 Distant traffic 42-47 Birds 41-43 Rooster 44-49
	Jar	idra Quarry	LAeq(15mi	n) Contributi	on	Quarry Inaudible



4.3 Assessment Results - Location M3

The monitored noise level contributions and observed meteorological conditions for each assessment period at location M3 for Tuesday 12 December 2017 and Wednesday 13 December 2017 are presented in **Table 4**.

Table 4 Operator-Attended Noise Survey Results – Location M3							
Date	Time (hrs)	Descriptor (dBA re 20 µPa)		Meteorology	Description and SPL, dBA		
Date	Time (ms)	LAmax	LAeq	LA90	Meleorology		
	15:47				Dir: NE	Highway traffic 82-86	
12/12/17		86	79	75	Wind Speed: 1m/s	Insects 80-82	
	(Day)				Rain: Nil	Birds 78-79	
	Jandra Quarry LAeq(15min) Contribution					Quarry Inaudible	
	18:21 (Evening)	85	76	69	Dir: NE	Insects 69-80	
12/12/17					Wind Speed: 0.5m/s Rain: Nil	Highway traffic 71-81	
						Thighway traile 7 1-01	
	Jandi	a Quarry L	Aeq(15min)	Contributio	n	Quarry Inaudible	
	06:28				Dir: N	Highway traffic 64-70	
13/12/17	(Morning 73 69 66	66	Wind Speed: 0.1m/s	Insects <64			
	shoulder)				Rain: Nil	Birds <66	
	Jandra Quarry LAeq(15min) Contribution				Quarry Inaudible		





5 Noise Compliance Assessment

The compliance assessment for each residential receiver R2, R4, R5, R6 and R7 are presented in **Table 5** to **Table 7** for day, evening and morning shoulder/night assessment periods.

Table 5 D	Table 5 Daytime Noise Compliance Assessment							
Dessiver	Quarry Noise Quarrying Noise			Quarrying & Asphalt				
Receiver	Contribution	Criteria	Compliant	Production Criteria	Compliant			
No	dBA, LAeq(15min)	dBA, LAeq(15min)		dBA, LAeq(15min)				
R2	Nil	36	\checkmark	40	\checkmark			
R4	Nil	36	\checkmark	40	\checkmark			
R5	Nil	40	\checkmark	41	\checkmark			
R6	Nil	36	\checkmark	40	\checkmark			
R7	Nil	35	\checkmark	36	\checkmark			

Table 6 Evening Noise Compliance Assessment							
Receiver	Quarry Noise	Quarrying Noise		Quarrying & Asphalt			
	Contribution Criteria		Compliant	Production Criteria Co	Compliant		
No. –	dBA, LAeq(15min)	dBA, LAeq(15min)		dBA, LAeq(15min)			
R2	Nil	36	\checkmark	40	\checkmark		
R4	Nil	36	\checkmark	40	\checkmark		
R5	Nil	40	\checkmark	41	\checkmark		
R6	Nil	36	\checkmark	40	\checkmark		
R7	Nil	35	\checkmark	36	\checkmark		

Table 7 N	Table 7 Morning Shoulder/Night Noise Compliance Assessment						
Receiver No	Quarry Noise	Quarrying & Asphalt		Quarry Noise	Quarrying & Asphalt		
	Contribution	Production Criteria	Compliant	Contribution	Production Criteria	Compliant	
	dBA, LAeq(15min)	dBA, LAeq(15min)	• -	dBA, LA1(1min)	dBA, LA1(1min)		
R2	Nil	35	\checkmark	Nil	48	\checkmark	
R4	Nil	39	\checkmark	Nil	51	\checkmark	
R5	Nil	39	\checkmark	Nil	51	\checkmark	
R6	Nil	35	\checkmark	Nil	48	\checkmark	
R7	Nil	35	\checkmark	Nil	48	\checkmark	





6 Discussion

6.1 Discussion of Results - Location M1

It is noted that M1 is a reference location only, and criteria is not applicable under the EPL for this receiver. Monitoring on 12 December 2017 and 13 December 2017 identified that quarry noise was inaudible on all three occasions during the December 2017 monitoring assessment demonstrating compliance with the EPL at R1 and receivers situated to the north of this location. It is noted that the quarry was not operational during the evening period although background measurements were undertaken for completeness. Extraneous sources audible during the three attended surveys included insects, birds, highway traffic, aircrafts and wind in trees.

6.2 Discussion of Results - Location M2

Monitoring results at M2 during the December 2017 quarter were inaudible during all three attended measurements, therefore satisfying the relevant daytime noise limits. The quarry was not operational during the evening period, although ambient measurements were undertaken to satisfy the EPL. Extraneous sources include insects, wind in trees, birds and distant traffic.

6.3 Discussion of Results - Location M3

Quarry noise was inaudible on all three occasions during the December 2017 survey period satisfying the morning, daytime and evening criteria. The quarry was not operational during the evening period although monitoring was completed as per the requirements of the EPL. Non-quarry noise sources included highway traffic, insects and birds.





7 Conclusion

Muller Acoustic Consulting Pty Ltd (MAC) has completed a Noise Monitoring Assessment (NMA) for VGT Pty Ltd on behalf of Holcim Pty Ltd at the Jandra Quarry, Possum Brush, NSW. The assessment was completed to assess the quarry's compliance with the relevant criteria outlined in their EPL (EPL#2796) for several residential receivers surrounding the quarry.

Attended noise monitoring was undertaken on Tuesday 12 December 2017 and Wednesday 13 December 2017 at representative monitoring locations with quarry noise contributions compared against the relevant criteria. The assessment has identified that noise emissions generated by Jandra Quarry comply with relevant statutory noise criteria specified in the Conditions of Consent at all assessed locations.





Appendix A - Glossary of Terms



 Table A1 provides a number of technical terms have been used in this report.

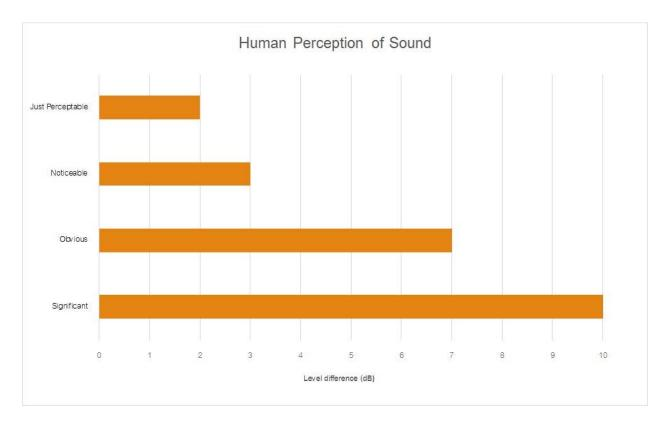
Term	Description
1/3 Octave	Single octave bands divided into three parts
Octave	A division of the frequency range into bands, the upper frequency limit of each band being twice
	the lower frequency limit.
ABL	Assessment Background Level (ABL) is defined in the INP as a single figure background level for
	each assessment period (day, evening and night). It is the tenth percentile of the measured LA90
	statistical noise levels.
Adverse Weather	Weather effects that enhance noise (that is, wind and temperature inversions) that occur at a site
	for a significant period of time (that is, wind occurring more than 30% of the time in any
	assessment period in any season and/or temperature inversions occurring more than 30% of the
	nights in winter).
Ambient Noise	The noise associated with a given environment. Typically a composite of sounds from many
	sources located both near and far where no particular sound is dominant.
A Weighting	A standard weighting of the audible frequencies designed to reflect the response of the human
	ear to noise.
dBA	Noise is measured in units called decibels (dB). There are several scales for describing noise, the
	most common being the 'A-weighted' scale. This attempts to closely approximate the frequency
	response of the human ear.
dB(Z), dB(L)	Decibels Linear or decibels Z-weighted.
Hertz (Hz)	The measure of frequency of sound wave oscillations per second - 1 oscillation per second
	equals 1 hertz.
LA10	A noise level which is exceeded 10 % of the time. It is approximately equivalent to the average of
	maximum noise levels.
LA90	Commonly referred to as the background noise, this is the level exceeded 90 % of the time.
LAeq	The summation of noise over a selected period of time. It is the energy average noise from a
	source, and is the equivalent continuous sound pressure level over a given period.
LAmax	The maximum root mean squared (rms) sound pressure level received at the microphone during a
	measuring interval.
RBL	The Rating Background Level (RBL) is an overall single figure background level representing
	each assessment period over the whole monitoring period. The RBL is used to determine the
	intrusiveness criteria for noise assessment purposes and is the median of the ABL's.
Sound power level (LW)	This is a measure of the total power radiated by a source. The sound power of a source is a
	fundamental location of the source and is independent of the surrounding environment. Or a
	measure of the energy emitted from a source as sound and is given by :
	= 10.log10 (W/Wo)
	Where : W is the sound power in watts and Wo is the sound reference power at 10-12 watts.



Table A2 Common Noise Sources and Their Typical Sound Pressure Levels (SPL), dBA			
Source	Typical Sound Level		
Threshold of pain	140		
Jet engine	130		
Hydraulic hammer	120		
Chainsaw	110		
Industrial workshop	100		
Lawn-mower (operator position)	90		
Heavy traffic (footpath)	80		
Elevated speech	70		
Typical conversation	60		
Ambient suburban environment	40		
Ambient rural environment	30		
Bedroom (night with windows closed)	20		
Threshold of hearing	0		

 Table A2 provides a list of common noise sources and their typical sound level.







Muller Acoustic Consulting Pty Ltd PO Box 262, Newcastle NSW 2300 ABN: 36 602 225 132 P: +61 2 4920 1833 www.mulleracoustic.com



APPENDIX 3 CLOSE OUT OF AUDIT RECOMMENDATIONS



Chatswood 2067 Australia

 Holcim (Australia) Pty Ltd
 ABN 87 099 732 297

 Tower B, Level 8
 Phone +61 2 9412 6600

 799 Pacific Hwy
 Fax +61 2 9412 6601
 www.holcim.com.au

Heidi Waters Senior Compliance Planner Department of Planning & Environment Level 1, Suite 14, 1 Civic Ave Singleton NSW 2333

August 9, 2016 daniel.lidbetter@holcim.com

Dear Heidi.

Holcim (Australia) Pty Ltd (Holcim) is the owner and operator of the Jandra Quarry, located on Lots 10-15 DP790056 and Lot 2 DP255621 on the Pacific Highway, Possum Brush.

A modification to the existing Development Consent was granted on March 13, 2015 and allows for an increase in the production and transport of guarry materials from 250,000 Tonnes per Annum (TpA) to 490,000 TpA (production) and 475,000 TpA (transport).

Schedule 5, Conditions 8 (a-e) & 9 of the Development Consent required the site to commission an independent consultant to undertake an Environmental Audit to ensure compliance with the requirements of the Development Consent.

Consultants GHD undertook the Independent Environmental Audit on May 20, 2016 with a copy of the Audit report submitted to the Department of Planning & Environment (DP&E) on June 30, 2016.

Close out of Audit Recommendations

In accordance with the DP&E's request please find the attached table that includes close out dates and actions for all 14 recommendations listed in the Jandra audit report.

In addition to the close out dates provided for each recommendation, Holcim has undertaken the following actions to ensure compliance with Condition 10, Schedule 5 of the Development Consent:

- 1. A copy of Holcim's incident & complaints reporting database (INX) has been uploaded to the Jandra webpage. Please note, this INX document is empty due to the site having received no complaints since operations commenced under Development Consent Mod 5.
- 2. All of the Jandra Environmental Management Plans (including the Environmental Management Strategy) have been posted onto the Jandra webpage.
- 3. A copy of the 2016 Independent Environmental Audit report (prepared by GHD) has been uploaded to the Jandra webpage.



Holcim (Australia) Pty Ltd Tower B, Level 8 799 Pacific Hwy Chatswood 2067 Australia Australia

Should you wish to contact me with regards to any of the information above, please do not hesitate to contact me on (02) 9412 6592.

Yours sincerely,

1. hitty

Daniel Lidbetter **NSW/ACT Planning & Environment Coordinator**



Holcim (Australia) Pty Ltd Tower B, Level 8 799 Pacific Hwy Chatswood 2067 Australia Australia

Attachment 1: Jandra Independent Environmental Audit Recommendations and Time-frames for action close out.

Condition No.	Requirement	Recommendation	Due Date
Condition 10, Schedule 5	 By 31 August 2015, the Applicant shall: (a) make the following information publicly available on its website: the documents listed in condition 2 of Schedule 2; current statutory approvals for the development; approved strategies, plans or programs; a summary of the monitoring results of the development, which have been reported in accordance with the various plans and programs approved under the conditions of this consent; a complaints register, which is to be updated on a quarterly basis; the annual reviews (over the last 5 years); any independent environmental audit, and the Applicant's response to the recommendations in any audit; and any other matter required by the Secretary; and 	Upload dust depositional monitoring results and the DP&E approved management plans (when approved) to the Holcim website.	August 31, 2016
Condition 10, Schedule 3	The Applicant shall ensure that all reasonable and feasible avoidance and mitigation measures are employed so that particulate matter emissions generated by the development do not cause exceedances of the criteria listed in Tables 5, 6 and 7 at any residence on privately-owned land.	Send email correspondence to members of the DP&E to confirm that the proposed location of the PM10 monitor is practicable.	August 17, 2016
Condition 25 (b), Schedule 3	The Applicant shall prepare and implement a Biodiversity and Rehabilitation Management Plan for the site to the satisfaction of the Secretary. This plan must: (b) be prepared in consultation with OEH and Council, and submitted to the Secretary for approval by 31 August 2015;	Provide Council with an updated copy of the DP&E approved BRMP.	August 17, 2016

Condition No.	Requirement	Recommendation	Due Date
Condition 1, Schedule 3	The Applicant shall ensure that the noise generated by the development does not exceed the criteria in Table 2 or Table 3 at any residence on privately owned land.	Holcim will begin monitoring as soon as each individual management plan is approved by the DP&E.	August 19, 2016
Condition 8 (b), Schedule 3	(b) operate a suitable system to enable the public to get up-to- date information on the proposed blasting schedule on site;	Holcim staff will develop a generic email that includes the surrounding neighbour's email address' and will send out advising the next time and date of the proposed blast.	August 31, 2016
Condition 9 (d), Schedule 3	(d) include a blast fume management protocol to demonstrate how emissions will be minimized including risk management strategies if blast fumes are generated;	Update the NBMP to include a reference to the Blast Fume Code of Practice (available on site via USAFE), or this be included as an appendix to the NBMP.	August 31, 2016
Condition 29, Schedule 3	The Applicant shall prepare and implement an Aboriginal Cultural Heritage Management Plan for the Project to the satisfaction of the Secretary. This plan must:	Update the ACHMP to include monitoring of all new surface disturbances on site and include an unexpected finds procedure for unidentified Aboriginal objects and submit to DP&E for approval.	August 31, 2016
Condition 13 (a), Schedule 3	The Applicant shall ensure that all reasonable and feasible avoidance and mitigation measures are employed so that particulate matter emissions generated by the development do not cause exceedances of the criteria in Tables 5, 6, and 7 at any occupied residence on quarry-owned land unless:	The site Quarry Manager will notify the tenant at the location specified in this condition on the risks associated with exceedances of particulate matter criteria.	August 31, 2016
Condition 15, Schedule 3	For the life of the development, the Applicant shall ensure that there is a suitable meteorological station operating in the vicinity of the site that complies with the requirements in the Approved Methods for Sampling of Air Pollutants in New South Wales guideline.	Advise DP&E in writing of the installation and location of the meteorological weather station following installation.	August 31, 2016

Condition No.	Requirement	Recommendation	Due Date
Condition 19, Schedule 3	The Applicant shall prepare and implement a Soil and Water Management Plan for the development to the satisfaction of the Secretary.	Update the SWMP to include details of documentation referred to in Table 8 of the SWMP, or include Attachment 4.1H as an Appendix to the SWMP.	August 31, 2016
Condition 19, Schedule 3	The Applicant shall prepare and implement a Soil and Water Management Plan for the development to the satisfaction of the Secretary.	Update the SWMP to include requirements for the investigation and reporting of exceedances of water quality performance criteria in accordance with Condition 6 of Schedule 5 of DA 213-10-99.	August 31, 2016
Condition P1.2, EPL	The following utilisation areas referred to in the table below are identified in this licence for the purposes of the monitoring and/or the setting of limits for any application of solids or liquids to the utilisation area.	Install a sign at the licensed discharge point from the Main Dam to notify that this location is the discharge point.	August 31, 2016
Condition M1.3, EPL	The following utilisation areas referred to in the table below are identified in this licence for the purposes of the monitoring and/or the setting of limits for any application of solids or liquids to the utilisation area.	Prepare a field record sheet for environmental monitoring rather than use the chain of custody and include the field sheet as an Appendix to the SWMP.	August 31, 2016
Condition 10, Schedule 3	The Applicant shall ensure that all reasonable and feasible avoidance and mitigation measures are employed so that particulate matter emissions generated by the development do not cause exceedances of the criteria listed in Tables 5, 6 and 7 at any residence on privately-owned land.	Advise DP&E in writing of the installation and location of the PM10 monitor following installation.	August 31, 2016